

EYEWITNESS TRAVEL







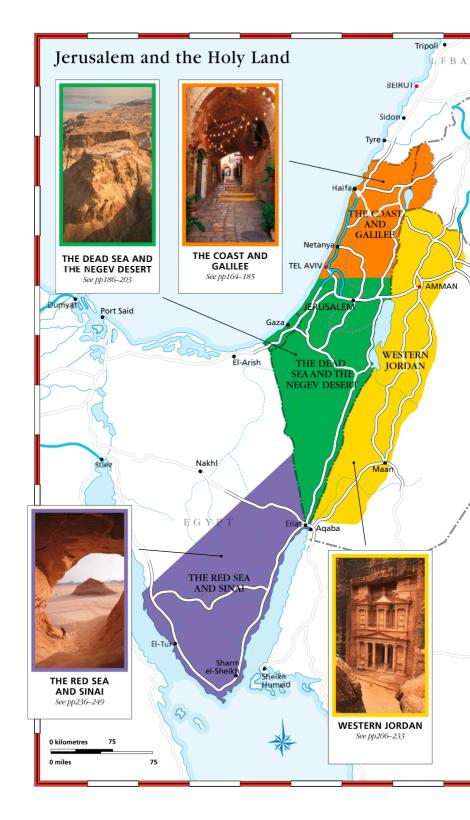
SACRED PLACES • WALKS MUSEUMS • SHOPPING

RESTAURANTS • FOOD

HOTELS - BEACHES - MOSAICS

ANCIENT SITES • DIVING • MAPS

THE GUIDES THAT SHOW YOU WHAT OTHERS ONLY TELL YOU





DAMASCUS

SYRIA




MODERN JERUSALEM See pp118–127

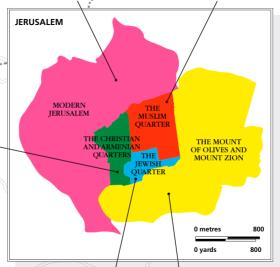


THE MUSLIM QUARTER See pp60-75

JORDAN



THE CHRISTIAN AND ARMENIAN QUARTERS See pp88–107




IRAO


SAUDI/ARABIA




FURTHER AFIELD See pp128–139



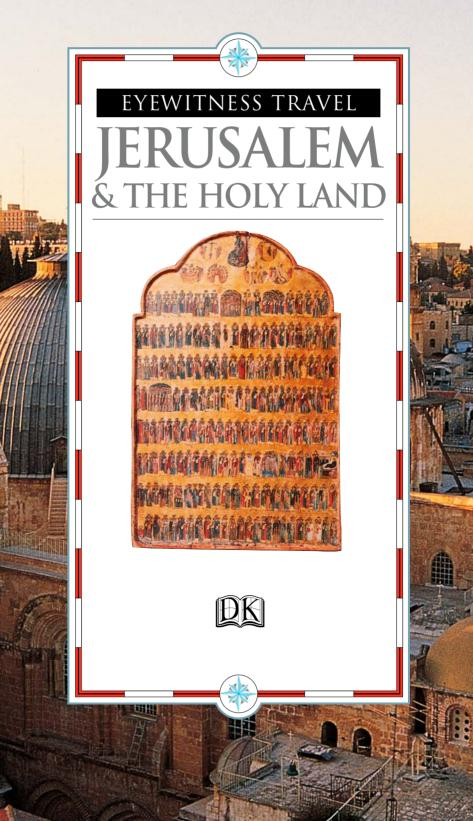
THE JEWISH QUARTER See pp 76–85



THE MOUNT OF OLIVES AND MOUNT ZION See pp108–117









LONDON, NEW YORK, MELBOURNE, MUNICH AND DELHI

www.dk.com

PROJECT EDITORS Nick Inman, Ferdie McDonald
ART EDITORS Jo Doran, Paul Jackson
COMMISSIONING EDITOR Giovanni Francesio
at Fabio Ratti Editoria S.r.l.
EDITORS Elizabeth Atherton, Cathy Day, Simon Hall,
Freddy Hamilton, Andrew Humphreys
DESIGNERS Chris Lee Jones, Anthony Limerick,
Sue Metcalfe-Megginson, Rebecca Milner, Johnny Pau
PICTURE RESEARCH Monica Allende, Katherine Mesquita
MAP CO-ORDINATOR Dave Pugh
DTP DESIGNER Maite Lantaron
RESFARCHER Karen Ben-Zoor

MAIN CONTRIBUTORS

Fabrizio Ardito Cristina Gambaro Massimo Acanfora Torrefranca

PHOTOGRAPHY

Eddie Gerald, Hanan Isachar, Richard Nowitz, Magnus Rew. Visions of the Land

II I I I STD ATODS

Isidoro Gonzáles-Adalid Cabezas (Acanto Arquitectura y Urbanismo S.L.), Stephen Conlin, Gary Cross, Chris Forsey, Andrew MacDonald, Maltings Partnership, Jill Munford, Chris Orr & Associates. Pat Thorne. John Woodcock

Reproduced by Colourscan, Singapore Printed and bound by South China Printing Co. Ltd, China

First American Edition 2000 07 08 09 10 9 8 7 6 5 4 3 2 1

Published in the United States by Dorling Kindersley Publishing, Inc., 375 Hudson Street, New York 10014

Reprinted with revisions 2002, 2007

Copyright © 2000, 2007 Dorling Kindersley Limited, London A Penguin Company

ALL RIGHTS RESERVED UNDER INTERNATIONAL AND PAN-AMERICAN COPYRIGHT CONVENTIONS. NO PART OF THIS PUBLICATION MAY BE REPRODUCED, STORED IN A RETRIEVAL SYSTEM, OR TRANSMITTED IN ANY FORM OR BY ANY MEANS, ELECTRONIC, MECHANICAL, PHOTOCOPYING, RECORDING OR OTHERWISE WITHOUT THE PRIOR WRITTEN PERMISSION OF THE COPYRIGHT OWNER.

A CATALOGING IN PUBLICATION RECORD IS AVAILABLE FROM THE LIBRARY OF CONGRESS.

> ISSN 1542-1554 ISBN 978-0-7566-2877-2

FLOORS ARE REFERRED TO THROUGHOUT IN ACCORDANCE WITH EUROPEAN USAGE; IE THE "FIRST FLOOR" IS THE FLOOR ABOVE GROUND LEVEL.

Front cover main image: Dome of the Rock, Temple Mount, Jerusalem

The information in this DK Travel Guide is checked regularly.

Every effort has been made to ensure that this book is as up-to-date as possible at the time of going to press. Some details, however, such as telephone numbers, opening hours, prices, gallery hanging arrangements and travel information are liable to change.

The publishers cannot accept responsibility for any consequences arising from the use of this book, nor for any material on third party websites, and cannot guarantee that any website address in this book will be a suitable source of travel information. We value the views and suggestions of our readers very highly. Please write to: Publisher, DK Eyewitness Travel Guides,

Dorling Kindersley, 80 Strand, London WC2R ORL, Great Britain.



Mount of Olives, Jerusalem

CONTENTS

HOW TO USE THIS GUIDE **6**

INTRODUCING JERUSALEM & THE HOLY LAND


DISCOVERING JERUSALEM AND THE HOLY LAND **10**

PUTTING THE HOLY LAND ON THE MAP **12**

PUTTING JERUSALEM ON THE MAP 14

A PORTRAIT OF THE HOLY LAND **16**

THE HOLY LAND THROUGH THE YEAR **36**



Old Jaffa's attractive waterfront



JERUSALEM AREA BY AREA

JERUSALEM AT A GLANCE **58**

THE MUSLIM OUARTER **60**

THE JEWISH OUARTER **76**

THE CHRISTIAN AND ARMENIAN QUARTERS **88**



Window detail, Dome of the Rock

THE MOUNT OF OLIVES AND MOUNT ZION 108

MODERN JERUSALEM **118**

> FURTHER AFIELD **128**

JERUSALEM STREET FINDER **152**

THE HOLY LAND REGION BY REGION

THE HOLY LAND AT A GLANCE **162**

THE COAST AND GALILEE **164**

THE DEAD SEA AND THE NEGEV DESERT **186**

WESTERN JORDAN 206

THE RED SEA AND SINAI **236**



Bedouin camel, Western Jordan

TRAVELLERS' NEEDS

WHERE TO STAY 252

RESTAURANTS, CAFÉS AND BARS **266**

> SHOPS AND MARKETS 282

ENTERTAINMENT IN THE HOLY LAND **288**



Middle Fastern handicrafts

SPORTING AND SPECIALIST HOLIDAYS IN THE HOLY LAND 292

SURVIVAL GUIDE

PRACTICAL INFORMATION **298**

TRAVEL INFORMATION **308**

GENERAL INDEX 316

ACKNOWLEDGMENTS 332

PHRASE BOOK 335



Pomegranates



The remote St Catherine's Monastery in Sinai

HOW TO USE THIS GUIDE

most from your visit to Jerusalem and the Holv Land. by providing detailed practical information. Introducing Jerusalem and the Holy Land maps the region are listed in Travellers' Needs, while and sets it in its historical and cultural the Survival Guide has tips on travel. context. The Jerusalem section and money and other practical matters.

his guide helps you to get the the four regional chapters describe important sights, using maps, photographs and illustrations. Features cover topics from food to wildlife. Recommended hotels and restaurants



areas, each with its own chapter. A last chapter, Further Afield, covers peripheral sights. All sights are numbered and plotted on the chapter's area map. The detailed descriptions of the sights are easy to locate, as they follow the numerical order on the map.

A locator map shows where you are in relation to other areas of the city centre.

Each area of Jerusalem has THE CHRISTIAN AND its own colour-coded thumb ARMENIAN QUARTERS tab as shown inside the front cover. Sights at a Glance lists the chapter's sights by category: Holy Places Historic Districts, Museums

Area Map

For easy reference. sights are numbered and located on a map. The central sights arealso marked on the Street Finder maps on pages 156-59.

and Archaeological Sites.

Street-by-Street Map This gives a bird's-eve view of the key area in each chapter.


Stars indicate the sights that no visitor should miss.



Walking routes, shown in red, suggest where to visit on foot.

3 Detailed information *— The main sights in the city* are described individually. Addresses, telephone numbers and opening hours are given, as well as information on admission charges, guided tours, photography, wheelchair access and public transport.





THE HOLY LAND REGION BY REGION

Apart from Jerusalem, the Holy Land has been divided into four other regions, each of which has a separate chapter. The most interesting cities. towns, historical and religious sites, and other places of interest. are located on a Regional Map.

Regional Map


This shows the road network and gives an illustrated overview of the whole region. Interesting places to visit are numbered and there are also useful tips on getting to and around the region by car and public transport.

Each region of the Holy Land can be quickly identified by its colour-coded thumb tabs (see inside front cover)



Detailed information.

3 All the important towns and other places to visit are described individually. They are listed in order, following the numbering on the Regional Map. Within each town or city, there is detailed information on important buildings and other sights.

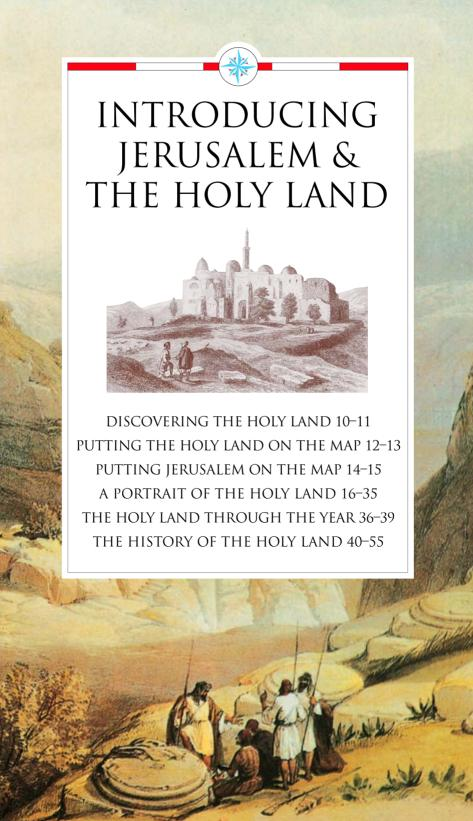


For all major sights, a Visitors' Checklist provides the practical information you will need to plan your visit.

The Top Sights

₽These are given two or more full pages. Historic buildings are dissected to reveal their interiors. Other interesting sights and areas are mapped or shown in bird's-eye view, with the most important features described.





DISCOVERING THE HOLY LAND

he "Holy Land" encompasses Israel and large regions of Jordan and Egypt Rich in associations with three of the world's major faiths - Christianity Judaism and Islam - it is a fascinating and diverse destination for pilgrims and holidavmakers alike. Religious

Mosaic in the Jewish Quarter

Jerusalem, Galilee and Mount Sinai, highlights of this exciting region.

and an array of churches. monasteries and mosques.

This is also an area of great natural beauty, from the desert landscapes of Jordan and Sinai to the lush greenery of northern Israel

and the white sands of the Mediterranean and Red Sea coasts. These two pages are highlights include the biblical sites of designed to help visitors pinpoint the



Jerusalem's Old City walls, built by Suleyman the Magnificent

JERUSALEM

- Riblical sites
- The Western Wall and Dome of the Rock
- Museum of the Holocaust

It's hard to overstate the historical significance of Jerusalem. Any trip begins with an exploration of the tightly walled Old City, home to the cornerstones of three faiths. It has the Western Wall (see p85) of Judaism; the Christian sites of the Via Dolorosa (see pp30-31) and Church of the Holy Sepulchre (see pp92-5); and the third holiest site of Islam, the Dome of the Rock (see pp72-3). Beyond these are many more attractions of similar significance, including the Mount of Olives, with its marvellous views over the city, not to mention more churches, synagogues and mosques,

Roman and Byzantine remains, medieval walls and gates, and colourful markets and bazaars.

Visits to the Mea Shearim (see p125) quarter of the new city, the Holocaust museum of Yad Vashem (see p138), and an evening in the 19th-century neighbourhood of Nakhalat Shiva (see p123) bring the Jewish Jerusalem experience up-to-date.

THE COAST AND GALILEE

- Reach life in Tel Δviv
- The Crusader port of Akko
- The Sea of Galilee

Tel Aviv (see pp168–73) is worlds apart from Jerusalem. Jerusalem is a millennia-old hill-top city, weighted with religious significance. Tel Aviv is a secular beachfront city that basks beneath a Mediterranean sun and is barely a century old. Visit Tel Aviv for the superb Museum

of the Jewish Diaspora

(see p168) and the similarly impressive Tel Aviv Museum of Art (see p170), and for its unrivalled heritage of whitewashed Bauhaus architecture (see p171). Also visit for the shopping, dining and nightlife in which the city excels Don't miss the neighbouring ancient port of Jaffa (see bb174-5) with its attractive harbour-side buildings, several of which house good seafood restaurants.

North along the coast, Akko (see pp178-9) is another old Arab port, although heavily shaped by the Crusaders, for whom this was one of their principal strongholds. It remains perhaps the most attractive old town in the entire Holy Land, Away from the coast, the Sea of Galilee (see pp182-3) is Israel's largest freshwater body. It has significant biblical links (it is where Iesus is said to have walked on the water), as well as a beautiful setting ringed by green hills.



The Mediterranean Sea laps at the beaches of central Tel Aviv

THE DEAD SEA AND THE NEGEV DESERT

- Float on the Dead Sea • Waterfalls and wildlife at
- Waterfalls and wildlife a Ein Gedi
- The legendary fortress of Masada

Floating on the highly saline waters of the **Dead Sea** (see p197), reading a book, is the oddest of sensations and one every visitor should experience for themselves. Most people choose to go to Ein Gedi, where there is a wide beach popular with bathers, and showers to remove the water's filmy residue. Ein Gedi is also home to a national park (see p196) with lush vegetation, twin gorges, waterfalls and abundant wildlife Further south is Masada (see pp200-201), a mountain-top fortress constructed by King Herod but famous for the Jewish defenders who killed themselves rather than be captured by the Romans.



The ancient mountain-top citadel of Masada in the Judaean desert

WESTERN JORDAN

- Roman ruins at Jerash
- The rock-cut, secret city of Petra
- Wadi Rum's desert landscapes

Jordan's capital, **Amman** (*see pp212–14*), boasts some Roman ruins of its own, but it also makes a good base for a day trip to the even more



Bedouin guides lead their camels through Jordan's Wadi Rum

impressive ruins at Jerash (see pp.210–11). This is one of the best-preserved Roman cities in the Middle East, with an almost complete theatre that is still used during the annual Jerash Festival.

South of Amman, the town of Madaba (see bb216-17) is worth visiting for its unique Byzantine-era mosaic map. However, the real reason that most people visit Jordan lies farther south still: Petra (see bb220-31). The legendary "Rose City" is one of the most spectacular of archaeological sites, and ranks alongside the likes of India's Tai Mahal and the Pyramids of Egypt as one of the world's must-see sights. It is possible to see the highlights in one day but there is so much to see that Petra rewards repeated visits. Make sure to allow time for Wadi Rum (see pp232-4), with its wide landscapes of red sands and towering mountains of winderoded sandstone.

THE RED SEA AND SINAI

- Dive among magnificent coral reefs
- Visit one of the world's oldest monasteries
- Watch the sun rise over the Sinai desert

The appeal for most visitors to the Sinai lies not on the land but in the dramatic underwater landscapes of the **Red Sea** (*see pp240–1*). Here, vast coral reefs provide

a home to a magical array of multi-hued marine life. This is one of the world's top diving locations, but a simple snorkel and flippers can be enough to experience this aquatic wonderland. Several resort towns provide beachfront accommodation and water-sport opportunities.

Another of Sinai's attractions is **St Catherine's Monastery** (*see pp246–8*), where a community of Orthodox monks has lived in a walled compound since the sixth century. Visitors are allowed inside to visit parts of the holy retreat.

Behind St Catherine's rises **Mount Sinai** (see p249), where, according to tradition, Moses encountered the "burning bush" and received the Ten Commandments. Modern-day pilgrims ascend the 3,700 steps to the summit to witness the sun rise over the peaks of the peninsula.



Scuba divers wading out from the beach on the Sinai coast

Putting the Holy Land on the Map

The crossroads of three continents – Africa to the south, Asia to the east and Europe to the west – the Holy Land encompasses the whole of Israel and the Palestinian Autonomous Territories, and parts of Jordan and Egypt. Its boundaries could be said to stretch from the Mediterranean in the west, inland to the Jordanian deserts, and from Galilee in the north to the southern tip of the Sinai peninsula. At the core of the Holy Land is Jerusalem, an ancient walled city which stands on the Judaean hills, just to the west of the Dead Sea, the lowest point on earth.

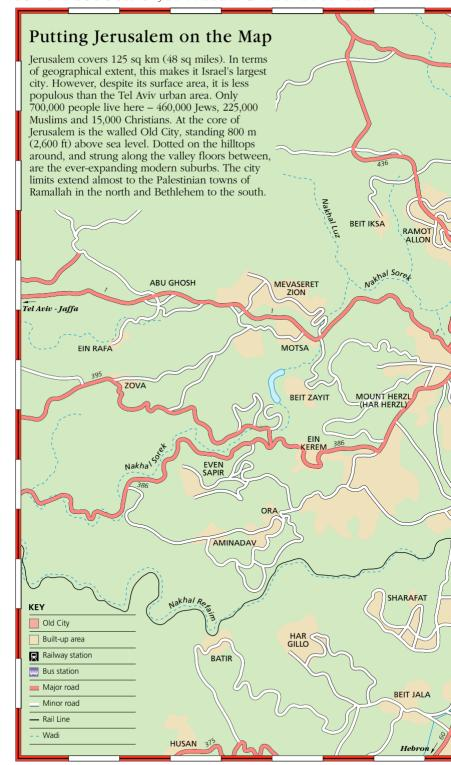


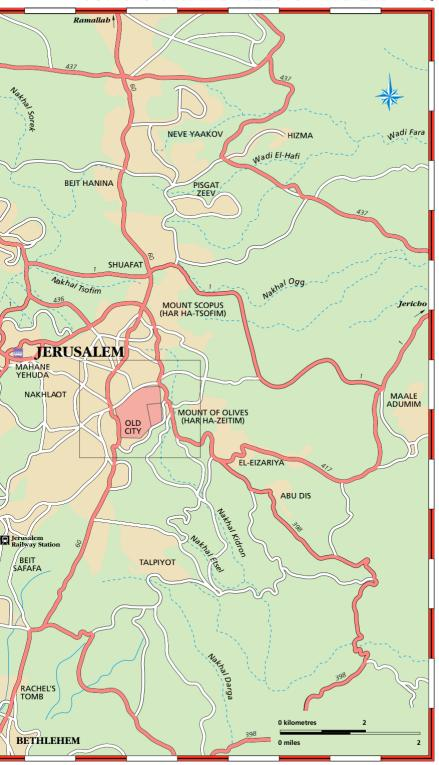


M E D I T E R R A N E A N S E A











A PORTRAIT OF The Holy Land

Jew growing up in New York, a Christian in Lisbon and a Muslim in Jakarta will have childhoods as different as can be imagined, but one thing they will share is a common set of reference points, which will include names such as Abraham and Moses, and, above all, Jerusalem and the Holy Land.

For around 2,000 years this narrow corridor of land on the eastern shore of the Mediterranean has exercised an influence on world




Mural at a Palestinian school in Jerusalem


mild shock to some to discover that this spiritual world centre is no bigger than an average city neighbourhood. Those

culture far out of proportion to its modest size. Events that are said to have taken place here in antiquity gave rise to the three great monotheistic religions. As these religions extended their influence throughout the world, so the Holy Land in general, and Jerusalem in particular, became overburdened with spiritual significance. Tradition has it that Jerusalem is where Solomon built his great temple, Christ was crucified, and the Prophet Muhammad visited on his Night Journey. It comes as a

who come to Jerusalem expecting architectural grandeur to match the stature of these spiritual highlights will be disappointed. The city's churches don't begin to compare with the soaring Gothic cathedrals of Europe. The glorious Dome of the Rock aside, the buildings are quite humble. But the effect this has is to bestow on the city an altogether appropriate air of humility and authenticity, pleasingly at odds with the hyperbole and oversell of the new millennium.



Bedouin encampment in the desert scenery of Wadi Rum, southern Jordan



The Old City of Jerusalem, viewed from the Jewish cemetery on the Mount of Olives

While Jerusalem is a city rooted in ancient history, at the same time it lies at the heart of a region which possesses a distinctly youthful nature. Both Israel and Jordan, the two countries which, along with Egypt's Sinai peninsula, make up what we know as the Holy Land, are barely more than half a century old. It is a greatly over-used travel cliché, but here it is difficult to avoid commenting on the striking mix of the ancient and modern. In Jerusalem, ultra-Orthodox Jews wearing clothes that were fashionable in Eastern Europe

Young boy playing football at the Dome of the Rock

300 years ago mingle with Christian pilgrims armed with state-of-the-art digital cameras. In the wilderness of the Negev Desert, Bedouin tribesmen speak nonchalantly on mobile phones, while in Galilee Palestinian farmers lead oxen to fields that lie in the shadow of huge biotechnology plants.

Equally striking is the mix of peoples. The modern state of Israel has drawn its citizens from virtually every continent, embracing a worldwide roll call of Jewry, from Minnesota to Murmansk, Adelaide to Addis Ababa. Side by side with the Jews – and Arabs – are such minority peoples as the Druze, a mysterious offshoot sect of Islam, and the Samaritans, who speak Arabic but pray in Hebrew and number less than 600.

In this land of diversity, even the one common element shared by the majority of Israelis, the Jewish faith, is not the uniting factor it might be. The notion of what it is to be Jewish and, more pertinently, what form a Jewish state should take, are subjects of great contention. There are large, and increasingly influential, sections of society that believe Israel should adhere strictly to the laws prescribed in the Torah. The greater part of society, however, views the notion of a religious state with horror. The gulf between the two standpoints is best

illustrated by the phenomenon of Dana International, the flamboyant transsexual singer who won the 1998 Eurovision Song Contest. It was a victory greeted with pride by a part of the nation, while to the religious sector it served only to confirm "the secular sickness of Israel".

An even more contentious issue is ownership of the land. Israel bases its right to exist on an ancient covenant with God, related in the Old Testament, in which this land was promised to the descendants of the Jewish patriarch Abraham. This is a covenant needless

to say, that is not recognized by the Palestinian Arabs, who have their own claims on the territory, based on centuries of occupancy. During the 20th century four major wars were fought between the Arabs and the Jews. The problem is still far from being resolved.

Conflict is no stranger to the region. Since the Hebrew tribes first emerged from the desert around the 12th century BC, this has been one of the world's most turbulent

International neighbourhoods. Every major Near Eastern empire fought here. This has resulted in

a fantastic legacy of historical remains, including Roman cities, Byzantine churches and early Islamic palaces. Archaeologists are constantly at work to uncover what other riches this troubled land might yield. Often, their aims go far beyond the academic: some expeditions search for



Souk stall-holder in the town of Ramallah, a busy centre of Palestinian life and culture

evidence to support territorial claims; others are seeking fabled artifacts such as the Holy Grail or the Ark of the Covenant, which they believe may hold the very key to human existence.

Amidst all this hullabaloo, one should not forget that the Holy Land is a marvellous region for the visitor. It is not necessary to have an advanced grasp of history to appreciate the magnificence of the region's ancient cities, isolated monasteries and hilltop forttresses, while the desert scenery of Wadi Rum is a setting in which to live out fantasies, and the diving in the Red Sea is reckoned by some to be unsurpassed anywhere in the world. Added to this, there is plenty of fine dining and comfortable accommodation. It is quite possible to visit the Holy Land and find that the only issue of concern is getting a decent spot on the beach.



Beach life at Tel Aviv, the vibrant cultural and commercial capital of Israel

Many of the stories recounted in the Old Testament are located within Egypt. Sinai and the "Land of Canaan", which corresponds roughly to present-day Israel. The Bible gives plenty of precise geographical references. Some places, such as Jerusalem and Jericho, still exist and have vielded archaeological evidence confirming some. but by no means all, of the references to them in the Old Testament. Other sites were only attached to their biblical episodes much later. Touring these sites, the visitor cannot but be aware of the contrast between the importance of the events and the often insignificant and all-too-human scale of the places in which they are said to have occurred.



The Destruction of Sodom ①
When Sodom was destroyed by God
(see p202) only Lot and his family were
spared, but his wife looked back and
was turned into a pillar of salt.



The Sacrifice of Isaac 2

God asked Abraham to sacrifice his son, Isaac. The patriarch was about to obey when an angel stayed his band and instructed him to slaughter a ram instead (Genesis 22). Tradition identifies the place of sacrifice as Mount Moriah, later a part of Jerusalem, and the site on which Solomon's Temple is said to have been subsequently build (see p41).

Gaza 🔞

The Tombs of the Patriarchs ③

Acquired as a burial place for his wife Sarah, the Machpelah cave was the first plot in the Land of Canaan purchased by Abraham (Genesis 23). A mosque/synagogue now occupies the traditional site of the tomb, located in the present-day town of Hebron (see p196).

0 kilometres	100
0 miles	50



Moses Receives the Ten Commandments ①
Since the 4th century, Mount Sinal (see pp246–7)
bas been associated with the story of Moses and
the Ten Commandments (Exodus 20). The Bible
places Mount Sinai in a region called Horeb, but
the location of Horeb has never been identified.

Mount Sinai

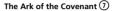


The Death of Moses (5)

Moses is said to have seen the Promised Land from the summit of Mount Nebo and died in the same place. Christian tradition identifies Mount Nebo (see p215) as being just southwest of modern-day Amman. As the Bible states, the whereabouts of Moses' tomb is unknown (Deuteronomy 34: 1-7).

Joshua Conquers Jericho (6)

The Old Testament story tells bow the walls of Jericho (see p190) fell to the blast of borns (Joshua 6). This ancient oasis was the first city conquered by the Israelites, led by Joshua, after they emerged from their 40 years in the wilderness.



At Sbilob the Jews built the first temple and placed in it the Ark of the Covenant, the sacred container of the tablets of the Ten Commandments. The Ark is shown here in a 13thcentury illumination being carried by two angels.

Samson and Delilah (8)

The climax of this story, in which Samson pulls down the Philistines' temple, killing bimself and his enemies, is described as taking place in Gaza (Judges 14–16).





Shiloh

Jerusalem 6 Jericho

9 Ha-Ela Valley 5 Mount Nebo

Hebron 3

•Beersheva Sodom ① SEA MOAB



David Defeats Goliath (9)

As the champion of the Israelites during the reign of King Saul, David defeated Goliath and routed the Philistines (I Samuel 17). The site of the battle is given as the Ha-Ela Valley, northwest of Hebron.

Elijah and the Prophets of Baal (10)

Elijab challenged the prophets of the Canaanite god Baal (left). An allar was set up and sacrifices prepared. Only Elijab's offering burst into flames, showing it had been acknowledged and proving who the true God was (I Kings 18). The traditional site of this event is Mount Carmel, at Haifa (see p177).



THE OLD TESTAMENT AS HISTORY

Unlike Mesopotamia or Egypt, where ancient texts have allowed the development of a detailed historical framework, the Holy Land has yielded few written archives. The only such resource is the Bible. The later books, which describe events not too far removed from the time they were written, may be relatively accurate. For example, events recounted in Kings I and II can be corroborated by contemporary Assyrian inscriptions. However, the historical basis of stories such as those relating to Abraham, Moses or Solomon, must be viewed with caution. The Old Testament as we know it was compiled from a variety of sources, no earlier than the 6th century BC. These narratives might well contain kernels of historical reality, but by the time they came to be set down they were essentially no more than folk tales.



Assyrian obelisk (825 BC) showing Israelite King Jehu (I Kings 19)

Judaism

Jewishness is not just a matter of religion but of belonging to a people. Jews believe themselves to be descended from Abraham, to whom God promised a land "unto thee, and to thy seed after thee". Judaism traditionally passes through the female line or by conversion, different Jewish movements (Orthodox, Conservative, Reform) having different requirements. Practising Jews conduct their life by the *Torah*, which can be translated as "instruction" or "guidance". Its core is the Five Books of Moses, but the Torah also includes all the teachings and laws within the Hebrew Bible (Old Testament) and subsequent interpretations by rabbinic scholars. The creation of the State of Israel has presented the Jewish people with new political and religious challenges.



The menorah, a sevenbranched candlestick, derives from the candlestick that originally stood in Solomon's Temple.

THE WESTERN WALL

This is all that remains of the Jews' great Temple (see pp44–5), built to hold the Ark of the Covenant (see p21). It is the holiest of all Jewish sites and a major centre of pilgrimage (see p85).



THE SCROLLS OF THE TORAH

The Torah is traditionally inscribed on scrolls. During a synagogue service the scrolls are ceremonially raised to the congregation before being read. It is an honour to read them. A boy of 13 years of age or a girl of 12 (Reform Jews only) is *bar* or *bat mitzvab*, a

"child of the commandment", entitled to read from the scroll at a public service.

The Scrolls, when not in use, are placed in the ark. They may be kept in an ornamental box (right) or else tied with a binder inside a decorated cover, adorned with a breast-plate, yad, bells or crown.







The yad ("band") is a pointer used to avoid touching the sacred text. It is also meant to direct the reader's attention to the precise word and to encourage clear and correct pronunciation.



Traditional Jewish life is measured by the regular weekly day of rest. Shabbat (from sundown Friday to sundown Saturday), and a great many festivals (see pp36–9). The blowing of the shofar (a ram's born trumpet) marks Rosh ha-Shanah, the Jewish New Year.



As a result of their history of dispersion

and exile there are lewish communities in most countries of the world. Over the centuries different customs have developed in the various communities. The two main strands with their own distinctive customs are the Sephardim, descendants of Spanish Iews expelled from Spain in 1492, and the Ashkenazim descendants of Eastern European Jews. In Western

their faith to the

conditions ofmodern



in wedding dress

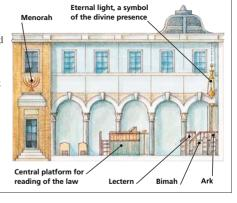
life, by such steps as improving the status of women. This divided the faith into Reform (modernizers) and Orthodox (traditionalists), with Conservative Iews somewhere in between. Israeli Iews are frequently secular or maintain only some ritual practices. The ultra-Orthodox, or *baredim*, adhere to an uncompromising form of Judaism, living in separate communities.



Ultra-Orthodox Jews in Jerusalem's Mea Shearim district in distinctive black garb

THE SYNAGOGUE

Synagogue architecture generally reflects the architecture of the host community, but with many standard elements. There must be an ark, symbolizing the Ark of the Covenant, usually placed against the wall facing Jerusalem. In front of the ark hangs an eternal light (ner tamid). The liturgy is read from the lectern at the bimab, the platform in front of the ark. The congregation sits around the hall, although in some synagogues women are segregated. Traditionally, a full service cannot take place without a minyan: a group of 10 men.



Christianity

To his followers, Jesus of Nazareth was more than just a prophet, he was the Son of God and bringer of a new covenant replacing the one given by God to Abraham (see p22). His Crucifixion in Jerusalem came to be seen as self-sacrifice for the salvation of humankind and inspired a new religious movement based on his teachings. At first this existed as a subsect of Judaism; Jesus came to be known as Christ (*Christos*, the anointed one, in Greek), as he was held to be the Messiah of Jewish prophecies. However, the new religion spread far beyond Judaea. It saw persecution, then recognition by the Roman Empire, eventually becoming its dominant religion in the 4th century AD.



The cross is a symbol of the Crucifixion of Christ. An empty cross shows that he bas risen from the dead.

THE EUCHARIST (MASS)

Greek Orthodox priests celebrate the Eucharist, the taking of bread and wine, representing the body and blood of Christ. One of the central sacraments of Christianity, it was instituted by Jesus himself at the Last Supper (see p117).



The Christian Bible is in two parts: the Old Testament consists of Jewish sacred texts; the New Testament relates the life and teaching of Jesus and his Apostles. The latter was written from the mid-1st century. Most early texts were in Greek: a definitive Latin version by St Jerome (see p195) appeared in about AD 404. The Protestant Reformation inspired translations into many other languages, such as this English version, from the 16th century.



lcons play a major role in the Greek and Russian Orthodox churches. This example from \$t Catherine's Monastery (see pp246–9) shows Christ in Majesty. Usually painted on wood, they are used as aids to devotion, bringing the worshipper into the presence of the subject.



The Virgin and Child is a favourite Christian image. Depictions of the baby Jesus emphasize the buman side of his nature, while the cult of his mother, the Virgin Mary, allows the faithful to identify with the joys and suffering of motherbood.





A Palm Sunday procession recreates Christ's entry into Jerusalem. This is a prelude to Holy Week, the most important Christian festival, commemorating the Crucifixion on Good Friday and Christ's Resurrection on Easter Sunday.



CHRISTIAN DENOMINATIONS

Almost all the major Christian churches are represented in Jerusalem. The Greek Orthodox (*see p100*) and Syrian churches were the first to be established in the city. Other ancient Christian communities include the Armenians (*see p107*), Copts and Ethiopians. The Roman Catholic Church established its own Patriarchate here in the wake of the Crusades, and the most recent arrivals were the Protestants. The Greek

Orthodox, Greek Catholic and Roman Catholic churches have large congregations, mostly of Palestinian Arabs, while priests and officials tend to be Greek and Italian.



Syrian Orthodox Christmas in Bethlehem



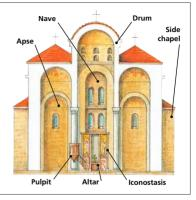
Procession of Ethiopian priests in Jerusalem



Armenian priests in their black hooded copes

CHURCHES IN THE HOLY LAND

The first churches did not appear in the Holy Land until around AD 200 – the earliest Christians gathered together in each other's homes. Roman suspicion of unauthorized sects kept these churches underground. However, the conversion to Christianity of the Roman emperor Constantine signalled a rash of building on the sites connected with the life of Christ. The usual type of Byzantine church was the basilica, a longitudinal structure with a nave (central aisle) lit by windows in the walls of the side aisles. The apse area, containing the altar, was frequently concealed by an iconostasis, a three-panelled screen adorned with icons.



Islam

Islam was founded by Muhammad, a former merchant from Mecca in Arabia, Born around AD 570, at the age of 40 he began to receive revelations of the word of Allah. These continued for the rest of his life and were transcribed as the Ouran. Muhammad's preachings were not well received in Mecca and in 622 he and his followers were forced to flee for Medina. This flight, or *heiira*, constitutes year zero in the Islamic calendar. Before Muhammad died in 632, he had returned to conquer Mecca. Within a further four vears, the armies of Islam had swept out of the Arabian desert and conquered the Holy Land.

DOME OF THE ROCK

One of the oldest and most beautiful of all mosques, the richly decorated Dome (see pp70-73) is the third most holy site of Islam after the Prophet's cities of Mecca and Medina



The Quran, the holy book of Islam, is regarded as the exact word of Allah. Muslims believe that it can never be truly understood unless read in Arabic: translations into other languages can only ever paraphrase. The Ouran is divided into 114 chapters, or suras, covering many topics, including matters relating to family, marriage, and legal and ethical concerns.

The crescent moon the symbol of Islam, has resonances of the lunar calendar which orders Muslim religious life.



THE FIVE PILLARS OF FAITH

Islam rests on what are known as the "five pillars of faith". The first of these, known as the Shahada, is a simple declaration that "There is no god but Allah and Muhammad is his Prophet". The second pillar

is the set daily prayers, performed in the direction of Mecca five times a day (though many Muslims don't completely observe this). The third pillar is the fasting during daylight hours that takes place for the whole of the holy month of Ramadan,

> and the fourth is the giving of alms. The fifth pillar is Haj: at least once in their lifetime all Muslims must, if they are able, make the pilgrimage to Mecca, birthplace of Muhammad.



House decorated with pilgrimage scenes, indicating the owner has made the Haj

Muslim at prayer





Muslim festivals are relatively infrequent, with just four major dates in the calendar (see p38). The most important of these are Eid el-Adha (which commemorates Abraham's covenant with God), marking the time of the pilgrimage, or Haj, and Eid el-Fitr, which marks the end of Ramadan Celebrations tend to be communal

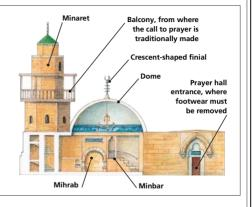
The imam is an Islamic teacher, usually attached to a particular mosque. He delivers the kbutba, or sermon, at the midday prayers on Friday. These prayers are always the best attended of the week.



The Night Journey was one of the defining episodes in the life of the Prophet Muhammad. He was carried during the night from Mecca to Jerusalem and from there made the Miraj, the ascent through the beavens to God's presence, returning to Mecca in the morning.

THE MOSQUE

Mosques come in many shapes and sizes but they all share some common characteristics. Chief of these is the mihrab, the niche that indicates the direction of Mecca. Most mosques also have a minbar, from which the imam delivers his Friday sermon. A dome usually covers the prayer hall. The minaret serves as a platform for the delivery of the call to prayer, once made by a muezzin, but these days more often a prerecorded cassette broadcast through a loudspeaker.



Sites of the New Testament

The life of Jesus Christ, as narrated in the gospels, was played out in a relatively small geographical arena. He was born in Bethlehem, he grew up in Nazareth; his baptism took place at the Jordan River near Jericho: most of his public activity was carried out around the shores of the Sea of Galilee, where he preached, narrated parables and worked miracles: and his crucifixion, resurrection and ascension all occurred in Jerusalem. Unlike the sites of the Old Testament, those of the New Testament saw the rise of sanctuaries, churches and chapels built within two or three centuries of the death of Jesus. For this reason, a number of these sites have some claim to authenticity, although, as with so much in the Holy Land, nothing is beyond dispute.



The Annunciation (1)

At Nazareth Mary was visited by the angel Gabriel and told of her forthcoming child (Luke 1: 26-38). The episode is commemorated by the Basilica of the Annunciation (see p180).



The Birth of Jesus (2)

In Bethlehem Jesus was born in a grotto and an angel appeared to shepherds in nearby fields, telling them of the birth (Luke 2: 1-20). A church was first built on the site in the 4th century (see pp194-5) and a star marks the alleged site of the Nativity.


The Wedding at Cana (3)

Jesus performed his first miracle at this small village near Nazareth at a wedding where he turned water into wine (John 2: 1-11).

Joppa (Jaffa)

The Baptism of Christ 4

John the Baptist, a cousin of Jesus, baptized and preached the coming of the Messiah on the shores of the Jordan River. John recognized Jesus as the "Lamb of God" (Matthew 3). The site traditionally identified with the baptism is east of Jericho on the Jordanian border. It lies in a military zone and is only accessible to pilgrims for the Greek Orthodox Epiphany in January and on the third Thursday in October.



0 kilometres	50
0 miles	30





The Temptations (5)

Following his baptism, Jesus went into the desert, where the Devil tried to tempt him from his 40-day fast (Matthew 4: 1-11). The Greek Orthodox Monastery of the Temptation on Mount Quarntal, just north of Jericho, marks the site of the supposed encounter (see p190).



The First Disciples (6)

Christ's first Disciples were fishermen be encountered on the banks of the Sea of Galilee. He persuaded them to leave their nets to become "fishers of men" (Matthew 5: 18–22). In the mid-1980s a fishing boat was discovered in the mud of the lake. It dates back to the 1st century AD, roughly the time of Christ, and is on display at Kibbutz Ginosan (see pp182–3).





The Multiplication of the Loaves and Fishes ① The gospels locate this famous miracle, more colourfully known as the "feeding of the 5,000" (Matthew 15: 32–39), on the shores of the Sea of Galilee. The episode is commemorated in a church at Tabkha on the lake shord (see p184), which has a mosaic in front of the altar showing a basket of bread flanked by fish.

Mount Quarntal

River Jordan

Bethlehem

JUDAEA



The Sermon on the Mount ®
The longest and one of the key
sermons in the teachings of Jesus,
the Sermon on the Mount, begins
with the Beatitudes: "Blessed are
the meek for they shall inherit the
earth..." (Matthew 5-7). Tradition
has it delivered on a small rise
at Tabkba. It is celebrated by
the nearby, octagonal Church
of the Beatitudes (see p184).

JESUS IN JERUSALEM

In what was to be the last week of his life, Jesus made a triumphal entrance into Jerusalem shortly before the Jewish feast of Passover. He proceeded to the Temple where he drove out the money changers (Matthew 21: 12–13). He gathered his Disciples to eat a Passover meal; this was to be the Last Supper. After the meal they went to the Garden of Gethsemane (see p114) where Jesus was arrested (Matthew 26: 36–56). Condemned by the Jewish authorities, he was put on trial before Pontius Pilate, possibly in the Antonia Fortress or the Citadel (see p65). After being paraded through the city (see pp30–31), he was crucified and buried at Golgotha, traditionally identified with the site of the Holy Sepulchre church. Following his Resurrection, Jesus departed earth with his Ascension from the Mount of Olives (see p112).



The Last Supper (Matthew 26: 18–30), traditionally associated with a room on Mount Zion (see p117)

Via Dolorosa



street sian

The Via Dolorosa in Jerusalem traditionally traces the last steps of Jesus Christ (see pp64–5), from where he was tried to Calvary, where he was crucified, and the tomb in the Church of the Holy Sepulchre, where he is said to have been buried. There is no historical basis for the route. which has changed over the centuries.

However, the tradition is so strong that countless pilgrims walk the route, identifying with Jesus's suffering as they stop at the 14 Stations of the Cross, each connected with a particular event in the story.



Via Dolorosa

Jerusalem City Walls



Fourteenth Station

The last Station of the Cross is the Holy Sepulchre itself. The tomb belonged to Joseph of Arimathea. who asked Pilate for Jesus's body.

-

Sixth Station Veronica wipes away Jesus's blood and sweat, and her handkerchief reveals an impression of his face. The Chapel of St Veronica commemorates the story, which is not recorded in the gospels.

Eighth Station

Iesus consoles the women of Jerusalem (Luke 23: 28). The spot is marked by a Latin cross on the wall of a Greek Orthodox Monastery.

Seventh Station Jesus falls for the second time. A large Roman column in a Franciscan chapel indicates this station.

> Ninth Station Jesus falls for the third time. The place is marked by part of the shaft of a Roman column at the entrance to the Ethiopian Monastery (see pp93-5).



Tenth to Thirteenth Stations

These four Stations (Jesus is stripped of his clothes; he is nailed to the cross; he dies; he is taken down from the cross) are all in the place identified as Golgotha (Calvary) within the Church of the Holy Sepulchre (see pp92-5).

SEREE PE

First Station

Jesus is condemned to death. The traditional site of the Roman fortress where this took place lies inside a Muslim college, the Madrasa el-Omariyya (see p68). Franciscan friars begin their walk along the Via Dolorosa here every Friday.



Second Station Jesus takes up the cross, after being flogged, and crowned with thorns. This station is in front of the Franciscan Monastery of the Flagellation (see p64).



0 metres 50 0 yards 50



Fourth Station

Jesus meets his mother Mary. This point is in front of the Armenian Church of Our Lady of the Spasm, which is built over an earlier Crusader church. This sculpture above the door shows the grief of Mary as she sees her son walking to his death.





Third Station

Jesus falls beneath the weight of the cross for the first time. This is commemorated by a small chapel with a marble relief above the door.

Fifth Station

Simon of Cyrene is ordered by the Roman soldiers to help Jesus carry the cross (Mark 15: 21). A ranciscan oratory marks this point on the Via Dolorosa, which is the start of the ascent to Calvary. This painting also shows St Veronica (see Sixth Station).

Celebrated Visitors

As a Spiritual or Utopian concept, Jerusalem has, over the centuries, been celebrated by poets and artists who have never been there, and who would perhaps hardly

have known where it was on the map. However, the Holy City and the Holy Land have also been the subject of a no less impressive number of accounts, journals and paintings by a great many well-known travellers, writers and artists who did visit. From the early

Archaeologist Charles Warren

19th century, the region also became a magnet for a steady flow of archaeologists and biblical scholars.

EARLY PILGRIMS AND TRAVELLERS

The establishment of Christianity as the religion of the Roman Empire in the 4th century AD triggered a wave of visitors drawn by the region's biblical associations. One of the first pilgrims we know of is a nun named Egeria, who was perhaps Spanish, and visited the Holv Land from AD 380 to 415. An 11th-century manuscript found in Italy in 1884 contained a copy of her travel diary. which makes frequent mention of places such as Sinai and Ierusalem. Present-day writer William Dalrymple used a similar historical account (the journal of John Moschos. a 6th-century monk who wandered the Byzantine world)

as the basis for his own Holy Land travels recounted in From the Holy

in From the Holy Mountain (1996).

Early travellers also visited the Holy Land for trade. The most famous of the merchants was Marco Polo who, in the course of his extensive travels, was entertained by the Crusaders in their halls at Akko.

The works of early Muslim travellers Stanhope include some lively descriptions of the Holy City. The 10th-century historian El-Muqaddasi described Jerusalem as "a golden basin filled with scorpions". The Morroccan scholar Ibn Batuta exceptions with the scorp of the

who, in the 14th century, travelled over 120,000 km (75,000 miles), also visited Palestine. His journals describe the Tombs of the Prophets in Hebron (see p196), and Jerusalem's Dome of the Rock (see pp72-3), of which he wrote, "It glows like a mass of light and flashes with the gleam of lightning."

REDISCOVERING THE HOLY LAND

In the wake of Napoleon's invasion of Egypt (1798) and subsequent expedition into Palestine, and the

interest it generated in the Orient, Europeans began to visit the

Holy Land. First to arrive were the explorers and adventuring archaeologists, typified by Johann Ludwig Burckhardt (see p222), who was one of the first Westerners ever to


Westerners ever to visit Jerash, and who discovered Petra in 1812. Lady Hester Stanhope was an

eccentric British aristocrat who escaped from her highsociety existence to live in Palestine. Although she did conduct some haphazard excavations in Ashkelon (north of Gaza) in 1814, she is more famous for wearing men's clothing in order to avoid wearing the veil.

In 1838, Edward Robinson, an American Protestant clergyman with an interest in biblical geography, was the first to make a proper critical study of supposed holy sites; his name is commemorated in Robinson's Arch south of the Western Wall (see p91). In 1867–70, excavations south of the Haram esh-Sharif were carried out by Lieutenant Charles Warren of the Royal Engineers, a man who, some 20 years later, would lead the investigations into the infamous Jack the Ripper serial murders in



Pilgrims in Jerusalem from the Book of Marvels on Marco Polo's travels



Jerusalem from the Mount of Olives (1859) by Edward Lear

London. He is remembered in Jerusalem today through "Warren's Shaft", the popular name for the Jebusite well at the City of David archaeological site (see p115).

THE WRITERS

As the ground was broken by the early explorers, a steady stream of adventurous travellers followed in their wake, recording their experiences for eager audiences back in the West, Francois René de Chateaubriand's brief sojourn in Jaffa, Jerusalem, Bethlehem, Jericho and the Dead Sea area as related in his Journey from Paris to Ierusalem (1811) initiated the fashion for travel journals and descriptions of the Holy Land among 19th-century literati. The French poet Alphonse de Lamartine followed in his

tracks in 1832. recording his experiences in Remembrances of a Journey to the East. In 1850 the creator of Madame Bovary, Gustave Flaubert, visited Palestine and Egypt, but found Jerusalem oppressive, writing in his diary, "It seems as if the Lord's curse hovers over the city. American authors Herman Melville and Mark Twain,

both visiting in the mid-19th century were hardly any more enamoured. Melville. author of Moby Dick, thought the Holy Sepulchre church "a sickening cheat". Twain was even more caustic. commenting in his 1895 book The Innocents Abroad. "There will be no Second Coming. Iesus has been to Jerusalem once and he will not come again. The tradition of scathing comment continued in the 20th century with George Bernard Shaw advising Zionists in the 1930s to erect notices at popular holy sites stating, "Do not bother to stop here, it isn't genuine." More recent writers have been kinder: Nobel laureate Saul Bellow produced a warm-hearted account of the city in To Ierusalem and Back (1976).

THE ARTISTS

With the writers came the artists, the best-known and most prolific of whom was David Roberts, a Scot who visited the Holy Land in 1839. He produced an enormous volume of very precise lithographs, collected and published in 1842. which ensured him fame in his own lifetime. His work remains ubiquitous today. adorning almost every book published on the Holy Land (see pp8-9). Better known for his whimsical verse, artist, writer and traveller Edward Lear (1812-63) spent time in the Holy Land, painting a fine series of watercolours.

painter William Holman Hunt, who belonged to the Pre-Raphaelite movement, settled on Ha-Neviim Street in Ierusalem in 1854. where he painted several of his most famous works. This century, Russian-born Iewish artist Marc Chagall (1887-1985) has become closely identified with Ierusalem. His naïvestyled work, with its Mark Twain strong Jewish themes

The English evangelical

can be seen at the Israel Museum (see pp132–7), in tapestry form at the Knesset (see p131), and in stained-glass windows at the synagogue of the Hadassah Hospital (see p139).



The Finding of the Saviour in the Temple (1854–60) by William Holman Hunt

The Landscape and Wildlife of the Holy Land



Asian buttercup

From the life-giving Jordan River in the north to the scattered oases of the Negev and Sinai deserts in the south, water is precious in the Holy Land. In Israel it is rare to see water that is not used for irrigating land or

creating fishponds. Away from the cultivated areas of Galilee and the coast, visitors will encounter a great variety of environments: mountains in the Golan Heights, green hills in Galilee, stony desert in the Negev and sandy desert in southern Jordan. Then there are the strange lifeless waters of the Dead Sea (see p197) and the astonishing abundance of life on the reefs of the Red Sea (see pp240-41).



The Jordan River which flows from the Golan Heights to the Dead Sea



Acacia trees growing in the Negev Desert

The fleet-footed Dorcas gazelle

is found in the southern part of Israel and the Sinai peninsula, but in dwindling numbers.

A rock hyrax basks in the hot sun. Hyraxes are hard to spot as they remain bidden among the rocks if it is overcast or cold



Ice plants are succulents that thrive in desert conditions, surviving drought by storing water in their fleshy leaves.

THE DESERT

Much of the Holy Land is desert. South of the Dead Sea, the landscape changes from scrubby steppe to rocky desert with spectacular craters such as Makhtesh Ramon (see p203). The one common tree is the hardy acacia. Animals such as gazelles, ibexes and hyraxes are found at wadis and oases, but the predators that hunted them, the striped hyena and the wolf, are now extremely rare. A more common sight is that of a wheeling vulture or eagle.



Oases are rare in the deserts of this region. Those with plentiful water, like this one planted with date palms near the Dead Sea, are exploited to the full. Others act as magnets for the wildlife of the region.

Wadis are riverbeds, dry for much of the year. After spring rains, they can fill rapidly with torrents of water, causing a brief explosion of flowers and grasses. Trees that manage to survive in these unpredictable conditions include the acacia and terebinth.



MOUNTAINS, HILLS AND CLIFFS

The highest mountains in the region are those on the Sinai peninsula and Mount Hermon in the Golan Heights. Trees on the lower slopes in the Golan include Aleppo pine and Syrian juniper. Vegetation in Sinai is very sparse as it is in the spectacular, rocky cliffs and gorges in the Judaean Hills and around the Dead Sea.



The Golan Heights



Egyptian vultures are found in many of the wilder areas such as the Negev and the mountains of northern Israel and northwestern Iordan.



Ihexes live high in the mountains. descending in the cool of the morning and late afternoon to wadis and oases to graze and drink



The Madonna lily's beautiful white flowers symbolize purity. A number of Holy Land plants have names instited by the Bible



Oranges are one of

many fruits grown

Prickly pears thrive in the bot dry climate. Introduced originally from the Americas. they are much appreciated for their sweet refreshing fruit.



CULTIVATED AREAS

Israel makes maximum use of the land available for agriculture, even using irrigation to create artificial oases in the desert. There are extensive plantations of oranges and other citrus fruits, avocados, bananas and dates. Jordan is less fortunate, its only fertile area being along the eastern side of the Jordan Valley. In Sinai there are only rare oases such as Feiran (see p249).





The laughing dove, so called for its rising and falling, laughing cry, has spread dramatically since the 1930s in the cultivated regions of Israel and western Jordan.



Neatly cultivated fields at Migdal on the western shore of the Sea of Galilee



White pelicans taking off from a field near the Hula Reserve

BIRDWATCHING IN THE HOLY LAND

Israel lies on one of the most important routes for migratory birds that winter in Africa then return to Europe and Asia to nest in the spring. Larger species



include both black and white storks and many birds of prev. In terms of the number of species that can be seen, the area around Eilat (see p205) on the Gulf of Agaba is reckoned the best place for watching migrating birds in the world. Another popular destination for birdwatchers is the Hula Reserve, an area of protected wetlands north of the Sea of Galilee.

THE HOLY LAND THROUGH THE YEAR

hared as it is by Iews. Christians and Muslims. Ierusalem has an overabundance of religious holidays. Add to these secular holidays. commemorations and cultural festivals and rarely a week passes in which some significant event is not taking place. While visitors may

want to time their visit to Kaparot ritual, eve of check these when planning coincide with some of these

as Passover (and Ramadan in Israel's Arab areas and in Jordan) many shops, restaurants and museums close for the duration or open only for limited hours, and lodging is hard to find and inflated in price. The dates of religious and other holidays vary each year so visitors should

Yom Kippur holidays. The Holy Land has events, they may equally want to avoid vear-round warm weather, but the heat

SPRING

Spring in Jerusalem usually arrives in the latter part of March This coincides with the Christian Easter and Iewish Passover celebrations. when the city is filled to bursting with pilgrims. The religious festivities are accompanied by cultural events. which increase in frequency as summer approaches. The weather is mild and this is the best time for trips to Israel's many parks, even though around the Dead Sea the thermometer is already regularly above 30° C (86° F).

MARCH

International Book Fair. Jerusalem. This annual event attracts visitors from more than 40 countries. The Ierusalem Prize is awarded.

Easter falls from late March to April for Catholics and Protestants: the Orthodox and Armenian churches celebrate a week later. Jerusalem's Easter week begins with a Palm Sunday procession from the Mount of Olives to St Anne's (see p67). The most striking ceremony is the Holy Fire (see p93), held on the Saturday of the Orthodox Easter

others. During religious holidays such in July and August can be extreme.



Palm Sunday procession in Jerusalem moving along the Via Dolorosa

APRIL

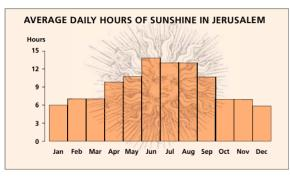
Passover, or Pesach, falls from late March to the second half of April. It celebrates liberation from slavery under the pharaohs in Egypt. During the week-long festival, shops and restaurants are closed. and public transport limited.

Boombamela Festival (1st week). Ashkelon, Israel, An alternative arts festival held on the beach.

Armenian Holocaust Day (24 Apr). Jerusalem, Marked with a procession, then a service at St James's Cathedral in memory of the Turkish massacres (see pp106-7). Mimouna is celebrated the day after Passover ends by North African Jews, with festivities throughout Israel. Music Festival (Passover), Jaffa (see pp174-5). This classical music festival takes place from May to July. Holocaust Day. Periodically throughout the day sirens signal for two minutes silence in remembrance of the victims of the Holocaust. Remembrance Day. In the same fashion as Holocaust Day, this day honours the Israeli dead from past wars.



Spring in Israel, the perfect time for exploring the countryside



Independence Day. Israeli statehood is commemorated with parades and concerts. South Sinai Camel Festival (*Apr/May*), Sharm el-Sheikh, Egypt. The Bedouin tribes of Sinai bring their camels to this huge desert race meeting.

MAY

Festival of Israel (May/Jun). The most important cultural event in Israel: three weeks of music, dance and theatre in Tel Aviv, Jerusalem, Haifa and the Roman theatres at Caesarea (see p176) and Beth Shean (see p185).

SUMMER

With fewer religious festivals, the attention over summer shifts to the coast, where the soaring temperatures are tempered by sea breezes, and to the towns of Galilee, where the altitude partially counteracts the heat.

JUNE

Ascension falls 40 days after Easter. It celebrates Christ's ascent to Heaven and in



Performance by visiting Shakespearean company at the Jerash Festival

Sunshine Chart

Even during the winter, most days have some sunshine. The summer sun can be very fierce and adequate precautions against sunburn and sunstroke should be taken. Sun screen, a bat and sunglasses are recommended. Drinking plenty of water reduces the risk of debydration.



Crowds watch an Independence Day air display on Tel Aviv's sea front

Jerusalem it is marked by prayers on the Mount of Olives (see pp110–11).

Beach Festival (all summer), Tel Avin (see pp168–73).

The city-centre beaches are the venue for rock concerts and free open-air cinema.

JULY

Film Festival (early Jul),
Jerusalem. Held at the Cinematheque (see p122), this
features the work of Israeli
and foreign directors.

Jaffa Nights (1st week), Tel
Aviv. Two weeks of open-air
concerts and shows in the
setting of old Jaffa.

Jazz Festival (Jul-Aug), Eilat.
Held on the shores of the

Red Sea, this festival draws international musicians.

Jerash Festival (late Jul and Aug), Jerash. Jordan's most important festival is held in the spectacular setting of the Roman ruins (see pp210–11). It includes folk dance, ballet, opera,

poetry competitions, theatre, classical music and displays of local handicrafts

AUGUST

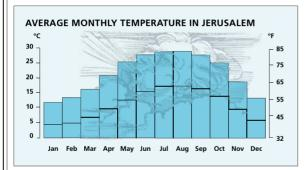
Puppet Festival, Jerusalem. This is a festival aimed at the young, with shows in various venues, notably the Train Theatre in the Liberty Bell Gardens.

Klezmer Festival, Safed *(see p181)*. A festival devoted to traditional Eastern European Jewish music.

JEWISH HOLIDAYS

The Jewish calendar is lunar, meaning that each month begins and ends at the new moon. Jewish holidays therefore fall on a different date each year compared to the Western calendar; however, they do remain roughly fixed about a certain time of the year.

Jewish girl dressed for Mimouna



Temperature

Summers in Jerusalem are bot, temperatures frequently climbing to over 30° C (86° F). In winter, the thermometer can drop to near freezing, with even the occasional snowfall. The cbart (left) shows average daily maximum and average daily minimum temperatures for each month

AUTUMN

In terms of the weather, autumn is the ideal time to visit Jerusalem. However, several major Jewish holidays occur in September and October, seriously disrupting public transport and reducing opening hours for shops and restaurants. It is also necessary to make hotel reservations well in advance.

SEPTEMBER

Rosh ha-Shanah. The Jewish New Year. It marks the start of ten days of prayer that end with Yom Kippur. On the penultimate day some Jews perform Kaparot, a ceremony in which a live fowl is waved over the head to absorb sins. The *shofar*, ram's horn, is sounded at services.

Yom Kippur. The Day of Atonement, the holiest day of the year, which Jews observe by fasting for 26 hours, not having sex and



Sukkoth booths, in which meals are taken for the feast's duration

not using cosmetics, the whole country coming to a virtual standstill

Sukkoth. Commemoration of the Israelites' 40 years in the wilderness after leaving Egypt. Makeshift "booths" are built outside where meals are eaten for seven days. The ultra-orthodox even sleep in them.

Haifa International Film Festival, Haifa, Israel. Held annually during the holiday of Sukkoth (see above), the biggest and most important film event in Israel hosts more than 200 screenings over eight days.

OCTOBER

Fringe Theatre Festival, Akko (see pp178–9). This festival in the ancient city of Akko involves local and international avant-garde groups performing in various venues.

NOVEMBER

Jerusalem Marathon (*late* Oct/early Nov). One of the major sports events in Israel with hundreds of Israelis and foreigners participating.

WINTER

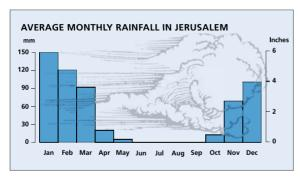
Christmas is obviously a good time to visit Bethlehem and Nazareth, especially if you can attend one of the special church services. It does occasionally snow in Jerusalem, and snow on the Golan Heights sees the skilifts operating.

MUSLIM FESTIVALS

Eid el-Fitr and Eid el-Adha are the major feasts, both lasting two or three days, and celebrated by the slaughter of sheep. The former marks the end of Ramadan, the month of fasting, observed by all devout Muslims.

Other significant days include the

Prophet's Birthday (Moulid en-Nabi) and Islamic New Year (Ras el-Sana). The Islamic year is lunar and 11 days shorter than the Western year. This means that in terms of the Western calendar Islamic festivals fall 11 days earlier each year. Hence, in 2007 Ramadan begins on 13 September, and the following year on 2 September.



Rainfall

There is virtually no rainfall in Jerustalem from April to October. Showers begin to occur in autumn and winter, and during January and February skies are often filled with threatening grey clouds. Visitors at this time would be wise to go armed with an umbrella

DECEMBER

Hanukkah. The Jewish Festival of Lights, this commemorates the reconsecration of the Temple in 164 BC (see p42). It lasts eight days, and is celebrated by the lighting of candles in a special eightbranched menorah.

Christmas (24–25 Dec). A Christmas Eve procession from Jerusalem arrives in Bethlehem for midnight mass at the Church of the Nativity (see pp194–5). To attend this service you must book

in advance at the
Christian Information Centre in
Jerusalem (see p101). The mass is also projected on a huge screen in Manger
Square. The service at Abu
Chosh (see

p139) is also impressive. In Nazareth a procession is held on the afternoon of Christmas Eve



Skiing on Mount Hermon, possible during January and February

which ends with services held in the town's six churches. International Choir Festival (26 Dec), Nazareth. In the days following the choir festival, the town plays host to sacred music concerts. Tiberias Marathon (Dec-Feb). Less well-known than the Jerusalem Marathon, this attracts many runners because of the scenery along the route (see pp182 – 3).

ΙΔΝΙΙΔRΥ

Orthodox Christmas

(7 Jan), Jerusalem. This is celebrated on Christmas Eve with a service at the Holy Trinity Church in the Russian Compound (see p124).

Armenian Christmas

(19 Jan), Jerusalem. This is celebrated with a Christmas Eve mass at St James's Cathedral in Jerusalem's Old City (see pp106 – 7).

FEBRUARY

Purim. This festival celebrates the salvation of the Jews in Persia from threatened genocide (related in the Old Testament Book of Esther). The Scroll of Esther is read publicly in the morning and on the evening of Purim. Children wear fancy dress costumes, while adults participate with the giving of gifts to the poor and to friends, feasting and drinking.



Jewish children dressed up as part of Purim festivities



THE HISTORY OF THE HOLY LAND

ince prehistoric times the fertile plains and scattered oases between the Nile and the rivers of Mesopotamia have been colonized by countless different peoples. The ebb and flow of nations continues to this day: as independent countries, both Israel and *Iordan are barely half a century old, with the lewish state composed* of a great many nationalities, all united by their shared faith.

Philistine sarcophagus

lid, 12th century BC

Much of our knowledge of the early prehistory of the Holy Land comes from the site of Jericho, just north of the Dead Sea Excavations have uncovered a series of settlements dating back to about 10,000 BC, when Stone Age hunters first abandoned their nomadic way of life. In settling, these people took the allimportant step which led to cultivating crops and domesticating animals - a

process known as the "Neolithic revolution". During the following 3.000 years small farming villages sprang up all over the region.


In the 3rd millennium BC the coastal plains witnessed the rise of a fairly uniform culture, known as the Canaanite civilization. There may never have been a single Canaanite nation; rather the Canaanites were probably organized in a series of citystates. A Canaanite army was defeated at Megiddo by the pharaoh Thutmose (1468 BC) and all the city-states were then subject to Egypt. The Canaanites nevertheless survived for two millennia - during which time they developed the world's first alphabet -

until their culture was brought to an end by the rise of two

new peoples. The first were invaders who came from the sea around 1200 BC. these were the Philistines. after whom the area was called Palestine ("land of the Philistines"). The second were the Hebrew tribes, who, between about 1200 and 1000 BC. coalesced into a political entity known as Israel.

There are several theories

as to how the Hebrews came to control Palestine: through hard-won battles, or possibly by peaceful infiltration. There are no historical sources to verify events, but the Old Testament tells how these tribes formed a confederation that eventually led to the birth of a united kingdom whose first sovereign was Saul. His successors, David (whose rule is traditionally given as from around 1010 to 970 BC) and Solomon (c.970–930 BC), laid the foundations for the Jewish nation. It was David, according to the Bible, who captured Jerusalem and made it the Israelite capital, and Solomon who built the Jews' First Temple there.



fall to the Assyrians in 701 BC

BABYLONIAN CAPTIVITY

According to the Bible, after Solomon died conflicts led to the division of the Iewish nation into two separate parts: the Kingdom of Israel in the north and the Kingdom of Judgeg in the south

Two centuries later. the Assyrians conquered the north, and many of the Jews of Israel were deported. When Judaea withheld tribute, it too was invaded and defeated at the battle of Lachish. Israelite prisoners leaving Lachish after its The Assyrians, in turn. were defeated by the

Babylonians who, in 587 BC, captured Jerusalem and destroyed Solomon's Temple, forcing the Jews of Judaea into exile. During the brief period of Babylonian captivity the Iews maintained and even strengthened their cultural and religious identity. Defeated by the Persians under Cyrus the Great in 538 BC, the Babylonians disappeared from history and the Jews were allowed to return to their land.

THE SECOND TEMPLE

Returning to Jerusalem, in the 6th century BC, the Jews built a new temple on the same site as the first. This event in the history of Jerusalem marks the beginning of what is referred to as the "Second Temple" period.

The Persians remained dominant in the region until their empire was torn apart by the armies of Alexander the Great. Judaea was swallowed up in the wake of the Macedonian's triumphant progress into Egypt. On the death of Alexander, his empire was split between three generals; the dynasties they founded proceeded to fight over the spoils, with Palestine eventually going to the Syria-based Seleucids. The culture of the Greeks spread throughout the region. This era saw the rise of the Decapolis ("ten cities" in Greek), a loose grouping of Hellenistic city-states in an otherwise Semitic land-

> scape, which included Philadelphia (Amman). Gerasa (Jerash) and Scvthopolis (Beth Shean). But Jerusalem resisted. The response of the Seleucid king Antiochus IV Epiphanes (175-164) BC) was to rededicate the Jews' temple in Ierusalem to Zeus and

make observance of Hebrew law punishable by death. Led by Judas Maccabeus, a priest of the Hasmonean family, the Jews rebelled in 164 BC. They defeated the Seleucids, took complete control of Jerusalem and reconsecrated their Temple.

Rule of Iudaea was assumed by the Hasmoneans. However, independence for the Iews did not ensure peace. There was bitter conflict between the Hasmoneans and the Pharisees, a rival priestly sect who propounded strict observance of Hebrew religious tradition. In the struggle for influence,



The recapture of the Temple by Judas Maccabeus in his successful revolt against the Seleucids, 164 BC

TIMELINE

722 BC Assyria conquers the Kingdom of Israel and sends the Israelites into exile

587 BC The Babylonians conquer Jerusalem and destroy the First Temple

515 BC The founding of the Second Temple

Alexander the Great whose successors Hellenized Palestine

800 BC

700 BC

600 BC

500 BC

400 BC



The seal of Jeroboam, a 9th-century Jewish

538 BC Cyrus the Great frees the Jews in exile in Babylon

332 BC Alexander the Great conquers Palestine both factions asked for help from the new political and military power of the period - Rome.

THE ROMANS AND IEWISH UPRISINGS

The Romans lost no time in taking advantage of this opportunity: in 63 BC their legions took Jerusalem. The Hasmoneans were superseded by a series of Roman governors, known as

procurators Anxious not to offend local religious sensibilities, the Romans had the Jewish Herod (the Great) rule as a client king in Palestine (37-4 BC). Allowed a relatively free hand in domestic affairs, the ambitious Herod expanded his frontiers and promoted architectural projects Herodion fortress com-

plexes, the port-city of Caesarea and the grand reconstruction of the Jews' Second Temple in Jerusalem.

On Herod's death his kingdom was ruled for a brief period by his three sons before being governed directly by the Romans. A heavy tax burden, insensitive administration and the imposition of Roman culture were responsible for growing discontent among the Jews. Large numbers of Messianic claimants, revolutionary prophets and apocalyptic preachers only served to inflame the situation further. This was the political climate into which Jesus Christ was born, as described in the biblical New Testament

Iewish clashes with Rome broke out repeatedly, culminating in a full-scale revolt in AD 66. It took the Romans four years to gain victory in this First. Iewish War. When in AD 70 they finally captured Jerusalem, they destroyed the city and demolished the Temple (see bb44-5). The final subjugation of the lews occurred three years later at Masada. Judaea once again became a



such as the Masada and Jerash. a former Decapolis city which flourished under the Romans

Roman province, but the Jews refused to be subdued and before long a second major revolt broke out.

THE EXILE OF THE JEWS

After the Second Iewish War (AD 132-5), Hadrian rebuilt Jerusalem as Aelia Capitolina, a Roman city, which Iews were forbidden to enter. Their communities were

> broken up and great numbers were sold into slavery and sent to Rome. Others fled. south into Egypt and across North Africa, or east to join the existing Jewish community in Babylon who had settled there after the destruction of the First Temple. This great scattering of the Jews is known as the Diaspora.

Hadrian, builder of **Aelia Capitolina**

164 BC The Maccabean Revolt results in Jewish independence

200 BC

37-4 BC Herod the Great reigns in Iudaea

100 BC

AD 66-70 First Iewish War and the destruction of the Second Temple

132-5 Second Jewish War led by Simon Bar-Kokhba

3rd century BC Growth of

the Decapolis

300 BC

1st century BC Petra-based Nabataean empire at its height 63 BC Roman legions under Pompey conquer Jerusalem

AD 73 Fall of Masada

Coin minted by the Jewish rebels at Masada



The Destruction of the Second Temple

Titus

During the Jewish Revolt of AD 66. the Romans suffered early defeats until the emperor Vespasian sent his son Titus to Jerusalem with four legions. The siege of the city was bitterly fought. Eventually, after five months, on 29 August AD 70, the city's defenders were forced to surrender. In The Jewish War. historian Flavius Josephus describes

how the Temple was set ablaze in the heat of battle. "When the flames rose up," he writes, "the Jews let out a terrific cry and, heedless of mortal danger, ran to put it out." But it was in vain, and the Second Temple was razed to the ground.



ROMAN EMPIRE AD 117

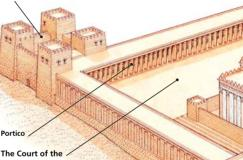
Maximum extent of the Empire



Arch of Titus


The Romans built the triumbhal Arch of Titus in the Forum in Rome, with friezes showing the victorious troops with their booty from the destroyed Temple.





Gentiles was as far into the Temple complex as non-Jews could venture.

The Causeway linked the Temple with the main city gate to the west. Evidence of it remains today in Wilson's Arch (see p85).



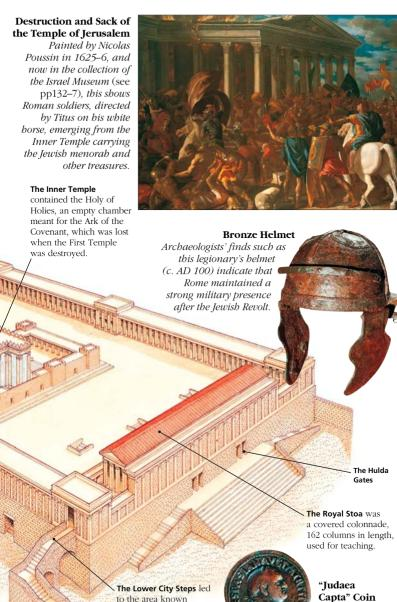
Ossuary of Caiaphas

the bones of the dead. This particular ossuary bears the name Caiaphas, which was the name of the Temple High Priest at the time of the crucifixion of Jesus.

The Western Wall

Herod's engineers created the Temple platform by building four walls around a natural bill and filling in. The Western Wall (see p85) is part of one of those retaining walls.





THE SECOND TEMPLE

Built in the 6th century BC on the same site as the First Temple, which was destroyed by the Babylonians in 587 BC, the Second Temple was greatly expanded by Herod the Great (37-4 BC). He nearly doubled the size of the Inner Temple.

as the City of David. Evidence of them exists in

Robinson's Arch (see p85).



Capta" Coin

A commemorative coin issued after the defeat of the Jewish rebels depicting, on one side, Vespasian and, on the other, Rome standing triumphant over a subdued Judaea.



Constantine the Great, the first Christian Roman emperor

PALESTINE UNDER ROMAN RULE

Despite the Jews being banned from Jerusalem, during the 2nd and 3rd centuries their religion and traditions remained very much alive in Palestine, and scholars and religious schools were active throughout Galilee. This was the period in which the academies wrote down Jewish oral law and the commentaries on it, known collectively as the Talmud.

In the early 4th century, the Christians, who had also suffered Roman persecution, were granted freedom of worship by the Emperor Constantine (306–37), himself a convert to the religion. Constantine moved his capital from Rome to Byzantium, which was renamed Constantinople.

This turn of events opened the doors of the Holy Land to pilgrims – first and foremost the devout Helena, mother of Constantine – and Jerusalem regained its former importance. The first Christian churches were built on the sites connected with the life of Christ, and monasticism spread both in the towns and in the deserts of Palestine and Egypt. The first Holy Sepulchre church was dedicated in Jerusalem in 335.

During the rule of Theodosius (379–95) Christianity became the official state religion. Not long after the Roman Empire was divided in 395 between Theodosius's two sons, the Latin-speaking

Western Empire fell to Germanic invaders but the Greek-speaking Eastern Empire, thereafter known as the Byzantine Empire, survived.

THE BYZANTINE ERA

Despite a long series of schisms within the Eastern Church over the nature of Christ (see p100), the Byzantine period was an age of relative stability and prosperity in the Holy Land. The

flow of pilgrims continued and monastic life drew ever more adherents. The construction of two important religious buildings, St Catherine's Monastery (see pp246–8) in Sinai and the enormous Nea Basilica (see b82) in Jerusalem, reflected the confidence of the era. The Holy Land became the land we can see on the early medieval mosaic map at Madaba (see pp216–17). However, upheaval was to arrive in



Byzantine icon of the Madonna and Child, 6th century

TIMELINE

AD 313 Constantine grants freedom of worship to Christians in the Edict of Milan

527–65 Reign of Byzantine emperor Justinian

661 Omayyad dynasty established in Damascus

in the Edict o

AD 300

400

500

600

395 The Roman Empire splits into East and West

638 Battle of Yarmuk River; beginning of Arab dominion in the Holy Land

Coin of Constantine, AD 320 **691** Dome of the Rock completed in Jerusalem

Pilgrimage scroll showing

the Haram esh-Sharif

614 in the form of an invading Persian army. Welcomed and supported by the Iews who hoped for greater religious freedom, the Persians massacred the Christians and desecrated their holy sites before being driven off in 628 by the forces of the Byzantine Empire.

In the same year that the Byzantines reconquered Palestine, in neighbouring Arabia an army led by the Prophet Muhammad conquered Mecca, marking the emergence of a new force in the Near East which, in a little over ten years, would change the face of the Holy Land.

Arabs regarded Jerusalem as holy in the same way as the Jews and Christians The Arabs also believed that the Prophet Muhammad had ascended to Heaven on his Night Journey (see p27) from the same rock in Jerusalem on which, according to

the Bible. Abraham had been about to sacrifice his son and over which the Iews had built their temples. Consequently, the rubble in the Temple area was cleared and construction of two mosques began there: the Dome of the Rock (691) and El-Agsa (705). Access to this "sacred precinct" (Haram esb-Sharif), was forbidden to non-Muslims.

but Christians and Jews were permitted to live in the city of Jerusalem on payment of an "infidels" tax.

Groups of Christian pilgrims regularly arrived in the Holy Land from Byzantium and Europe and were given safe passage under the successive Arab dynasties of the Omayyads (661–750). Abbasids (750–974) and, initially, the

Fatimids (975–1171). This happy state of affairs ended in 1009 when the third Fatimid caliph El-Hakim initiated the violent persecution of non-Muslims and destroyed the Holy Sepulchre. The situation became critical in 1071 when Ierusalem fell to the Seliuk Turks, who forbade Christians access to the Holy City.

The outraged response of Christian Europe was to take ip arms and set off on the first of a series of crusades spread over almost 200 years to recapture the Holy City and biblical sites of Palestine (see pp48-9).


1071 Seljuk Turks

capture Jerusalem and

THE ARABS AND ISLAM

In AD 638, only six years after Muhammad's death, the troops of his successor, or calibb, Omar defeated the Byzantines at the Yarmuk River, in modern-day Syria. The Muslims became the new rulers of Palestine.

Islam recognizes many of the prophets of the Old Testament, such as Abraham (Ibrahim), and so the



747 Earthquake drives

dwindling populations from Petra and Jerash jewellery bar Christian pilgrims 700 800 1000 1100 1099 The Crusaders take Jerusalem Dome of 975 North African Fatimid the Rock

dynasty rules the Holy Land from Cairo

Fatimid

The Crusades



Crusading emperor Frederick I

"God wills it!" With these words, on 27 November 1095 at the Council of Clermont, Pope Urban II launched an appeal to aid the Byzantines in their wars with the Seliuk Turks and so free the Holy Land. His preachings inspired more than 100,000 men and women from all over Europe to join the armies heading east. They succeeded in creating a Latin kingdom of Jerusalem, but a series of further Crusades meant to reinforce the Western

Christian presence in the east were ever less successful. Within 200 years the Crusaders were gone, leaving a legacy of fine ecclesiastical and military architecture.



THE HOLY LAND

Crusader domains 1186

Church of the Holy Sepulchre



The First Crusade

Passing through Constantinople, the Crusaders first engaged the Muslim Seljuks in Anatolia (Turkey). They conquered Nicaea and Antioch before marching down through Syria to Palestine.



The Second Crusade

Most of the Second Crusaders never made it to the HolyLand. Those that did launched a disastrous attack on Damascus and had to withdraw

Stylized Gothic gates of Jerusalem

THE CAPTURE OF JERUSALEM

On 7 June 1099, the Crusaders laid siege to Ierusalem. The Muslims held out for five weeks until on 15 July the Christian troops breached the walls unleashing a massive slaughter in the streets



TIMELINE

1119 Founding of the Knights Templar

Templar Knight 1120 1140

1148 Second Crusade defeated while besieging Damascus

1160

dynasty

(1169-1250)

1187 Saladin defeats the Crusaders at the Horns of Hattin and takes Jerusalem

1100

1099 Crusaders

becomes "Protector of

the Holy Sepulchre"

capture Jerusalem; Godfrey of Bouillon

Saladin, founder of the Ayyubid

1188-92 Third Crusade; after

1200

reconquering much of the coast. Richard I fails to retake Jerusalem

The Third Crusade

The retaking of Jerusalem by Saladin in 1187 prompted the Third Crusade. The Crusade failed to regain the Holy City, but Richard I "the Lionheart" negotiated the right of access for bilorims.





The Crucifixion was believed to have taken place on the site occupied by the Holy Sepulchre church.



The city walls were finally breached by the Crusaders in the north, near Herod's Gate, and also on Mount Zion.



The Fall of Akko

Following a succession of defeats by the Mamelukes, the Crusaders were forced to leave the Holy Land for good in 1291. The last stronghold to fall was Akko, where this coat of arms was discovered.

Siege warfare

was a major element of the Crusades; siege engines were built on site.

THE TEMPLARS AND HOSPITALLERS

Much of the defence of Crusader gains in the Holy Land fell to two elite Military Orders of monastic knights, the Hospitallers (see p99) and the Templars, so named because they were headquartered in the former Temple area of Jerusalem. The Orders occupied and refortified Crusader castles in the Holy Land, as well as building new ones of their own.



The Hospitaller castle of Belvoir in the Jordan Valley

1244 Jerusalem falls to Muslim mercenaries in the employ of Egypt 1270 Last major Crusade, led by Louis IX, ends in his death in Tunis



Louis IX embarking on the last Crusade

1240

1260


1280

1300

1217–21 Fifth Crusade

1220

1249–50 Louis IX of France leads unsuccessful invasion of Egypt **1260** Mamelukes defeat invading Mongols; Baybars becomes Sultan of Egypt **1291** Last Latin strongholds in Holy Land, including Akko, fall to Mamelukes



PALESTINE UNDER THE MAMELUKES

In the wake of the Crusades, Jerusalem slowly declined to the status of a provincial city. The Mamelukes (former slave guards of Saladin's Avyubid dynasty) ruled the Holy Land from Egypt, and the Holy City became a place of banishment for officials who fell from court favour in Cairo

While the Mamelukes had driven the Christian knights from the Holy Land, they did make allowance for Christian pilgrims. In 1333 the Franciscan Friars were permitted a presence in Jerusalem, living in the supposed Hall of the Last Supper. In 1342 Pope Clement VI ratified this mission, which took on the name of the Franciscan Custody of the Holy Land.

The following century saw the beginning of a flow of Jews into Palestine escaping persecution in Europe, a movement that has continued through into the 20th century. In this

case, the defeat of the Moors in Spain had given way to the Inquisition and the resultant expulsion of some 100.000 Jews from the country. accused of having too close ties with the vanguished Arabs.

THE OTTOMAN EMPIRE

Mameluke control of Palestine ended in 1516 with defeat at the hands of the Ottoman army, Originating in northwest Turkey, the Ottoman Turks had captured Constantinople in 1453, renaming it Istanbul. Under the rule of their greatest sultan. Suleyman the Magnificent (1520-66), vast architectural projects were carried out in Ierusalem, most notably the construction of the city walls and gates.

However, a series of weak sultans meant that by the 18th century the enormous Ottoman empire was no longer so secure, particularly in the provinces where corruption was often a system of administration. This was the case in Palestine, where the people frequently suffered heavy taxes and poor government. But the Iews continued to return, largely because

they were safer under Turkish rule than they were in Europe. Many chose to settle in Galilee, around Tiberias and Safed, joining the Sephardic Iewish communities that had fled Spain several centuries earlier. At the same time, Europe was making its

first real entry into the region since the Crusades; Napoleon landed in Egypt in 1798 and the following year he had to be repelled from invading at Akko by the Ottoman governor, Ahmed Pasha el-Jazzar.

Suleyman I, the Magnificent, Ottoman sultan, 1520-66

TIMELINE

14th century Development of the area round the Haram esh-Sharif in Jerusalem

1492 Edict signed by King Ferdinand expelling all professing Jews from Spain

1516 Ottomans defeat the Mamelukes and seize control of Palestine and Egypt

1300 1500 1600 1400

1333 Franciscans permitted to settle in Jerusalem

1400 Mamelukes halt westward advance of Mongol ruler Tamerlane

Jaffa Gate, one of seven gates built by Suleyman's engineers



1537 Suleyman the Magnificent orders the construction of the walls of Jerusalem



Akko, rebuilt by successive Ottoman governors

IFRUSALEM AND THE COLONIAL POWERS IN THE 19TH CENTURY

With the continuing decline of the Ottoman Empire the European nations, newly empowered by their Industrial Revolution, began to follow in Napoleon's wake - unsuccessful though he had been. When in 1831 the Egyptian ruler Muhammad Ali, the supposed vassal of Istanbul, seized Palestine, it was only with British military help that the Turks regained the territory. A British consul arrived in Jerusalem in 1838, followed closely by diplomatic representatives of France and Prussia. One of the causes of the

Crimean War (1854) was a dispute between France and Russia over guardianship of the Holy Places.

All the while, Jewish immigration continued. propelled by virulent anti-Semitism and pogroms in eastern Europe and throughout the Russian Empire. A result of this influx was that in the mid-19th century, Jerusalem overspilled the bounds of its medieval walls with the establishment of a series of small Iewish settlements outside the city gates. The city began to emerge from the lethargy that had characterized it in the preceding centuries.

Over in Europe there had been a growing, but not vet unified. Jewish national movement. In 1839 the British Iew Sir Moses Montefiore had first called for the creation of a Jewish state This culminated in 1896 with the publication by an Austro-Hungarian Iewish journalist named Theodor Herzl of Der Judenstat (The Jewish *State*), which proved a rallying cry for Iews worldwide. The following year saw the formation of the World Zionist Organization, with Herzl at its head. Its stated aim was "to create for the Iewish people a home in Palestine". A Jewish National Fund was set up to purchase land for settlement.

However, the Zionist immigrants were also laying the foundations for a century of conflict to come: slogans such as "A land without a people for a people without a land" ignored the fact that Palestine was already home to a large indigenous Arab population with aspirations to self-rule of its own.



The American Colony, one of a great many Western outposts established in 19th-century Jerusalem



ianissarv soldier of the sultan's guard

1831 Egypt's Muhammad Ali takes control of Palestine 1839 British Jew Sir Moses Montefiore first proposes the idea of a Jewish state

1909 Founding of Tel Aviv and first kibbutz

1812 Petra rediscovered

by Swiss explorer Jean Louis Burckhardt

1800

1860 Jerusalem's first new Jewish settlements since the Diaspora 1900

Theodor Herz

1896 Herzl publishes The Jewish State

THE COLLAPSE OF THE OTTOMANS AND THE BRITISH MANDATE

Turkish rule in Palestine ended in 1917, during World War I, when British troops under the command of General

Allenby took Jerusalem. The Arabs, under their leader Faisal had fought alongside the British and expected Palestine in return However with the Ralfour Declaration of 1917 the British had let it be known that "His Majesty's government favourably views the creation of a national Iewish home in Palestine". In the event, peace talks in 1920 put Palestine under British authority and this was ratified by the League of Nations on 24 July 1922.

The following year, in order to placate Arab discontent, the British recognized Trans-Jordan as an autonomous Arab emirate, ruled by the emir Abdullah, the eldest brother of Faisal,

with Amman as its capital. Initially under the supervision of the British in Jerusalem, the territory became totally independent in 1946, with Abdullah confirmed as its king



Zionist poster soliciting funds for a homeland in Palestine

ARAR-IEWISH CONFLICT

At the time of World War L some 500,000 Palestinian Arabs and about 85 000 Iews were living in the Holy Land. In the 20 years between then and the outbreak of World War II about 250,000 more Jews arrived at the ports of Jaffa and Haifa to settle in Palestine. Each new wave of immigrants served to increase the tension between the Palestinian and Iewish communities. In 1929 Palestinian riots

culminated in a series of pogroms in Jerusalem, Hebron and Safed, An Arab "revolt" proclaimed in 1936 led to a six-month general strike that brought the country to a standstill.



The Theodor Herzl about to dock at Haifa, decks crowded with Jewish immigrants, 1947

TIMELINE

TE Lawrence of Arabia

1916 Faisal and the Arabs, encouraged by TE Lawrence, join the British in a desert war against the Turks

24 July 1922 League of Nations ratifies British mandate in Palestine

1900

1905

1910

General Allenhy

1925



1909 Founding of out in Europe; the Tel Aviv and first kibbutz in Palestine Ottoman Turks side with Germany

PROPOSALS FOR PARTITION

By this time, the British were finding rule in Palestine extremely uncomfortable. In 1937, following the deliberations of the Peel Commission, they proposed ending the Mandate and partitioning the country. The Iews accepted but the Arabs refused, claiming that the proposed lewish homeland occupied the region's most fertile zones.

much more concerned with

developments in Europe, where war seemed inevitable. In a brazen attempt to improve relations with its potential allies, the Arabs, in 1939, on the eve of war. Britain published a "White Paper" drastically limiting Jewish immigration to Palestine. However, faced with the dangers of Nazism, tens

of thousands of Jews continued to arrive. often sneaking in clandestinely by sea. British attempts to check the immigration were, for the most part, in vain.

One effect of this new post-war situation was to inspire extremists to attacks on the British. On 22 July 1946 the Jewish mili-

tary organization Irgun - one of whose leaders was the future prime minister Menachem Begin - bombed British headquarters at the King David Hotel in Jerusalem, killing more than 80 and wounding hundreds more.

Trapped in a no-win situation, the British placed the "Palestine question" before the newly-formed United



Elsewhere, the world was Allenby Street, in the rapidly expanding Jewish Tel Aviv of the 1930s

Nations, On 29 November 1947 the UN voted for the partition of the Holy Land into an Arab state and a Jewish state. with Jerusalem under international administration. Britain announced its intention to pull out of Palestine on 15 May 1948 and leave the Arabs and Iews to fight among themselves.



Ben Gurion witnessing the departure of British troops from Haifa port in 1948

THE CREATION OF ISRAEL

Skirmishing between the Palestinians and Iews escalated as both sides manoeuvred to control as much territory as possible before the end of the Mandate. Iewish extremists attacked Palestinian villages (most infa-

mously at Deir Yassin, on the road between Tel Aviv and Jerusalem), while armed Palestinians made similar raids against Jewish settlements.

As the British prepared to leave, the Jews were ready to replace them. On 14 May 1948, the eve of departure, David Ben Gurion declared the birth of the State of Israel.

1934 Jews flee central Europe and the threat of Hitler's Germany

> 1930 1935

1929 Arab attacks on Jews in Jerusalem Hebron and Safed

1936 Arab Revolt in Palestine

1937 Peel

Commission proposes

partition of

Palestine

1939 Great Britain publishes the White Paper

1940



1947 Discovery of the Dead Sea Scrolls at Oumran

1950

14 May 1948 State of Israel declared in Tel Aviv

One of the Dead Sea Scrolls



Refugees crossing the border into Jordan in 1967

THE 1948 WAR

The Arab reaction to the creation of Israel was swift. Lebanon, Syria, Iraq, Jordan and Egypt launched a combined attack with the avowed aim of casting the new-born state into the sea. Fighting continued until an armistice

was signed in December 1949. At the cease of hostilities the Israelis had made great territorial gains at the expense of the Palestinians. Prior to 1948 the Iews owned less than seven per cent of Palestine but at the war's end they occupied about 80 per cent. As a result, some 500,000 to 750,000 Palestinians were made refugees in neighbouring Arab countries and in camps in the Egyptiancontrolled Gaza Strip and in the Iordanian-held territories on the west bank of the Jordan River.

One of the main objec-

tives of the opposing sides had been the capture of Jerusalem. Neither side had achieved this; the Israelis held the modern quarters of West Jerusalem, the Jordanians held the Old City and East Jerusalem. The city was to remain divided, along what came to be known as the Green Line, for almost 20 years.

THE ARAB-ISRAELI WARS AFTER 1949

After the violent birth of Israel, the infant state sought to strengthen its position by passing the Law of Return. This extended to all Jews throughout the world the right to live in Israel. The first to heed the invitation were communities of Jews from the Arab world, followed by displaced Jews from Europe. Those that followed came from everywhere, from the then-Soviet Union to South America.

Relations with the Arabs remained on a war footing. In 1956, the Israeli army swept into Sinai as part of the French and British plan to seize the Suez Canal,

nationalized by Egypt's President Nasser. On this occasion, under pressure from the United States and the United Nations, they were forced to retreat. Eleven years later, in 1967. Israeli tanks rolled into Sinai once again, Alarmed by a build-up of Egyptian forces on the border, Israel launched a pre-emptive attack. Despite then facing the combined forces of all its Arab neighbours, in six days Israel's army had taken the Golan Heights from Syria, the Gaza Strip and Sinai from Egypt, and the West Bank from Jordan. The Israelis



Pre-1967 poster, with the West Bank shown as part of Jordan

also captured the whole of Jerusalem. In what amounted to a face-saving exercise, on 6 October 1973, the Jewish feast of Yom Kippur, Egypt and Syria

TIMELINE

1951 Assassination of King Abdullah of Jordan in Jerusalem by Palestinian extremists

3

Hussein, crowned king of Jordan in May 1953 **6 October 1973** Yom Kippur War breaks out

1950

1955

1960

1965

5–11 June 1967 Six Day War results in reunification of Jerusalem under the Israelis



1970

1979 Camp David peace treaty signed between Egypt and Israel

1975

14 May 1948 On the declaration of the State of Israel war breaks out with the Arabs

1956 Suez crisis

Golda Meir, Israeli prime minister 1969–74



The Israeli-built wall, designed to stop Palestinian bombers

launched a surprise attack on Israeli positions. Caught off guard, the Israelis suffered initial losses but they counterattacked and reversed early Arab gains. At the cease of hostilities the action had not altered the territorial state of affairs set six years previously.

The 1973 War did, however, pave the way for the first talks between Egypt and Israel. In 1979 the two countries formally agreed to peace by signing the Camp David agreement. In 1982 Sinai was returned to Egypt.

THE OUEST FOR PEACE

The peace treaty was not welcomed by all parties. The Palestinians saw it as undermining their campaign for self-rule. Groups such as the Palestine Liberation Organisation (PLO) stepped up their anti-Israel guerrilla war. Their tactics won them little sympathy with the international community. That changed in late 1987 with the beginning of the intifada ("shaking off"), a grass-roots Palestinian revolt against Israeli occupation in the Gaza Strip and West Bank, Television screens worldwide were filled with images of stonethrowing young Arab boys facing up to well-armed Israeli soldiers. In the wake of 1991's Gulf War, the Americans brokered a meeting between Israeli and Palestinian delegations in Madrid. This seemed to achieve little, but in 1993 it was revealed that the two parties had been meeting in Norway where agreement had been reached. The signing of the "Oslo Accords" was capped that year by a handshake

between Israeli prime minister Yitzhak Rabin and PLO president Yasser Arafat on the lawn of the White House. The following year saw Jordan and Israel formally end the state of war that had existed between the two countries since 1948.

Since then, Rabin has been assassinated by a Jewish extremist and Arafat has died. Israel has celebrated 50 years of statehood but the Palestinians remain stateless. The Israelis have built a giant wall between themselves and the Palestinians in an attempt to halt the terror bombings that have been a fact of daily life since the 1990s. The cycle of violence continues, but so do the attempts to find a solution that will bring a lasting peace to the region.



Activists on both sides unite for peace

1995 Israeli 1993 Oslo 1999 1982 Sinai Accords lead to prime minister King Hussein Yasser Arafat, first Rabin and Arafat returned to Yitzhak Rabin of Iordan dies president of the shaking hands Palestinian Authority the Egyptians assassinated dies, November 2004 1980 1985 1990 1995 2000 2005 2010

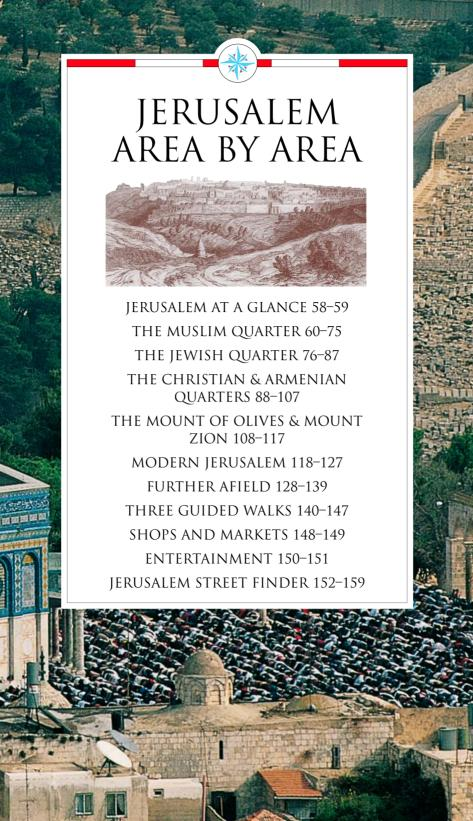
1987 Eruption of Palestinian intifada against Israeli occupation

1994 Palestinians granted limited autonomy



First issue of Palestinian stamps, 1994 2005 Israel withdraws Jewish settlements from the Gaza Strip





Ierusalem at a Glance

The old city of Ierusalem has a history that stretches back more than 3,000 years. although the present street plan dates largely from Byzantine times, and the encircling walls are from the 16th century. Within the walls, the Old City divides into four vaguely defined quarters – one each for the Christians, Jews and Muslims, and the fourth occupied by the Armenians, East and south of the Old City are the Mount of Olives and Mount Zion, both places traditionally linked with the last acts of Jesus Christ. To the north and west is modern Jerusalem, liberally endowed with fine examples of late 19th-century architecture.



The Citadel (see pp102-4) is an impressively restored. fortified complex, which has its origins in the 2nd century BC. It now houses an excellent museum devoted to the history of Jerusalem. There are also splendid views of the city from its ramparts.



The Church of the Holy Sepulchre (see pp92-5) is the most important of the Holy Land's Christian sites. Tradition has it that the church occupies the site of Golgotha, where Jesus Christ was crucified and buried



MODERN **IERUSALEM** (See pp118-127)




THE CHRISTIAN AND ARMENIAN **QUARTERS** (See pp88-107)



The Israel Museum (see pp132-7) was purpose-built in the 1960s to house the country's most significant archaeological finds, including the Dead Sea Scrolls, which are displayed in this uniquely shaped hall. The museum is situated a short distance west of the city centre.



Yemin Moshe (see pp120-1) is one of several attractive old quarters in modern Jerusalem, developed in the mid-19th century to escape overcrowding in the Old City. It is distinguished by its windmill and by this communal housing block, known as Mishkenot Shaananim.



The Haram esh-Sharif (see pp68–73) is the focus of the Muslim faith in Jerusalem. A large plateau on the eastern edge of the Old City, it contains some fine Islamic buildings, including the 8th-century El-Agsa Mosque, and the magnificent Dome of the Rock, with its dazzling interior.



The Western Wall (see p85) is Judaism's holiest site.
It is believed to be part of the great Temple enclosure
built by Herod in the 1st century BC. The plaza in front
is busy, day and night, with supplicants at prayer.






THE JEWISH QUARTER (See pp 76–85)




THE MOUNT OF OLIVES and MOUNT ZION (See pp108–117)



The Sephardic Synagogues

(see p82) are a group of four synagogues which were at the beart of the 17th-century Sephardic community, once the largest Jewish group in Jerusalem. The Ben Zakkai Synagogue, shown here, was built in 1610.



The Mount of Olives (see pp108–13) has several fine churches, including the richly decorated Russian Ortbodox Church of St Mary Magdalene.

0 metres	300
0 yards	300



THE MUSLIM QUARTER

his is the largest and most densely populated quarter of the Old City. It was first developed under Herod the Great and delineated in its present form under the



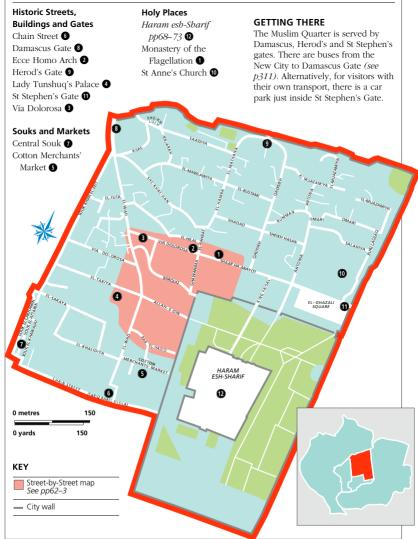
Street sign for a Quranic recitation school

Byzantines. In the 12th century it was taken over by the Crusaders, hence the quarter's wealth of churches and other Christian institutions, such as the

Via Dolorosa (seepp30–31). In the 14th and 15th centuries the Mamelukes rebuilt extensively, especially in the areas abutting the Haram esh-Sharif. The quarter has been in decay

since the 16th century. Today it contains some of the city's poorest homes. It is also one of the most fascinating and least explored parts of Jerusalem.

SIGHTS AT A GLANCE



Street-by-Street: The Muslim Quarter



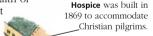
The main routes through this busy quarter are along the Via Dolorosa and up and down El-Wad. Both streets are lined with a gaudy array of shops, whose salesmen eagerly press on visitors all manner of ornaments and kitsch, from plastic crucifixes to glass-bowled water pipes. Few people stray from the main thoroughfares, but those who do are richly rewarded.

Gate

Studium Museum artifact

The quiet, winding back alleys contain a wealth of fine medieval Islamic architecture, much of it

artifact dating from the Mameluke era (1250–1516). Not all of it is in good condition, but many of these buildings still perform the functions for which they were intended.



The Austrian

DOLORO

VIA



Via Dolorosa

Crossing the quarter from east to west, this street is revered by Christian pilgrims as the route taken by Christ as he was led to his crucifixion 3



Holy Sepulchre church and the Christian Quarter

> Abu Shukri restaurant (see p272)

El-Takiya Street

A narrow, stepped street at the heart of the quarter, El-Takiya contains some of the city's finest examples of Mameluke architecture.

Lady Tunshuq's Palace The banding of

different coloured stone and panels of intricate marble inlay typify the decorative style of the Mamelukes 4



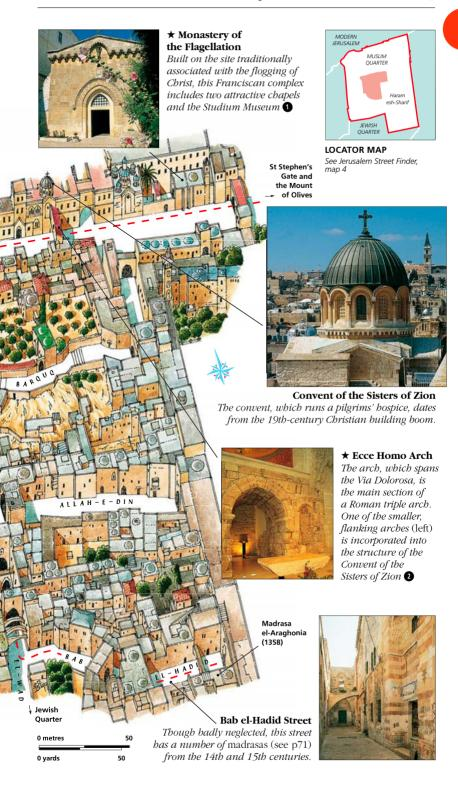
KEY

Suggested route

STAR SIGHTS

- ★ Monastery of the Flagellation
- ★ Ecce Homo Arch

For hotels and restaurants in this area see p256 and p272





Monastery of the Flagellation, with the Via Dolorosa behind

Monastery of the Flagellation **●**

Via Dolorosa. Map 4 D2. *Tel* (02) 627 0444. 8am-6pm (winter: 5pm) daily. Studium Museum 9-11:30am Mon-Sat.

Owned by the Franciscans, this complex embraces the simple and striking Chapel of the Flagellation, designed in the 1920s by the Italian architect Antonio Barluzzi, who was also responsible for the Dominus Flevit Chapel on the Mount of Olives (*see p113*). It is located on the site traditionally held to be where Christ was flogged by Roman soldiers prior to his Crucifixion (Matthew 27: 27–30; Mark 15: 16–19).

On the other side of the courtyard is the Chapel of the Condemnation, which also dates from the early 20th century. It is built over the remains of a medieval chapel, on the site popularly identified with the trial of Christ before Pontius Pilate

The neighbouring monastery buildings house the Studium Biblicum Franciscanum, a prestigious institute of biblical, geographical and archaeological studies. Also part of the complex, the **Studium Museum** contains objects found by the Franciscans in excavations at Capernaum, Nazareth, Bethlehem and various other sites. The most interesting exhibits are Byzantine and Crusader

objects, such as fragments of frescoes from the Church of Gethsemane, precursor of the present-day Church of All Nations (see p114), and a 12th-century crozier from the Church of the Nativity in Bethlehem (see pp194–5).

Crusader-era angel's head. Studium Museum

Ecce Homo Arch 2

Via Dolorosa. Map 4 D2. Convent of the Sisters of Zion Tel (02) 643 0887. 9am-noon & 2-6pm (winter: 5pm) Mon-Thu.

This arch that spans the Via Dolorosa was built by the Romans in AD 70 to support a ramp being laid against the Antonia Fortress, in which Jewish rebels were barricaded (see p44). When the Romans



The Ecce Homo Arch bridging the Via Dolorosa

rebuilt Jerusalem in AD 135 in the wake of the Second Jewish War (see p43), the arch was reconstructed as a monument to victory, with two smaller arches flanking a large central bay. It is the central bay that you see spanning the street.

One of the side arches is also still visible, incorporated into the interior of the neighbouring Convent of the Sisters of Zion. Built in the 1860s, the convent also contains the remains of the vast Pool of the Sparrow (Struthion), an ancient reservoir which collected rainwater directed from the rooftops. The pool was originally covered with a stone pavement (lithostrothon) and it was on this flagstone plaza, Christian tradition has it, that Pilate

presented Christ to the crowds and uttered the words "Ecce homo" (Latin for "Behold the man"). However, archaeology refutes this, dating the pavement to the 2nd century AD. long after the time

of Christ. Within a railed section you can see marks scratched into the stone. Historians speculate that they may have been carved by bored Roman guards as part of some kind of street game.

Via Dolorosa 3

Map 3 C3 & 4 D2.


The identification of the Via Dolorosa (see pp30-31) with the ancient "Way of Sorrows" walked by Christ on the way to his Crucifixion has more to do with religious tradition than historical fact. It nevertheless continues to draw huge numbers of pilgrims every day. The streets through which they walk are much like any others in the Muslim Quarter, lined with small shops and stalls, but the route is marked out by 14 "Stations of the Cross", linked with events that occurred on Christ's last, fateful walk. Some of the Stations are commemorated only by wall plaques, which can be difficult to spot among the religious souvenir stalls. Others are located

inside buildings. The last five Stations are all within the Holy Sepulchre church (see pp92–5).

Friday is the main day for pilgrims, when, at 3pm, the Franciscans lead a procession along the route.

In fact, the more likely route for the original Via Dolorosa begins at what is now the Citadel (see pp102–103) but was at the time the royal palace. This is where Pontius Pilate resided when in Jerusalem, making it a more likely location for the

inkely location for the trial of Christ. From here, the condemned would probably have been led down what is now David Street, through the present-day Central Souk (see p66), out of the then city gate and to the hill of Golgotha, the presumed site of which is now occupied by the Holy Sepulchre church.



Stalactite stone carvings above a window on Lady Tunshug's Palace

Lady Tunshuq's Palace •

El-Takiya St. **Map** 4 D3. *to public*.

Lady Tunshuq, of Mongolian or Turkish origin, was the wife, or mistress, of a Kurdish nobleman. She arrived in Jerusalem some time in the 14th century and had this edifice built for herself. It is one of the loveliest examples of Mameluke architecture in Jerusalem. Unfortunately the narrowness of the street



An unusually quiet Via Dolorosa, leading down from Ecce Homo Arch to El-Wad Road

prevents you from standing back and appreciating the building as a whole, but you can admire the three great doorways with their beautiful inlaid-marble decoration. The upper portion of a window recess also displays some fine carved-stone, stalactite-like decoration, a form known as *muqarnas*. The former palace now serves as an orphanage and is not open to the public.

When Lady Tunshuq died, she was buried in a small tomb across from the palace. The fine decoration on the tomb includes panels of different coloured marble, intricately shaped and slotted together like a jigsaw – a typical Mameluke feature known as "joggling".

If you head east and across El-Wad Road, you will enter a narrow alley called Ala ed-Din, which contains more fine Mameluke architecture. Most of the façades are composed of bands of different hues of stone, a strikingly beautiful Mameluke decorative technique known as *ablaa*.

Off Fl-Wad Rd Map 4 D3.

Known in Arabic as the Souk el-Oattanin, this is a covered market with next to no natural light but lots of small softly-lit shops. It is possibly the most atmospheric street in all the Old City. Its construction was begun by the Crusaders. They intended the market as a free-standing structure but later in the first half of the 14th century, the Mamelukes connected it to the Haram esh-Sharif (see bb68-73) via a splendidly ornate gate facing the Dome of the Rock. (But note, non-Muslims are not allowed to enter the Haram esh-Sharif by this gate, although you can depart this way.)

As well as some 50 shop units, the market also has two bathhouses, the Hammam el-Ahin and the Hammam el-Shifa. One of these has been undergoing restoration with a view to its being eventually opened to the public. Between the two bathhouses is a former merchants' hostel called Khan Tankiz, also being restored.

Less than 50 m (160 ft) south of the Cotton Merchants' Market on El-Wad Road is a small public drinking fountain, or *sabil*, one of several such erected during the reign of Suleyman the Magnificent.



The tunnel-like interior of the Cotton Merchants' Market

Chain Street 6

Map 4 D4

The Arabic name for this street is Tario Bab el-Silsila. which means "Street of the Gate of the Chain" The name refers to the magnificent entrance gate to the Haram esh-Sharif (see pp68–73) situated at its eastern end. The street is a continuation of David Street, and together the two streets run the width of the Old City from Jaffa Gate to the Haram esh-Sharif

Chain Street has several noteworthy buildings commissioned by Mameluke emirs in the 14th century. Heading eastwards from David Street. the first is the Khan el-Sultan caravanserai a restored travellers' inn. Further along on

the right is Tashtamuriyya Madrasa, with its elegant balcony. It houses the tomb of the emir Tashtamur. and is one of many final resting places built here in the 14th and 15th centuries in order to be close to the Haram esh-Sharif On the same side of the street is the tomb of the brutal Tartar emir

Barka Khan, father-in-law of the Mameluke ruler Baybars. who drove the Crusaders out of the Holy Land (see pp48-9). This building, with its intriguing facade decoration, now houses the Khalidi Library.

Opposite the Khalidi Library are two small mausoleums. Of the two, that of emir Kilan stands out for its austere, wellproportioned façade. Further



Some of the many and varied spices on sale at the Central Souk

along on the same side is the tomb of Tartar pilgrim Turkan Khatun, easily recognizable by the splendid arabesques on its facade. Opposite the Gate of the Chain is the impressive entrance to the 14th-century Tankiziyya Madrasa. In the inscription three sym-

> bols in the shape of a cup show that emir Tankiz, who built the college, held the important office of cupbearer. Nearby is a drinking fountain. or sabil. from the Magnificent, which

reign of Suleyman the combines Roman and Crusader motifs.

clothes and souvenirs although the section called the Butchers' Market (Souk el-Lakhamin in Arabic). restored in the 1970s, still offers all the excitement of an eastern bazaar. It is not for the faint-hearted, however. as the pungent aromas of spices and freshly slaughtered meat can be overwhelming.

Map 3 C1. 🚃 1, 2, 23. Roman Square Excavations 9am-5pm Sat-Thu, 9am-3pm Fri.

Spotting this gate is easy, not only because it is the most monumental in the Old City. but also because of the perpetual bustle of activity in the area outside the gate.

Arabs call it Bab el-Amud. the Gate of the Column. This could refer to a large column topped with a statue of the emperor Hadrian (see p43) which, in Roman times, stood just inside the gate. For Jews it is Shaar Shkhem, the gate which leads to the biblical city of Shechem, better known by its Arabic name - Nablus.

The present-day gate was built over the remains of the original Roman gate and parts of the Roman city. Outside the gate and to the west of the raised walkway, steps lead down to the excavation area. In the first section are remains of a Crusader chapel with frescoes, part of a medieval roadway and an ancient sign marking the presence of the Roman 10th Legion. Further in, metal steps lead down to the single surviving arch of

Central Souk •

David St/Chain St. Map 3 C4. 8am-7pm Sat-Thu.

The Central Souk consists of three parallel covered streets at the intersection of David Street and Chain Street. They once formed part of the Roman Cardo (see p80). Today's markets sell mostly



Window on

Khalidi Lihrary

Crowds of visitors and market traders outside Damascus Gate

the Roman gate, which gives access to the **Roman Square Excavations**. Here, the fascinating remains of the original Roman plaza, the starting point of the Roman Cardo, include a gaming board engraved in the paving stones. A hologram depicts Hadrian's column in the main plaza. It is possible to explore the upper levels of the gate as part of the ramparts walk (see pb142–3).

Herod's Gate 0

Map 4 D1.

The Arabic and Hebrew names for this gate, Bab el-Zahra and Shaar ha-Prakhim respectively, both mean "Gate of Flowers". referring to the rosette above the arch. It came to be known as Herod's Gate in the 1500s. when Christian pilgrims wrongly thought that the house inside the gate was the palace of Herod the Great's son. It was via the original. now closed entrance further east that the Crusaders entered the city and conquered it on 15 July 1099 (see pp48-9).

St Anne's Church **1**

2 Shaar ha-Arayot St. **Map** 4 E2. **Tel** (02) 628 3285. 8am-noon & 2-6pm (winter: 5pm) daily.

This beautiful Crusader church is a superb example of Romanesque architecture. It was constructed between 1131 and 1138 to replace a previous Byzantine church, and exists today in more or less its original form. It is traditionally believed that the church stands on the spot where Anne and Joachim, the



Archaeological site in front of St Anne's Church



The 16th-century St Stephen's Gate, in the Old City's eastern wall

parents of the Virgin Mary, lived. The supposed remains of their house are in the crypt, which is also noted for its remarkable acoustics

Shortly after the church was built, it was made larger by moving the facade forwards by several metres. The connection with the original church can still be seen in the first row of columns. In 1192. Saladin (see pp48-9) turned the church into a Muslim theological school. There is an inscription to this effect above the church's entrance. Later abandoned, the church fell into ruins, until the Ottomans donated it to France in 1856 and it was restored.

Next to the church are two cisterns that once lay outside the city walls. They were built in the 8th and 3rd centuries BC to collect rainwater.

Some time later, under Herod the Great they were turned into curative baths. Ruins of a Roman temple, thought to have been to the god of

to the god of medicine, can be seen here, as can those of a later Byzantine church built over the temple. It is also widely believed that this is the site of the Pool of Bethesda, described in St John's account of Christ curing a paralysed man (John 5: 1–15).

St Stephen's Gate **0**

Map 4 F2.

Suleyman the Magnificent built this gate in 1538. Its Arabic name, Bab Sitti Maryam (Gate of the Virgin Mary), refers to the Tomb of the Virgin in the nearby Valley of Jehoshaphat (see p115). The Hebrew name, Shaar ha-Arayot, or Lions' Gate, refers to the two emblematic lions on either side of the gateway, although one school of thought insists that they are panthers. There are many different stories to explain the significance of the lions. One

> is that Suleyman the Magnificent had them carved in honour of the Mameluke emir Baybars and his successful campaign to rid the Holy Land of Crusaders. The

name St Stephen's Gate was adopted in the Middle Ages by Christians who believed that the first Christian martyr, St Stephen, was executed here. Prior to that, however, it had been generally accepted that St Stephen had been stoned to death outside Damascus Gate.

The gate is also significant because of its more recent history, for it was through it that the Arab Legion penetrated the Old City in 1948 (see p54) and where Israeli paratroopers entered in 1967 (see p54). It is an excellent starting point for the walk along the Via Dolorosa (see p64).



St Stephen's Gate

Madrasa el-Omarivva is

one of several Mameluke-

era schools on the Haram.

Haram esh-Sharif a



Prophet

Haram esh-Sharif, the "Noble Sanctuary" or Temple Mount. is a vast rectangular esplanade in the southeastern part of the Old City. Traditionally the site of Solomon's Temple, it later housed the Second Temple, enlarged by Herod the Great and destroyed by the Romans (see pp44-5). Left in ruins for more than half a century, the site

became an Islamic shrine in AD 691 with the building of the Dome of the Rock. Over the centuries other buildings have been added to this, the third most important Islamic

religious sanctuary.



★ Dome of the Rock

Madraca

el-Isardivva

This is the crowning glory not just of the Haram esh-Sharif but of all Ierusalem (see pp72-3).

> Dome of the Prophet

Sabil of Oaitbey This public fountain was built on the order of the Mameluke sultan Oaitbey (ruled 1468-98). It has a superb carved stone dome, the only one of its kind in the Holy Land.

Cotton Merchants' Gate is a strikingly decorated Mameluke portal giving access to the market of the same name (see p65).

Chain Gate (Ha-Shalshelet)

> Western Wall (see p85)

Moors' Gate (Bab el-Maghariba) is one of only two gates that non-Muslims may use to enter the Haram.




Grammar College

Also known as "The Dome of Learning", this still serves as a Quranic teaching school. The doorway on the north side is flanked by some unusual candytwist columns dating from the Ayyubid era (1169–1250).

Museum of Islamic Art This engraved Mameluke vessel is part of a collection of artifacts, largely from the

Middle Ages, that includes Qurans, textiles, ceramics and weaponry (see p70).

For hotels and restaurants in this area see p256 and p272



Gate of the Tribes

(Bab el-Asbat) leads

to the Via Dolorosa.

Achat

Minaret

★ Dome of the Chain

This small dome (see p71) stands at the approximate centre of the Haram esh-Sharif, which, according to one theory, equated to the centre of the world. The 13th-century tiling on the interior surpasses even that of the Dome of the Rock.

VISITORS' CHECKLIST

Entrance via Chain Gate and Moors' Gate only. Map 4 E3.

summer: 7:30–11:30am, Sun-Thu: 1:30–2:30pm; winter: 7:30–10:30am, Sun-Thu
1:30–2:30pm. fri, Sat, Muslim hols. Advanced booking required: (02) 622 6250. Combined ticket for Dome of the Rock, El-Aqsa Mosque and Museum of Islamic Art. Minished Dome of the Rock and El-Aqsa Mosque.

Oanatir

Each of the eight flights of steps up to the platform of the Dome of the Rock is topped by a qanatir, or freestanding arcade (see p70). Some of the column capitals were recycled from Roman-era buildings.

Golden Gate is one of the original city gates (see p71) but was sealed up by the Muslims in the 7th century. The area is out of bounds.



El-Kas Fountain

Women's

mosaue

Carved from a single block of stone and dating from 1320, this is the largest of the Haram's many old but still functioning ablutions fountains.



★ El-Aqsa Mosque ginally built in the early

Originally built in the early years of the 8th century (see p70), El-Aqsa remains the main place of Islamic worship in Jerusalem and draws huge crowds of devout Muslims each Friday for noon prayer.

STAR FEATURES

- ★ Dome of the Rock
- ★ Dome of the Chain
- ★ El-Aqsa Mosque

Exploring the Haram esh-Sharif



Stone window, El-Agsa

Although the undoubted main attraction is the Dome of the Rock, the Haram esh-Sharif has a great many other features that are worthy of attention. The esplanade acts as a virtual museum of Islamic architecture, beginning with the Dome, which dates back to the Omayyad era and is the earliest structure, and running through the Ayyubid (Grammar College), Mameluke (numerous *madrasas*) and Ottoman periods. Visitors

should be aware that certain parts of the Haram esh-Sharif are out of bounds, notably the area south of the Gate of the Tribes and east of El-Aqsa.



The much reconstructed interior of the El-Aqsa Mosque

EL-AQSA MOSQUE

Construction of El-Aqsa was begun less than 20 years after the completion of the Dome of the Rock. However, unlike the Dome. whose structure and interior have remained intact over the centuries, El-Agsa has undergone great changes. In the first 60 years of its existence the mosque was twice razed to the ground by earthquakes. Its present form dates from the early 11th century. When the Crusaders captured Jerusalem in 1099, El-Aqsa became the headquarters of the Templars (see p49); their legacy remains in the three central bays of the main facade. As it appears today, the facade has seven bays; in the mid-14th century the Mamelukes added an extra two on either side of the original Crusader porch.

The interior is dominated by mid-20th century additions, notably ranks of marble columns, donated by Benito Mussolini, and an elaborately painted ceiling paid for by King Farouk of Egypt. Older elements include the mihrab, decorated in 1187 under the patronage of Saladin, and the mosaics above the central aisle arch and around the drum of the dome, dating from 1035. Until 1969, the mosque had a fine carved pulpit (minbar), also dating from the time of Saladin, but this was lost in a fire started by a deranged visitor.



A qanatir, topping a flight of steps up to the Dome



Antiquity-strewn area in front of

MUSEUM OF ISLAMIC ART

Housed in the Crusader-era refectory of the Knights Templar, this sparsely-filled museum contains objects donated to the Haram esh-Sharif over the centuries, as well as architectural remnants from many of the Haram's buildings. Worthy of mention are the precious large Qurans, with pages adorned by fine Islamic calligraphy; part of a carved cypress-wood ceiling from El-Agsa, dating from the 7th century and removed in 1948; and fine 15th-century copper doors from the Dome of the Rock. Admission to the museum is included in the fee for the Dome of the Rock and El-Aqsa Mosque.

Visitors with an interest in Islamic art should also visit the LA Mayer Museum in the new city (see p130).

THE QANATIRS

Eight short flights of steps lead up to the platform on which the Dome of the Rock sits. All these stairways are of different sizes and lengths, and they all date from different periods. The flight opposite the Sabil of Qaitbey, leading up to the main

entrance of the Dome, is unique in that it is carved out of the stone of the platform. Each flight is crowned by a slender arcade known as a *qanatir*. An alternative name for the arches is *mawazin*, or scales, because according to a

widely-accepted Muslim belief, on the day of the Last Judgment, the scales used by God to weigh the souls of humankind will be hung from these arches on the Haram

DOME OF THE CHAIN

Beside the dome of the Rock, the Haram has many other, smaller domes. The most impressive is the Dome of the Chain. immediately to the east of the Dome of the Rock. It is a simple structure of a domed roof supported on 17 columns. It originally had 20 columns but was remodelled to its current form by the Mameluke emir Baybars in the 13th century. The interior tiling is splendid (see ti69). Some mystery exists over the purpose of the dome, but it is likely that it was a treasury. Its name derives from the legend that a chain once hung from the roof, and whoever told a lie while holding it would be struck dead by lightning.

THE MADRASAS

Most of the buildings fringing the Haram are madrasas – Islamic colleges. Of these, the Ashrafiyya on the western side of the Haram, built in 1482 by Sultan Qaitbey, is a masterpiece of Islamic architecture. It has an especially ornate doorway exhibiting all the best elements of Mameluke design, including bands of different

IFRUSALEM AND ISLAM

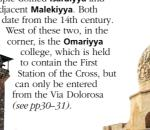
The Dome of the Rock and neighbouring El-Aqsa Mosque represent the first great religious complex in the history of Islam. Although Muslims venerate many of the same prophets as the Jews and Christians, notably Abraham (Ibrahim to the Muslims), Jerusalem itself is never mentioned in the Quran. The choice of this site was more likely a political issue. In locating his mosque on the site of the Temple, the caliph Abd el-Malik meant to reinforce the idea that the new religion of Islam, and its worldly

empire, was the successor and continuation of those of the Jews and the Christians. It was only later that Jerusalem came to be tied into Islamic tradition through the story of the Night Journey (see p27). In this, Muhammad visits el-masjid elaqsa, which means literally "the most distant mosque", and this name was retroactively applied to the whole Haram esh-Sharif before later being restricted to the mosque only.

Angel with Muhammad's robe on the Night Journey


coloured stone, stalactite carvings above the doorway and, on the benches on either side, intricate, interlocking stones known as "joggling".

Adjoining the Ashrafiyya to the north, close to the Sabil of Qaitbey, is another madrasa, the Uthmaniyya. Its upper section has beautiful wheelshaped decorations formed by inlays of yellow and red stone. Along the northern edge of the Haram are two more, the triple-domed Isardiyya and adjacent Malekiwa. Both



GOLDEN GATE

Also known as the Gate of Mercy (Bab el-Rahma), the Golden Gate was one of the original Herodian city gates. According to Jewish tradition, the Messiah will enter Jerusalem through this gate, which is said to be the reason why the Muslims walled it up in the 7th century. The existing structure dates



The domed fountain, the Sabil of Qaitbey, with part of the Ashrafiyya Madrasa in the background

Dome of the Rock



Tile above the south entrance

One of the first and greatest achievements of Islamic architecture, the Dome of the Rock was built in AD 688–91 by the Omayyad caliph Abd el-Malik. Intended to proclaim the superiority of

Islam and provide an Islamic focal point in the Holy City, the majestic structure now dominates Jerusalem and has become a symbol of the city. More a shrine than a mosque, the mathematically harmonious building echoes elements of Classical and Byzantine architecture, including the rotunda of the Holy Sepulchre (see pp92–5).



View of the Dome of the Rock with the Muslim Quarter in the background

The drum is decorated with tiles and verses from the Quran which tell of Muhammad's Night Journey.



★ Tilework

The multicoloured tiles that adorn the exterior are faithful copies of Persian tiles that Suleyman

the Magnificent added in 1545 to replace the badly damaged original mosaics.

Quranic verses

The octagonal arcade is adorned with original mosaics (AD 692) and an inscription inviting Christians to recognize the truth of Islam.



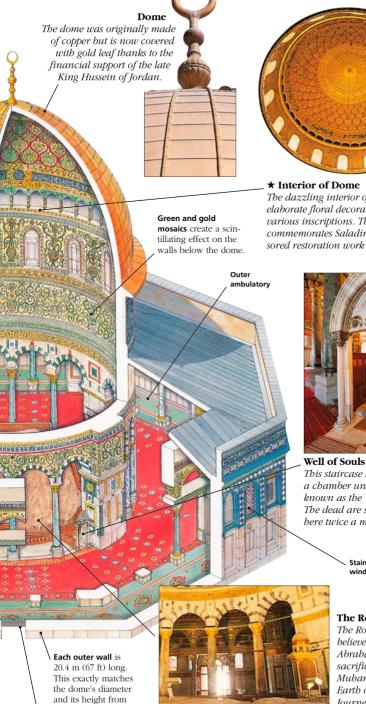
Marble panel /

Inner Ambulatory

The space between the inner and outer arcades forms an ambulatory around the Rock. The sbrine's two ambulatories recall the ritual circular movement of pilgrims around the Qaaba in Mecca.

STAR FEATURES

- ★ Interior of Dome
- ★ Tilework



the base of the drum.

South entrance

★ Interior of Dome

The dazzling interior of the cupola has elaborate floral decoration as well as various inscriptions. The large text commemorates Saladin, who sponsored restoration work on the building.

This staircase leads down to a chamber under the Rock known as the Well of Souls. The dead are said to meet here twice a month to pray.

> Stained-glass window

The Rock

The Rock is variously believed to be where Abraham was asked to sacrifice Isaac, where Muhammad left the Earth on his Night Journey (see p27), and the site of the Holy of Holies of Herod's Temple (see pp44-5).







THE JEWISH QUARTER

n Herodian times this area abutted the Temple enclosure (see bb44-5)

Land was occupied by the priestly elite. In the late Roman period. Jews were forbidden from living in Jerusalem, but under the more tolerant Arab rule a small community was reestablished here. The district became prevalently Jewish during Ottoman rule, when it acquired its present name. By

a strong tradition. After the destruction wrought in the 1948 War and the

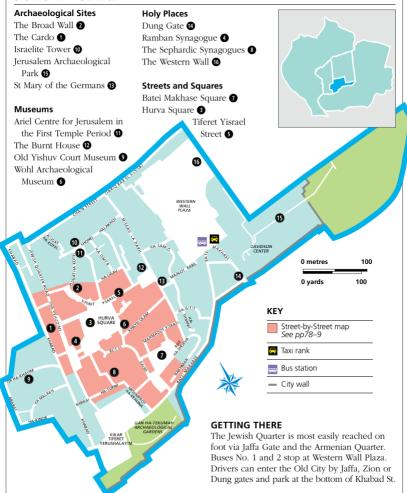
subsequent years of Iordanian occupation, the Jewish Ouarter was taken by Israeli troops in 1967, and reconstruction work began soon afterwards. A great many ruins from ancient periods were uncovered below more recent buildings. These remains were made accessible to the public, so that the Jewish Ouarter of today stands as a

Quarter synagogue the 16th century, pilgrimage to the Western Wall – the only surviving

fascinating, living mix of more than 2,000 years of Jerusalem Jewry. remnant of the Temple – had become

Ark in a Jewish





Street-by-Street: Around Hurva Square



Jewish Quarter sign

Extensively reconstructed since 1967 and largely residential. the Jewish Quarter is noticeably more orderly than the rest of the Old City. It is also relatively free of large groups of tourists. The focal


point for the local community is Hurva Square. This has a few small shops and cafés with outdoor seating. Most of the interesting sights in the quarter are just a few minutes' walk from here. Another hub of the district Looking towards Hurva Square is the Cardo and Jewish Quarter Road area, which is filled with souvenir shops and more places to eat.



from Jewish Quarter Road

shopping arcade

The Sidna Omar minaret is all that remains of a 14thcentury mosque.



★ The Cardo


This is an excavated and partially reconstructed section of the main street of Byzantine-era Jerusalem 1

The Sephardic Synagogues

Two of these four synagogues date back to the early 17th century. They all contain much ornate decoration (3)



Rothschild House




Batei Makhase Square

A small secluded square, this is favoured by local children as a play area. Its most notable feature is the elegant 19th-century Rothschild House, with its arcaded façade 🕡

SOUARI

Shelter Houses (see p82)



The Cardo •

Map 3 C4.

Now in part an exclusive shopping arcade, the Cardo was Ierusalem's main thoroughfare in the Byzantine era. It was originally laid by the Romans, then extended in the 4th century as Christian pilgrims began to flock to Jerusalem and the city expanded accordingly. The Byzantine extension, which remains in evidence today. linked the two major places of worship of the time, the Church of the Holy Sepulchre (see bb92-7) in the north and the long-since-vanished Nea Basilica (see p82) in the south.

The central roadway of the Byzantine Cardo was 12.5 m (41 ft) wide. This was flanked by broad porticoed pavements and lined with shops. Visitors can get a good idea of how the area once looked by descending to a reconstructed section, which runs for almost 200 m (650 ft) alongside Iewish Ouarter (Ha-Yehudim) Road At the southern end are the remains of original shops that were partly hewn out of the rock on the west side of the street

The Cardo's continued importance during the reign of Justinian in the 6th century is attested to by its prominent appearance on the famous Madaba map (see pp216–17). Some 500 years later, in the Crusader era, the Cardo was converted into a covered market, which is how the northern section has now been preserved, as an arcade of smart galleries and boutiques.



The Broad Wall, part of the city's 8th-century BC fortifications

The Broad Wall 2

Plugat ha-Kotel Street. Map 3 C4.

The Jewish quarter was largely destroyed during the 1948 War and allowed to deteriorate further under Iordanian occupation. Following the 1967 Israeli victory, a vast reconstruction programme resulted in many significant archaeological finds. One of these was the unearthing of the foundations of a wall 7 m (22 ft) thick and 65 m (215 ft) long. This was possibly part of fortifications built by King Hezekiah in the

8th century BC to enclose a new quarter outside the previous city wall. The need for expansion was probably brought about by a flood of refugees after the Assyrian invasion of 722 BC. On the building next to the exposed wall, a clearly visible line indicates what archaeologists think was the original height of the wall. Also visible are the remains of housing from the same period, demolished to make way for the wall, as described in the Book of Isaiah (22: 10), "And ye have numbered the houses of Jerusalem, and the houses have ye broken down to fortify the wall".

Hurva Square 3

Map 3 C4.

This is the heart and social centre of the present-day Jewish Quarter. In the maze of narrow, winding streets which, though modern, follow the topography of the

quarter before its destruction, Hurva Square is one of the few open spaces in the area. It has cafés, souvenir shops and a few snack bars that have small tables outside when the weather

is good. Also here is the Jewish Students' Information Centre, which provides help with accommodation and invitations to Shabbat (Sabbath) dinners for visiting young Jews.

Sidna Omar minaret side of the square is the minaret of

the long-since vanished 14thcentury Mameluke Mosque of Sidna Omar, along with the historic Hurva and Ramban synagogue complexes. Hurva means "ruins" and the history of the Hurva Synagogue more than justifies its name. In the 18th century a group of a few hundred Ashkenazi Jews from Poland came to Jerusalem and founded a synagogue on this site. However, it was burnt down by creditors angered by the community's unpaid debts. The synagogue was rebuilt in 1864 in a Neo-Byzantine style. However, during the fighting that took place in 1948 between the Arab and Jewish armies, the synagogue was destroyed. After the Israelis recaptured



The Cardo, the main street of Byzantine-era Jerusalem



Hurva Square, the social and commercial hub of the Jewish Quarter

the Old City in 1967, a single arch of the synagogue's main façade was reconstructed. Currently, work on the structure is underway again and it is expected that by 2010 the renovations will have been completed.

Ramban Synagogue 4


Hurva Square. **Map** 3 C4. for morning and evening prayers.

When the Spanish rabbi and scholar Moses Ben Nahman (Nahmanides) arrived in Ierusalem in 1267, he was shocked to find only a handful of Iews in the city. He dedicated himself to nurturing a Jewish community and bought land near King David's Tomb on Mount Zion in order to build a synagogue. Some time around 1400, the synagogue was moved to its present site. It was perhaps the first time there had been a Jewish presence in this quarter of the Old City since the exile of the Jews in AD 135. The synagogue had to be rebuilt in 1523 after it collapsed. It is believed that, at this time. it was probably the only Jewish place of worship in what was then Ottomancontrolled Jerusalem, In 1599 the authorities banned the Jews from worship in the synagogue and the building became a workshop. It was not until the Israelis took control of the Old City in 1967 that it was restored as a place of worship.

Tiferet Yisrael Street **9**

Map 4 D4.

This is one of the busiest streets in the Jewish Quarter It connects Hurva Square with the stairs that descend towards the Western Wall. Partway along is the shell of the ruined Tiferet Yisrael Synagogue, destroyed in the 1948 War and left gutted as a memorial. Sectarian feelings run high around here and local souvenir shops stock contentious items such as Israeli Army T-shirts and postcards of the Haram esh-Sharif with its mosques replaced by the "future Third Temple". The street ends in an attractive tree-shaded square which has several



Tiferet Yisrael Street, one of the liveliest thoroughfares in the Jewish Quarter

snack bars and cafés, including the popular Quarter Café, which serves kosher food and offers great views of the Haram esh-Sharif and Dome of the Rock from its terrace.

Wohl Archaeological Museum 6

In the era of Herod the Great (37-4 BC), the area of the present-day Jewish Quarter was part of a wealthy "Upper City", occupied for the most part by the families of important Jewish priests. During post-1967 redevelopment, the remains of several large houses were unearthed here This rediscovered Herodian quarter now lies from 3 to 7 m (10 to 22 ft) below street level, underneath a modern building. and is preserved as the Wohl Archaeological Museum.

The museum is remarkable for its vivid evocation of everyday life 2,000 years ago. All the houses had an inner courtyard, ritual baths, and cisterns to collect rain, which was the only source of water at the time. The first part of the museum, called the Western House, has a mosaic in the vestibule and a well-preserved ritual bath (mikveh). Beyond

this is the Middle Complex, the remains of two separate houses where archaeologists found a maze-pattern mosaic floor covered in burnt wood: this, they surmised, was fire damage from the Roman siege of Ierusalem in AD 70. The most complete of all the Herodian buildings is the Palatial Mansion, with more splendid mosaic floors and ritual baths.

The entrance fee to the Wohl Museum also covers admission to the Burnt House (see p84).

Batei Makhase Square **1**

Map 4 D5.

This quiet square is named after the so-called Shelter Houses (Batei Makhase), which lie just south of it. They were built in 1862 by Jews from Germany and Holland for destitute immigrants from central Europe. Tenants were chosen by lottery and charged little or no rent. Severe damage in the 1948 and 1967 wars made restoration necessary.

The work brought to light

the first remains of the Nea (New) Basilica, whose existence had previously been known only from the Madaba map (see pp216–17) and literary sources. Built by Byzantine emperor Justinian in AD 543, it was at the time the largest basilica in Palestine. The remains of one of the apses can be seen near the square's southwest corner. Although

other remains are sparse, archaeologists have now been able to trace the basilica's full extent – an enormous 100 m (328 ft) by 52 m (171 ft).

The handsome, arcaded building on the western side of the square was built

for the Rothschild family in 1871. In front of it are parts of Roman columns, whose original provenance is unknown.



The 17th-century Ben Zakkai Synagogue

The Sephardic Synagogues 3

Ha-Tupim Street. **Map** 3 C5. **Tel** (02) 628 0592. 9:30am-4pm Sun-Thu, 9:30am-12.30pm Fri.

The four synagogues in this group became the spiritual centre of the area's Sephardic community in the 17th century.

The Sephardim were descended from the

Jews expelled from Spain in 1492 and Portugal in 1497. They had first settled in the Ottoman Empire and then moved to Palestine when the latter was conquered by the

> Turks in 1516. When the first two synagogues were built, the Sephardim formed the

largest Jewish community in Jerusalem. The synagogue floors were laid well below street level to allow sufficient height for the buildings, as Ottoman law stated that synagogues should not rise above the surrounding houses.

The Ben Zakkai Synagogue was built in 1610. Its courtyard, with a matroneum, or gallery for women worshippers, was converted into the

Central Synagogue, whose present form dates from the 1830s. The Prophet Elijah Synagogue, created from a study hall built in 1625, was consecrated in 1702. Legend has it that during prayers to mark Yom Kippur, Elijah appeared as the 10th adult male worshipper needed for synagogue prayer - hence the building's name. The Istambuli Synagogue was built in 1857 and, like the other three. contains furnishings salvaged from Italian synagogues damaged in World War II.

Old Yishuv Court Museum

6 Or ha-Khayim Street. **Map** 3 C5. **Tel** (02) 627 6319. 10am–3pm Sun–Thu, 10am–1pm Fri. **3**

This small museum, devoted to the history of the city's Jewish community from the mid-19th century to the end of Ottoman rule in 1917, occupies one of the oldest complexes

of rooms in the Jewish Quarter. Of Turkish construction, thought to date from the 15th or 16th centuries, it was once part of a private home. The exhibits, consisting largely of reconstructed interiors. memorabilia and photographs, also include the Ari Synagogue on the ground floor. This was used by a Sephardic congregation during most of the Ottoman period. Badly damaged in the fighting of 1936, it fell into disuse until 1967, when it was restored. On the top floor is the



Bimah from the

Istambuli Synagogue

Rothschild House and a Roman column base and capital in Batei Makhase Square



Household objects on display at the Old Yishuy Court Museum

18th-century Or ha-Khayim Synagogue, used by Ashkenazi Jews in the 19th century. Closed between 1948 and 1967, it is now a functioning synagogue once more.

Israelite Tower **©**

Shonei Halakhot Street. **Map** 4 D4. 9am–5pm Sun–Thu, 9am–1pm Fri.

Steps at the corner of Shonei Halakhot and Plugat ha-Kotel streets lead underneath a modern apartment block to the remains of a tower of the 7th century BC. The tower, the walls of which are over 4 m (13 ft) thick and survive to a height of 8 m (26 ft), is believed to have been part of a gateway in the Israelite city wall. At its foot were found

the heads of Israelite and Babylonian arrows, as well as evidence of burning. These finds are thought to date from the Babylonian conquest of Jerusalem in 586 BC (see p42) and may identify the gate as the one through which Babylonian troops entered the city (Jeremiah 39: 3). The other visible remains belong to the 2nd-century BC Hasmonean city wall, another section of which can be seen at the Citadel (see pb102–5).

The apartment block above was built on stilts, as were other modern buildings in the Jewish Quarter, to allow access by archaeologists. However, the need to rebuild rapidly after the 1948 War meant that there was insufficient time to uncover many of the remains and draw a complete plan of the area's fortifications.

Ariel Centre for Jerusalem in the First Temple Period **6**

The principal exhibit here is a model of all the archaeological remains of First Temple Period Jerusalem (around the 8th century BC). It illustrates the relationship between remains, which can be difficult to interpret when they are seen on the ground surrounded by other buildings. It also shows the original topography of the area before valleys were filled in and occupation layers built up. An audiovisual show describes the city's history from 1000 to 586 BC.

There is also a display of finds from a secret dig carried out in 1909-11 by English archaeologist Captain Montague Parker. His team of excavators penetrated underneath the Haram esh-Sharif in search of a chamber that reputedly contained King Solomon's treasure. When news of the dig got out. violent demonstrations by Iews and Muslims, united in their opposition to the desecration of their holy site, forced Parker to flee the city.

JEWISH QUARTER ARCHITECTURE

Heavily damaged during the 1948 War, the Jewish Quarter has been almost totally reconstructed in recent times. While there is no distinct "Jewish style", the quarter's modern architecture belongs to a well-defined Jerusalem tradition. First and foremost, everything is constructed of the pale local stone. Use of this stone has been mandatory in Jerusalem since a law to this effect was passed by the British military governor, Ronald Storrs, in 1917. Buildings and street patterns are deliberately asymmetrical to evoke haphazard historical development. Streets are also narrow and cobbled, with many small courtyards and external staircases to upper levels. Buildings make great use of traditional Middle Eastern elements such as arches, domes and oriels (the high bay windows supported on brackets, much favoured by Mameluke builders). A jumble of



Modern additions harmonise with traditional styles

different heights means that the roof of one building is often the terrace of another. The result is a very contemporary look, which is at the same time firmly rooted in the past.

The Burnt House @

Tiferet Yisrael Street, Map 4 D4 **Tel** (02) 628 7211. 9am-4:20pm Sun- Thu 9am-12:20nm Fri # 1 phone in advance.

In AD 70 the Romans took Jerusalem and destroyed the Temple and Lower City to the south. A month later they rampaged through the wealthy Upper City, setting fire to the houses. The charred walls and a coin dated to AD 69 discovered during excavations show that this was one of those houses


A stone weight found among the debris bears the inscription "son of Kathros", indicating that the house belonged to a wealthy family of high priests. They are known from a subsequent reference to them in the Babylonian Talmud. written between the 3rd and 6th century AD.

The rooms on view, introduced by a slide show with commentary, comprise a kitchen, four rooms that may have been bedrooms, and a bathroom with a ritual bath. It is believed that these formed part of a much larger residence, but further excavations cannot be undertaken as the remains lie beneath presentday neighbouring houses.

The entrance fee also covers the Wohl Archaeological Museum (see p81).



The outline of rooms and some of the artifacts unearthed at the Burnt House



St Mary of the Germans @

Misgay la-Dakh Street, Map 4 D4. daily.

Immediately below the terrace of Tiferet Yisrael's Quarter Café are the original walls of St Mary of the Germans. This early 12th-century Crusader church was part of a complex that included a pilgrims' hospice (no longer in existence)

and a hospital. It was built by the Knights Hospitallers (see b49) and run by their German members. This was in response to the influx of Germanspeaking pilgrims unfamiliar with French, the lingua franca, or Latin, the official language, of

the new Latin Kingdom of Jerusalem, Activity ceased when Ierusalem fell to the Muslims in 1187, but the church and the hospital were again used during the brief period when Ierusalem was once more under Christian rule (1229-44).

Today the church is roofless. However. the walls survive to a considerable height, showing clearly the three apses of the typical basilica plan so widely used in the Holy Land from early Byzantine times.

Beside the church is a flight of steps down to the Western Wall Plaza. These provide wonderful views of the Western Wall, the Dome of the Rock and the Mount of Olives behind

Dung Gate @

Map 4 D5.

In old photographs the Dung Gate is shown to be hardly

any larger than a doorway in the average domestic house. Its name in Hebrew is Shaar ha-Ashpot, and it is mentioned in the Book of Nehemiah (2: 13) in the Old Testament. It is probably named after the ash that was taken from

the Temple to be deposited outside the city walls. The Arab name is Bab Silwan, because this is the gate that leads to the Arab village of Silwan.

The gate was enlarged by the Jordanians in 1948 to allow vehicles to pass through. It is now the main entrance and exit for the Iewish Ouarter, but it still remains the smallest of all the Old City gates. It retains its old Ottoman carved arch with a stone flower above.

Jerusalem Archaeological Park 6

See pp86-7.



Dung Gate, leading to the Western Wall

The Western Wall @

Western Wall Plaza. Map 4 D4.

1, 2, 38. on Sabbath.

Chain of the Generations Centre

Tel (1-599) 515 888. am—8pm

Sun-Thu, 8am—noon Fri. Visits must
be booked in advance. by Jewish

hols. more compulsory. Western

Wall Tunnel Tel (1-599) 515 888.
 am—evening Sun-Thu; 8am—

12:30pm Fri. Visits must be booked in advance. belowish hols. more compulsory. www.thekotel.org

A massive, blank wall built of huge stone blocks. the Western Wall (Ha-Kotel in Hebrew) is Judaism's holiest site, and the plaza in front of it is a permanent place of worship. The wall is part of the retaining wall of the Temple Mount and was built by Herod the Great during his expansion of the Temple enclosure (see bb44-5). The huge, lower stones are Herodian, while those higher up date from early Islamic times.

During the Ottoman period, the wall became where Jews came to lament the destruction of the Second Temple. For this reason it was for centuries known as the Wailing Wall.

Houses covered most of what's now the Western Wall Plaza until relatively recently. When the Israelis gained control of the Old City after the 1967 war, they levelled the neighbouring Arab district.

WORSHIP AT THE WESTERN WALL

The Western Wall Plaza functions as a large, open-air synagogue where groups gather to recite the daily, Shabbat (Sabbath) and festival services of the Jewish faith. Special events are also celebrated here, such as the religious coming of age of a boy or girl (Bar or Bat Mitzyah)



Prayers inserted into gaps between the stones of the Western Wall

Some worshippers visit the wall daily to recite the entire Book of Psalms; others, who believe that petitions to God made at the wall are specially effective, insert written prayers into the stones. On Tisha B'Av, the ninth day of the month of Av, which falls in either July or August, a fast is held commemorating the destruction of both Temples

(see pp42–5). People sit on the ground reciting the Book of Lamentations and liturgical dirges called kinot. Since the plaza is essentially a public space, conflicts arise over such issues as the relative size of the men's and women's sections and the wish of non-Orthodox groups to hold services in which men and women participate together.

Orthodox Jew at prayer beside the Western Wall

Non-Jews can approach the wall, provided they dress appropriately and cover their heads (see pp298–9).

At the left-hand corner of the men's prayer section is Wilson's Arch (named after a 19th-century archaeologist). Now contained within a building that functions as a synagogue, it originally carried the Causeway to the Temple. From the arch, archaeologists have dug the Western Wall Tunnel to explore the wall's foundations. It follows the base of the outside face of the Temple wall along a Herodian street, below today's street level, and emerges on the Via Dolorosa. The Chain of the Generations Centre tells the story of the Jewish people. Access to this and the Tunnel is by tour only; book well in advance.



The Western Wall Plaza, with the men's prayer section to the left and women's to the right

Jerusalem Archaeological Park 6




Exhibit at the Davidson Center

The area south of the Western Wall and Haram esh-Sharif is one of the most important archaeological sites in all Jerusalem. Excavations, ongoing here since 1968, have uncovered remains dating back to the First and Second Temple periods (see pp41–2), and

through Byzantine times to the Omayyad era. In this one small, L-shaped site, the entire sweep of the history of the ancient city is revealed. The new Davidson Center provides a multi-media introduction to the site and contextualizes the archaeologists' findings.



The Western Wall Plaza (see p85)



Robinson's Arch

A row of stones projecting from the wall is the remains of an arch that once supported a flight of stairs, as shown in this model at the Tower of David Museum (see pp102–5).



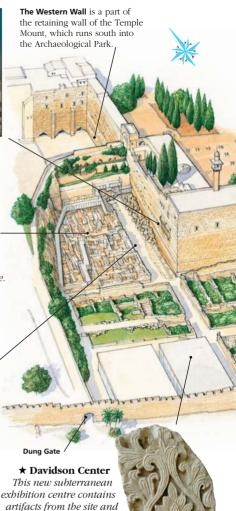
Ritual Bath (Mikveh)

The baths are where worshippers purified themselves before approaching the Temple. The divider, running down the centre of the stairs, ensured the separation of the clean and the unclean.



Herodian Street

At the base of the Temple Mount is a flagged street dating from the time of the Second Temple. It would have been lined with shops – four small doorways have been reconstructed.



screens two informative

films, plus a computer-

animated recreation

of the Second Temple.

EARLY EXCAVATORS

Before the archaeologists, the Temple Mount area drew the attentions of 19th-century biblical scholars. The American Edward Robinson (1794–1863) was the first to identify the huge arch that is now named after him. The first serious excavations were made by the British officer Captain Charles Warren, who discovered a series of underground tunnels, as well as the nearby water shaft that carries his name (see p.115).



Charles Warren, 1840-1927

VISITORS' CHECKLIST

Batei Makhase Street, Jewish Quarter. Tel (02) 627 7550.

www.archpark.il @ 8am-5pm Sun-Thu, 8am-2pm Fri. @ Sat 8 Jewish holidays. @ @ Guided tours last 1 hr and must be booked in advance. The computer-animated reconstruction of the Second Temple screened in the Davidson Center may only be viewed as part of a quided tour.

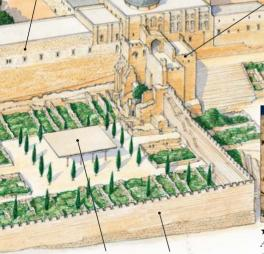


Temple Mount

The great retaining wall of the Temple Mount dates from the reign of Herod (37–4 BC). To see what the complex would have looked like at this time, turn to pages 44–5.

El-Aqsa Mosque Crusader-era tower

the Double Gate (see below).



Old City walls, from the reign of Suleyman the Great **★ Hulda Gates**


At the top of a monumental flight of steps, a Double Gate and Triple Gate (together known as the Hulda Gates) provided access to the precincts of the Second Temple. They were later walled up by the Romans.



A canopy covers what was the central courtyard of an Omayyad-era palace. The building would have filled the area between the Temple Mount and the city walls.

STAR SIGHTS

- ★ Davidson Center
- ★ Hulda Gates



THE CHRISTIAN AND ARMENIAN QUARTERS

nder Byzantine rule the Christian community of Jerusalem expanded rapidly. Settlement was concentrated in the northwest corner of the city, in the shadow of the great basilica



Old City sign made of Armenian tiles

the modern quarter remains filled with the churches, patriarchates and hospices of the city's many Christian denominations. To the south is the area traditionally inhabited by the Armenians, who have a

of the Holy Sepulchre. Bounded by long history in Jerusalem. It is one of Souk Khan el-Zeit and David Street, the quietest parts of the Old City.

SIGHTS AT A GLANCE Museums Walke Historic Areas, Streets The Citadel pp102-4 and Gates A Walk on the Roofs Mardigian Museum Christian Ouarter Road 6 Museum of the Greek Iaffa Gate Orthodox Patriarchate Muristan 4 Omar ibn el-Khattab Square 10 Churches Zion Gate 13 Alexander Hospice 2 Church of the Holy Sepulchre bb92-5 1 Church of St John Christi the Baptist 6 Lutheran Church of the Redeemer 3 St James's Cathedral @ St Mark's Church **GETTING THERE** These two quarters are served mainly by Jaffa Gate: a great many buses from the New City halt just outside. The area can also be entered from Zion and New gates. Zion Gate has parking just outside. KEY Street-by-Street map See pp90–1 Tourist information Taxi rank City wall 0 metres 150 0 vards 150

Street-by-Street: The Christian Quarter



Capital from the Church of the Redeemer

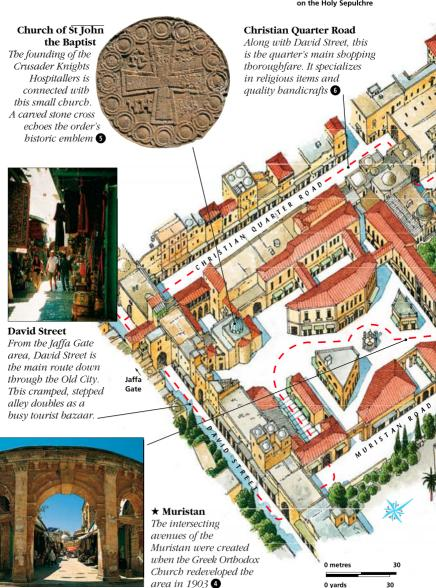
For hotels in this area see p256

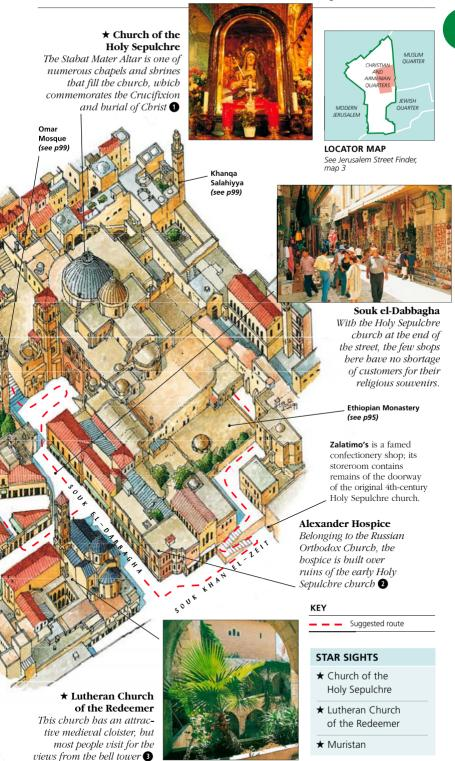
The most visited part of the Old City, the Christian Quarter is a head-on collision between commerce and spirituality. At its heart is the Church of the Holy Sepulchre, the most sacred of all Christian sites. It is surrounded by such a clutter of churches and hospices that all one can see of its exterior are not entrance facade. The nearby streets are filled.

the domes and entrance façade. The nearby streets are filled with shops and stalls that thrive on the pilgrim trade. Respite from the crowds can be found in the cafés of Muristan Road.



The Christian Quarter, centred on the Holy Sepulchre





Church of the Holy Sepulchre •

Built around what is believed to be the site of Christ's Crucifixion, burial and Resurrection, this complex church is the most important in Christendom. The first basilica here was built by Roman emperor Constantine between AD 326 and 335 at the suggestion of his mother, St Helena. It was rebuilt on a smaller scale by Byzantine emperor Constantine Monomachus in the 1040s following its destruction by Fatimid sultan Hakim in 1009, but was much enlarged again by the Crusaders between 1114 and 1170. A disastrous fire in 1808 and an earthquake in 1927 necessitated extensive repairs.



The mosaic of roofs and domes of the Church of the Holy Sepulchre

the 1808 fire, is the most majestic part of the church.


The Rotunda, heavily rebuilt after



★ Christ's Tomb

For Christians, this is the most sacred site of all. Inside the 1810 monument, a marble slab covers the rock on which Christ's body is believed to have been laid.

The Crusader bell tower was reduced by two storeys in 1719.



Stone of Unction

This is where the anointing and wrapping of Christ's body after his death has been commemorated since medieval times. The present stone dates from 1810.



Chapel of / the Franks

The main entrance is early 12th century. The right-hand door was blocked up late in the same century.

Courtyard

The main entrance courtyard is flanked by chapels. The disused steps opposite the bell tower once led to the Chapel of the Franks, the Crusaders' ceremonial entrance to Golgotha.

THE HOLY FIRE

On the Saturday of Orthodox Easter, all the church's lamps are put out and the faithful stand in the dark, a symbol of the darkness at the Crucifixion. A candle is lit at Christ's Tomb, then another and another, until the entire basilica and courtyard are ablaze with light to symbolize the Resurrection. Legend says the fire comes from heaven.



The Easter ceremony of the Holy Fire

VISITORS' CHECKLIST

Entrance from Souk el-Dabbagha.

Map 3 C3. Tel (02) 627 3314.

summer: 5am-9pm daily;
winter: 4am-7pm daily.




The Seven Arches of the Virgin are the remains of an 11th-century colonnaded courtyard.

Catholikon Dome

Rebuilt after the 1927 earthquake and decorated with an image of Christ, this dome covers the central nave of the Crusader church. This part of the building is now used for Greek Orthodox services

The Centre of the World, according to ancient map-makers (see p40), is marked here by a stone basin.



★ Golgotha
Through the glass around
the Greek Orthodox altar
can be seen the outcrop of
rock venerated as the site
of the Crucifixion.

Chapel of Adam (see p94)

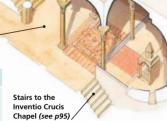
Rock of Golgotha (see p94)

The Chapel of St Helena is now dedicated to St Gregory the

Illuminator, patron of the Armenians.

STAR FEATURES

- ★ Christ's Tomb
- ★ Golgotha



Ethiopian MonasteryA cluster of small

buildings on the roof of the Chapel of St Helena is inhabited by a community of Ethiopian monks.

Exploring the Church of the Holy Sepulchre



Chapel door, main courtvard


The reconstructions and additions that have shaped this church over the centuries make it a complex building to explore. Its division into chapels and spaces allotted to six different denominations adds a further sense of confusion. The interior is dimly lit, and queues often form at Christ's Tomb, so that the time each person can spend inside the shrine may be limited to just a few minutes. Nonetheless, the

experience of standing on Christianity's most hallowed ground inspires many visitors with a deep sense of awe. show that the site lay outside the city walls until new ones encompassed it in AD 43; that in the early 1st century it was a disused quarry in which an area of cracked rock had been left untouched; and that rockhewn tombs were in use here in the 1st centuries BC and AD. This all tallies with Gospel accounts of the Crucifixion.




Immediately beneath the Greek Orthodox chapel on Golgotha, this chapel is built against the Rock of Golgotha. It is the medieval replacement of a previous Chapel of Adam that was part of Constantine's 4th-century basilica. It was so called because tradition told that Christ was crucified over the burial place of Adam's skull – a tradition first recorded by the Alexandrian theologian Origen (c.AD 185–245).

The crack in the Rock of Golgotha, clearly visible in the apse, is held by believers to have been caused by the earth-quake that followed Christ's death (Matthew 27: 51).



11th-century apse, Chapel of Adam, built against the Rock of Golgotha



The Greek, Stabat Mater and Roman Catholic altars on Golgotha

GOLGOTHA

Just inside the church's main entrance, on the right, two staircases lead up to Golgotha, which in Hebrew means "Place of the Skull" and was translated into Latin as Calvary. The space here is divided into two chapels. On the left is the Greek Orthodox chapel, with its altar placed directly over the rocky outcrop on which the cross of Christ's Crucifixion is believed to have stood. The softer surrounding rock was quarried away when the church was built and the remaining, fissured, so-called Rock of Golgotha can now be seen through the protective glass around the altar. It can be touched through a hole in the floor under the altar. The 12th Station of the Cross (see p30) is commemorated here.

To the right is the Roman Catholic chapel, containing the 10th and 11th Stations of the Cross. The silver and bronze altar was given by Ferdinand de Medici in 1588. The 1937 mosaics encircle a Crusader-era medallion of the Ascension on the ceiling. The window looks into the Chapel of the Franks (see p92).

Between these altars is the Altar of the Stabat Mater, commemorating Mary's sorrow as she stood at the foot of the cross. It marks the 13th Station of the Cross. The wooden bust of the Virgin is 18th century.

Archaeological evidence that the church rests on a possible site of the Crucifixion is scant, but positive. Excavations

THE STATUS QUO

Fierce disputes, lasting centuries, between Christian creeds (see p100) over ownership of the church were largely resolved by an Ottoman decree issued in 1852. Still in force and known as the Status Quo, it divides custody among Armenians, Greeks, Copts, Roman Catholics, Ethiopians and Syrians. Some

oman Catholics, Ethiopians and Syrians. Some areas are administered communally. Every day, the church is unlocked by a Muslim keyholder acting as a "neutral" intermediary. This ceremonial task has been performed by a member of the same family for several generations.

Coptic priest in ceremonial vestments

CHRIST'S TOMR

The present-day shrine around the tomb of Christ was built in 1809-10, after the severe fire of 1808. It replaced one dating from 1555, commissioned by the Franciscan frian Bonifació da Ragusa, Before that there had been a succession of shrines replacing the original 4th-century one destroved by the sultan Hakim in 1009. Constantine's builders had dug away the hillside to leave the presumed rock-hewn tomb of Christ isolated and with enough room to build a church around it. They had also had to clear the remains of an AD 135 Hadrianic temple from the site as well as the material with which an old quarry had been filled to provide the temple's foundations. In so doing, the Rock of Golgotha was also found.

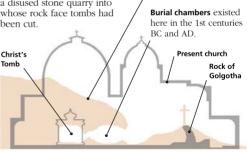
Today the shrine, owned by the Greek, Armenian, Coptic, and Roman Catholic communities, contains two chapels. The outer Chapel of the Angel has a low pilaster incorporating a piece of the stone said to have been rolled from the mouth of Christ's Tomb by angels. It serves as a Greek Orthodox altar. A low door leads to the tiny inner Chapel of the Holy Sepulchre with the 14th Station of the Cross. A marble slab covers the place where Christ's body was supposedly laid. The slab was installed here in the 1555 reconstruction and purposely cracked to deter Ottoman looters



People queuing to enter the shrine containing Christ's Tomb in the church's Rotunda

SITE OF CHRIST'S TOMB

The hillside was duo away in the 4th century In the first century AD, this site to allow a church to be consisted of a small, rocky rise built around the tomb just outside the city walls and a disused stone quarry into whose rock face tombs had boon out



In the Coptic chapel behind the shrine, a piece of polished stone is shown as being part of the tomb itself, but it is granite and not limestone as the tomb here is known to be

ROTUNDA AND SYRIAN CHAPFI

The Rotunda is built in Classical Roman style. The outer back wall (now hidden by interior partitions) survives from the 4thcentury basilica up to a height of 11 m (36 ft). The 11th-century dome was replaced after the 1808 fire and the twostorev colonnade built.

The first two columns on the right, standing with your back to the nave, are replicas of two that survived the fire, but were

> judged unstable. The originals were made in the 11th century from the two halves of a single, gigantic Roman column part either of the 4th-century basilica or of the previous Hadrianic temple.


In the Rotunda's back wall is the Syrian Chapel. It contains Jewish rock tombs (c.100 BC-AD 100), marking the limit to which the hillside was dug away when the first church was built.

CHAPELS OF ST HELENA AND THE INVENTIO CRUCIS

From the ambulatory in the Crusader-period apse. now the choir in the Greek Catholikon, steep steps lead down to St Helena's Chapel. The crosses on the walls were carved by pilgrims. Although this crypt

was built by the Crusaders who reused Byzantine columns the side walls are, in fact, foundations of the 4thcentury basilica. More stairs go down to the Inventio Crucis (Finding of the Cross) Chapel, a Helena's Chapel former cistern, in which St Helena is said to

> have found the True Cross. The statue of her is 19th century.





ETHIOPIAN MONASTERY

This simple monastery is approached either through the Coptic chapel in the corner of the courtyard, to the right of the main entrance, or from Souk Khan el-Zeit (see p91), up steps beside Zalatimo's, a famous pastry shop.

It occupies a series of small buildings on the roof of St Helena's Chapel, among the ruins of the former Crusader cloister. The Ethiopians were forced up here in the 17th century, when, unable to pay Ottoman taxes, they lost ownership of their chapels in the main church to the Copts.

Carvings in St





Alexander Hospice 2

Souk el-Dabbagha. Map 3 C3.

Tel (02) 627 4952. Excavations

9am-1pm & 3-5pm Mon-Sat;
ring the bell.

Home to St Alexander's Church, the central place of worship for Jerusalem's Russian Orthodox community, the Alexander Hospice also



Alexander
Hospice doorway

houses some important excavations. When the hospice was founded in 1859, the site was already known to contain ruins of the original church of the Holy Sepulchre, built in AD 335. In 1882.

however, excavations revealed remains of a Herodian city wall. This finally proved that the site of the Holy Sepulchre church was outside the ancient city walls, which added credence to the claim that it was on the true site of Christ's crucifixion (see pp92–7).

Also preserved here are remnants of a colonnaded street and, in the church, part of a triumphal arch from Hadrian's forum, begun in AD 135. The excavations are open to the public, but only parts of the church can be visited.

Lutheran Church of the Redeemer 9

This Neo-Romanesque church was built for the German Kaiser Wilhelm II and completed in 1898. Renewed interest in the Holy Land by Europe during the late 19th century had ushered in a period of restoration and church building, with many nations wanting to establish a religious presence in Jerusalem. The Lutheran Church of the Redeemer was constructed over the remains of the 11thcentury church of St Mary of the Latins, built by wealthy merchants from Amalfi in Italy An even earlier church is thought to have existed on

the site from the 5th century. Many details from the medieval church have been incorporated into the new building, and the entrance way, decorated with the signs of the zodiac and symbols of the months, is largely original. The attractive cloister, which is inside the adjacent Lutheran hospice. has two tiers of galleries and dates from the 13th-14th centuries. Perhaps the most interesting part of the church though is the bell tower. After climbing the 177 steps, visitors are rewarded with some great views over the Old City.



One of the many souvenir shops in

Muristan 4

Muristan Rd. Map 3 C3.

The name Muristan derives from the Persian word for a hospital or hospice for travellers. For centuries the area known as the Muristan. south of the Holy Sepulchre. was the site of just such a hospice for pilgrims from Latin-speaking countries, It was built by Charlemagne in the early 9th century, with permission from the caliph Haroun el-Rashid. Partly destroyed in 1009 by the Fatimid caliph El-Hakim, it was restored later in the 11th century by merchants from Amalfi. They also built three churches here: St Mary Minor for women, St Mary of the Latins for men, and St John the Baptist for the poor.

St John the Baptist still stands today, and was where the Knights of the Hospital of St John (or the Knights Hospitallers) were founded. They were to take over much of the Muristan area as their



The dominating tower of the Lutheran Church of the Redeemer



The fountain square, at the heart of the Muristan

headquarters, later building their own huge hospital to the north of the church. During the Crusades it was reported that there could often be up to 2.000 people under their care here at any one time.

By the 16th century the Muristan had fallen into ruins and Suleyman the Magnificent had its stones used to rebuild Jerusalem's city walls.

Today the Muristan is very different from how it once looked most traces of the original buildings having long since disappeared. It is now characterized by its quiet lanes and attractive pink-stone buildings. The lanes converge at the ornate fountain in the main square - site of the original hospice. The surrounding streets are packed with small shops selling souvenirs, handicrafts and antiques. Along the nearby Muristan Road you will also find a number of outdoor cafés where you can sit and absorb the atmosphere.



The distinctive dome of the Church of St John the Baptist

Church of St John the Baptist 6

Christian Quarter Rd. Map 3 C4. to the public.

The silvery dome of the Church of St John the Baptist is clearly visible above the rooftops of the Muristan, but the entrance is harder to spot

among the hordes of people along busy Christian Ouarter Road. A small doorway leads into a courtyard, which in turn gives access to the neighbouring Greek Orthodox monastery and the church proper.

Founded in the 5th century, the Church of St John the Baptist is one of the most ancient churches in Ierusalem, After falling into ruin, it was extensively rebuilt in

the 11th century, and aside from the two bell towers which are a later addition, the modern church is little changed.

In 1099 many Christian knights who were wounded during the siege of Jerusalem were taken care of in this church. After their recovery they decided to dedicate themselves to helping the sick and protecting the pilgrims visiting Jerusalem. Founding the Knights of the Hospital of St John, they later developed into the military order of the Hospitallers and played a key role in the defence of the Holy Land (see pp48-9).

Christian Quarter Road 6

Map 3 B3.

Together with David Street. which runs from Jaffa Gate towards the Muristan Christian Quarter Road is one of the main streets in the Christian Ouarter, Marking off the Muristan zone, it passes by the western side of the Holy Sepulchre, and parallel to Souk Khan el-Zeit. This busy road is lined with shops selling antiques. Palestinian handicrafts (embroidery. leather goods and Hebron glass), and religious articles (icons, carved olive-wood crucifixes and rosaries).

Midway up the road on the right, down an alley signposted for the Holy Sepulchre, a short stairway descends to the modest Omar Mosque with its distinctive square minaret. Its name commemorates the caliph Omar, the person generally credited with saving the Holy Sepulchre from

falling into Muslim control after Jerusalem passed under Muslim dominion in February 638. Asked to go and pray inside the church. which would almost certainly have meant its being converted into

a mosque, he instead prayed on the steps outside, thus allowing the church to remain a Christian site. The sale on Christian Omar mosque was built later, in 1193, by Saladin's son Aphdal

Ali, beside the old Hospital of the Knights of St John.

Glassware on

Ouarter Road

The unassuming Khanga Salahiyya is at the top of Christian Quarter Road. Built by Saladin between 1187 and 1189 as a monastery for Sufi mystics, it is on the site of the old Crusader Patriarchate of Jerusalem. Its ornate entrance way may be as close as you are allowed, however, as it is not open to non-Muslims. Along the north side of the mosque is El-Khanga Street. This attractive, old, stepped street is lined with interesting shops, and runs up one of the Old City's many hills.

Museum of the Greek Orthodox Patriarchate

Tucked away in the back alleys of the Christian Quarter, this museum houses a collection of ecclesiastical items that includes icons, embroidered vestments, mitres, chalices and filigree objects. It also has a fine array of archaeological finds. Of most interest are two white-stone sarcophagi found at the end of the 19th century in a tomb near the present-day King David Hotel. They are considered to belong to the family of Herod the Great (see p120). and are covered in wonderfully elaborate floral decoration. which represents some of the finest Herodian-era funerary art ever found. The museum also displays Crusader objects. including a 12th-century carved capital from Nazareth, and artifacts found in the tomb of Baldwin I (king of Ierusalem. 1100-18) in the Church of the Holy Sepulchre.

Among a collection of historical firmans (imperial edicts), is one that purports to have been issued by the caliph


Omar in AD 638, granting the Greek Orthodox Church custody Jerusalem's holy places.

The nearby Greek
Catholic Patriarchate,
on the street of the
same name that leads
towards Jaffa Gate,
has a small museum
containing a collection of religious vestments

and liturgical objects. **Jaffa Gate 3**

Map 3 B4. 🚃 1, 13, 20.

This is the busiest of the seven Old City gates. It is the main gate for traffic and pedestrians coming from modern West Jerusalem. Despite the gate's



Jaffa Gate, the main way into the Old City from West Jerusalem



Codex from the Greek Patriarchate Museum

great size, the entrance tunnel is narrow; it is also L-shaped – both measures meant to slow attackers. It was constructed during the reign of Suleyman the Magnificent – an exact date of 1538 is given in a dedica-

tion within the arch on the outside of the gate. The breach in the wall through which cars now pass was made in 1898, in order to allow the visiting Kaiser Wilhelm II of Germany to enter the city in his carriage.

Immediately inside the gate, set into the wall behind some railings on the left, are two graves. Tour guides like to tell how these belong to Suleyman's architects, executed because they failed to incorporate Mount Zion within the city walls. An alternative legend has it that they were killed to prevent them ever building such grand walls for anyone else. In fact, they are the graves of a prominent citizen and his wife.

Jaffa Gate is one of the places where visitors can access the ramparts to walk along the city walls (see pp142–3). To the Arabs this gate is known as Bab el-Khalil, from the Arabic name for Hebron (El-Khalil). The old road to the town started here.

EASTERN CHRISTIANITY AND THE PATRIARCHATES



Jerusalem's Greek Orthodox Patriarch

There are no fewer than 17 churches represented in Jerusalem, a result of a great many historical schisms. As Christianity spread in the 2nd and 3rd centuries, patriarchates were established in Alexandria, Antioch, Constantinople, Jerusalem and Rome. Their heads, the patriarchs, claimed lineage from the Apostles, which gave them the authority to pronounce on correct doctrine. The first major schism came when the Council of Chalcedon (AD 451) proclaimed the dual "divine and human" nature of Christ, and in so doing estranged the Armenian, Ethiopian,

Coptic and Syrian churches from the Roman Catholic and mainstream Orthodoxy. Eastern and Western Christianity split in 1054, when the Eastern churches refused

to acknowledge the primacy of the Pope and the Roman church. Today there are four patriarchs (a position akin to that of an archbishop) resident in Jerusalem: those of the Greek Orthodox, Armenian, Greek Catholic and Latin (Roman Catholic) churches. The Ethiopians and Copts have a building called a patriarchate, but without the figure of the patriarch.



Syrian Orthodox priest



Armenian priest



Omar ibn el-Khattab Square, just inside Jaffa Gate

The Citadel

See pp102-5

Omar ibn el-Khattab Square **©**

Map 3 B4.

Not so much a square as a widening of the road as it passes around the Citadel, this area just inside Jaffa Gate is a focal point of Old City life. Arab boys selling street food solicit black-garbed Orthodox Jews heading for the Western Wall, and priests in cassocks pose for the cameras of the tourist groups, who pick up their tour guides here.

The square takes its name from the caliph Omar, who captured Jerusalem for Islam in AD 638. The Muslim name is misleading, as most of the property around the square is owned by the Greek Orthodox Patriarchate. In the late 19th century, the patriarchate built the hotels and shops on the north side, including the Neo-Classical Imperial Hotel. These days the hotel suffers badly from neglect and has appeal only for those who value atmosphere over comfort.

At a street junction behind the hotel is a **Roman column**, erected around AD 200 in honour of the prefect of Judaea and commander of the 10th Legion. This was one of the legions that participated in the recapture of Jerusalem in AD 70 (see p43), and was

subsequently quartered in the city. The column now supports a street light.

Several cafés with pavement tables fringe the east side of the square. Next to the cafés is the Christian Information Centre, and, opposite the entrance to the Citadel, the Anglican Christ Church compound. Its Neo-Gothic church (1849) was the first Protestant building in the Holy Land.

A Walk on the Roofs **©**

Map 3 C4.

At the corner of St Mark's Road and Khabad Street, in an area where the Jewish, Christian and Muslim Quarters all overlap, an iron staircase leads up to the Old City rooftops. From here it is possible to walk above the central souk area, peering down through ventilation grilles to the

bustling street below. It is possible to walk for some distance, between satellite dishes and dividing walls. There is even a ramshackle children's playground up here. Locals use the rooftons as a short cut: for visitors the appeal is in the unusual views the terrace affords of the Church of the Holy Sepulchre and Dome of the Rock. It is also worth coming up here in the evening to see the rooftop skyline thrown into silhouette by moonlight. A second set of stairs leads down past a veshiva (Jewish religious school) onto El-Saraya Street in the Muslim Ouarter.

St Mark's Church @

5 Ararat Street. **Map** 3 C4. *Tel* (02) 628 3304. 8am–5pm (winter: 4pm) daily.

This small church is the centre of the Syrian Orthodox community in Jerusalem. It is a place rich in biblical associations, albeit of suspect authenticity. According to tradition the church was built on the site of the house of Mary, mother of St Mark the Evangelist, A stone font in the church is supposedly that in which the Virgin Mary was baptized, and the church also has a painting on parchment of the Virgin and Child that is often attributed to St Luke Of course, historians identify it as dating from a much later period. Some scholars do believe, however, that a small cellar room here was the true site of the Last Supper, not Mount Zion (see p117).



Orthodox Jews cross the rooftops of the Old City

The mosque was built

above a Crusader hall.

by the Mamelukes

The Citadel

Ruined arch in

the courtyard

most likely site of

Christ's trial and

condemnation.

Now occupied by the Tower of David Museum of the History of Jerusalem (*see p104*), the Citadel is an imposing bastion just inside the city wall. The present-day structure dates principally from the 14th century and includes additions made in 1532 by Suleyman the Magnificent. However,

View of the Citadel and the Dome of the Rock behind, from the New City

The Hasmonean city

wall (2nd century

BC) is one of the

oldest finds. Part of

seen in the Jewish Ouarter (see p83).

the same wall can be

excavations have revealed remains dating back to the 2nd century BC, and indicate that there was a fortress here from Herodian times. This supports the view that this is the

Base of

an early

Islamic



Tower of David

The Citadel is also called the Tower of David. The misnomer dates back to Byzantine confusion over the geographical layout of the city. Today it is also applied to this minaret, added in 1655. The entrance was built with an L-shaped hallway to impede the progress of attackers.

Triple-arched Gateway

Open-air

mosaue

This ornamental gate was built in the 16th century. It was on the steps in front that General Allenby accepted the city's surrender in 1917 (see p52).



★ Ramparts

The crenellated walls have the same outline as in Crusader times, but date largely from the 14th century. It is possible to walk almost the whole circuit, taking in views of the city in all directions.

VISITORS' CHECKLIST

Jaffa Gate. Map 3 B4.

Tel (02) 626 5333. 10am-4pm Sun, Thu & Sat; 10am-2pm
Fri; call in advance during hols.

An 1873 model

of Jerusalem is on display in an underground cistern. **The courtyard** within the Citadel has archaeological remains from almost every era from the 2nd century BC to the 12th century AD.

Entrance to café



Herod the Great built a buge defensive tower here, naming it after his brother Phasael. It was demolished by Hadrian in AD 135 and partly rebuilt in the 14th century. The top offers spectacular views of the Old City.

Traces of the

Byzantine city
wall can be seen
at the base of this
section of wall.

The massive blocks at the base of Phasael's Tower are part of the original Herodian structure. This section is solid all the way through.

Mameluke Cupola

This small cupola and the hexagonal room beneath are part of the Mameluke rebuilding that took place around 1310. The tour of the museum starts on this rooftop.

STAR FEATURES

- ★ Phasael's Tower
- ★ Ramparts

Moat

Exploring the Citadel



Statue of a Crusader

There is a lot to see in the Citadel's Tower of David Museum. To help the visitor, there are three well-signposted routes: the Observation Route runs along the ramparts for the best panoramic views of the city, both Old and New; the Excavation Route concentrates on the archaeological remains in the courtyard; and the Exhibition Route takes visitors through a series of rooms tracing the history of the city. This takes

Crusader tracing the history of the city. This takes the form of displays, dioramas and models, rather than a collection of historical artifacts. Visitors can join a free English tour of the route departing at 11am Sunday to Friday, and lasting one and a half hours.

PHASAEL'S TOWER

The Exhibition Route begins in Phasael's Tower with a short, animated film, From here exit to the roof of the octagonal entrance chamber where there is the first in a series of models placed throughout the museum that depict Jerusalem at various stages during its history. This one shows the topography of the site before the founding of the city. If you then ascend Phasael's Tower, you can see the pattern of hills and valleys for yourself.

THE CANAANITES AND THE FIRST TEMPLE

Heading clockwise from Phasael's Tower, the first two sections deal with the origins of Jerusalem, covering the period from 3150 to 587 BC, the year the First Temple was destroyed. The Canaanite era is explained in three display boards outside the East


Tower, while the First Temple-era exhibits are inside the tower. These include a model of a 19th-century BC Egyptian statuette bearing the first written reference to Jerusalem. There is also a model of the 10thcentury City of David, prior to the building of the Temple, a hologram of the Temple itself, and an informative animation showing how the ancient city's water system worked. The latter is very useful for anyone who intends visiting Hezekiah's Tunnel and the Pool of Siloam (see p115).



The next series of rooms, in a lower level of the East Tower, traces the return of the Jews



Phasael's Tower (left) seen across the Citadel's courtyard



Three-dimensional representation of the Second Temple

to Jerusalem from exile in Babylon – illustrated in the form of copies of Persian friezes from the British Museum – and also the period of rule of

the Roman and Byzantine empires. One room features a three-dimensional portrait of the Second Temple, which is worth studying closely by anyone who intends visiting the Ophel Archaeological Park (see titl86-7). There is also an illustration of the three Herodian towers - one of these forms the

Verrochio's statue
of David

Tower visited at
the start of this
route. The destruction of the

regree the destruction of the Temple is represented by a reproduction of a frieze from the Arch of Titus, erected in Rome in AD 81 to celebrate the triumph over the Jews 11 years earlier. It shows Roman soldiers carrying off Jewish treasures.

Between here and the next exhibition room is a bronze copy of Verrochio's *David*, a Renaissance sculpture of the young king for whom the museum is named. David, in fact, had nothing to with the Citadel or the tower that bears his name (*see p102*), as the fortress dates from the time of Herod, a thousand years after the time of David. The statue was a gift to Jerusalem from the city of Florence.

A small room in the Southeast Tower deals with the creation of Aelia Capitolina, the Roman city, built on the ruins of Second Temple-era Jerusalem. The room has floors based on mosaics from Hadrian's Villa in Rome and the St Martyrius Monastery near Jerusalem. There is also a splendid model. 1.5 m (5 ft) long. of the Church of the Holy Sepulchre as it is thought to have looked when it was first built in the 4th century, on the orders of Helena, mother of the Emperor Constantine.



The prayer niche and pulpit in the Citadel's former mosque

EARLY ISLAM AND THE CRUSADES

Appropriately enough, the early Islamic exhibits are housed in the Citadel's former mosque. This is the most striking room in the whole Citadel complex. with a still intact mibrab (niche indicating the direction of Mecca) and minbar (pulpit). At the centre of the room is a large, detailed, sectioned model of the Dome of the Rock. The model apparently took two years to construct. A pewter

model at the centre of



The sabil of Suleyman in a finely detailed model in the Ottoman room

the room shows that by this time the Old City had taken on the form in which it appears today. There is also a model of the Crusader Church of St Anne's and lifesize statues of the Western knights, as well as a brightly coloured diorama depicting the famed conqueror of the Crusaders, Saladin (Salah ed-Din in Arabic), in his tent outside the city walls.

THE MAMELUKES AND OTTOMANS

The final exhibition rooms are housed in the large, northwest tower. The Mamelukes (1260-1516), a dynasty of former slaves who ruled from Egypt, endowed Jerusalem with some of its most distinctive and beautiful buildings. Their contribution is represented by drawings and a scale reconstruction of

a street of distinctive striped-stone (ablaq) architecture. You can see similar examples today at Lady Tunshuq's Palace in the Old City (see p65). Illustrating Ottoman

Jerusalem is a large-scale model of a fountain (sabil) erected by Suleyman the Magnificent – the real thing survives today on Chain Street in the

Muslim Quarter.

Members of

Saladin's retinue


END OF THE OTTOMANS AND THE BRITISH MANDATE

This last room is a brief race through the last century and a quarter of the city's history. The story it tells is of the mass influx of Christian pilgrims and Jewish immigrants who began to settle for the first time outside the security of the walls of the Old City and, in doing so. established what is now the modern city of Jerusalem. In addition to the photos and illustrations is some rare 1896 Lumière Brothers footage of the Ierusalem-Iaffa railway.

The chronological sequence ends in a separate hall with a vast and superb model of Jerusalem as it was at the time, made by a Hungarian artist in 1873. It was exhibited throughout Europe before going into storage and being forgotten for a century until its rediscovery and removal here in the early 1980s.



Detail of the enormous model of Jerusalem constructed in 1873



Wrought-iron gate framing the ornate main entrance to St James's Cathedral

St James's Cathedral **®**

Armenian Patriarchate Rd. **Map** 3 B5. **Tel** (02) 628 2331. 6:30–7:30am & 3–3:40pm Sun–Fri. 6:30–9:30 am Sat.

The Armenian Cathedral is one of the most beautiful of all Jerusalem's sacred buildings. It was originally constructed in the 11th and 12th centuries over the reputed tomb of St James the Great, the Apostle, killed by Herod Agrippa I (AD 37–44). Many alterations and additions have since been made, most notably in the 18th century, when much of the existing decoration was added.

Entrance to the cathedral is via a small courtyard with a 19th-century fountain. On the western wall of the courtyard are inscriptions in Armenian, one of which dates from

1151. Hanging in the vaulted porch are wooden bars. Each afternoon a priest strikes these with a wooden mallet known as a *nakus*, to signal the start of the service.

The cathedral interior is enchanting. It is only dimly illuminated by a

forest of oil lamps hung from the ceiling. There are no seats; instead the floors are

17th-century jug, Mardigian Museum thickly laid with Oriental rugs. Four great square piers divide the main space into three aisles. These piers, along with the walls are covered in blueand-white tiles with floral and abstract patterns. In the anses at the end of each of the three aisles are altars, separated from the rest of the church by the iconostasis screen. Two thrones stand in the choir: the one nearest the pier is said to be that of St James

the Less, traditionally held to have been a step-brother of Christ and the first bishop of Jerusalem. It is used only once a year, in early January, on the occasion of his feast day. The other throne is the one normally used by the patriarch.

The cathedral contains many small shrines and chapels. The third on the left as you enter is the most important: it supposedly holds the head of St James the Great. Off to the right, the Etchmiadzin Chapel has some beautiful tiling.

Mardigian Museum @

Armenian Patriarchate Rd. **Map** 3 B5. **Tel** (02) 628 2331. 10am-4:30pm Mon-Sat.

Dating from 1863, this was originally the seminary of the nearby Armenian patri-

archate. It is now a museum dedicated to the history and culture of the Armenian people. The building is attractive, with a long central courtyard flanked by porticoes. The oldest finds in the collection are fragments of 1st-century frescoes from the

courtyard of the socalled House of Caiaphas on Mount Zion, and remains from Byzantine-period Armenian churches unearthed near Damascus Gate. The pride of the museum is its collection of early manuscripts. In addition, there are also a great many liturgical objects, many of which were donated to St James's Cathedral by Armenian pilgrims. There are also examples of the pottery for which the Armenians have always been famous.

Other interesting objects are examples of the first books printed in the first print shop in Jerusalem, which has been active since 1833 inside the Armenian monastery.



Battle-scarred Zion Gate

Zion Gate 6

Map 3 C5.

Zion Gate was constructed by Suleyman the Magnificent's engineers (see p105) in 1540. It allowed direct access from the city to the holy sites on Mount Zion. Fighting was particularly fierce here in 1948, when Israeli soldiers were desperate to breach the walls to relieve the Jewish Quarter inside, under siege by the Jordanians. The outside of the gate is terribly pockmarked by bulletholes. A short distance to the west of the gate there is conspicuous damage to the base of the wall where soldiers tried to blast their way through with explosives.

In Arabic, the gate is known as Bab el-Nabi Daud (Gate of the Prophet David), because of its proximity to the place traditionally known as King David's Tomb (see p117).

The Armenians in Jerusalem

The kingdom of Armenia was the first country to make Christianity the state religion, when in AD 301 its king was converted. Armenian pilgrims began to visit the Holy City soon after. In the 12th century they purchased St James's Cathedral from the Georgians, and this became the focal point of their community in Jerusalem.

The Armenian Quarter grew to its current size in the 17th and 18th centuries, during the rule of the Turks. In the early 20th century Armenian numbers were



Detail from an Armenian carpet

swollen by refugees who had fled from the 1915 persecution in Turkey, a terrible genocide in which some one and a half million Armenians were exterminated. But from a peak of around 16,000 in 1948, the Armenian population of Jerusalem has since dwindled to less than 2,000, largely due to emigration. After the 1967 war,

the Jews also started to encroach into the area, and the fear now is that other than in name, the Armenian Quarter may one day disappear altogether.



Tiling adorns the interior of St James's Cathedral. The tiles were made in the early 18th century in Kütahya, a town around 125 km (75 miles) southeast of Constantinople, and renowned as the foremost Armenian ceramic centre in the

Ottoman Empire.



The Armenian Church is one of the three major guardians of the Christian places in the Holy Land. Among the sites they have at least partial jurisdiction over are the Church of the Holy Sepulchre, the Tomb of the Virgin Mary at the foot of the Mount of Olives, the Church of the Nativity in Betblehem and, of course, St James's Cathedral (above).




Mosaics represent the finest legacy of ancient Armenian art. This 5th- or 6th-century example was unearthed just outside Damascus Gate.



Armenian-language manuscripts, such as this 13th-century example, are beld in huge numbers at the Gulbenkian Library, next to St James's Cathedral.

Giant pots for wine or oil, dating from around 1700, are displayed at the Mardigian Museum.





THE MOUNT OF OLIVES AND MOUNT ZION

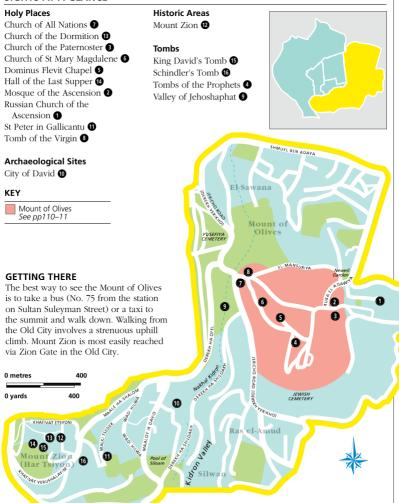
he Mount of Olives is the hill that rises to the east of the Old City. Its slopes have been used as a place of burial since the 3rd millennium BC The hill is also dotted with sites connected with the last days of Iesus Christ, but the highlight for many visitors is the superb view of the Old City from the summit. Between the city

walls and the hill is the Valley of Iehoshaphat, with several tombs from the 1st and 2nd centuries BC

At the southern end of the



SIGHTS AT A GLANCE



The Cave of

Gethsemane is

the traditional site of Christ's betrayal by Judas.

Garden of

The Mount of Olives



Mosaic, Dominus Flevit Chapel

Rising on the eastern side of Jerusalem, the Mount of Olives offers magnificent views of the Dome of the Rock and the Old City. Now best known as the scene of Christ's Agony and betrayal in the Garden of Gethsemane and his Ascension into Heaven, this prominent hill has always been a holy place to the inhabitants

of the city. The Jebusites dug tombs here as early as 2400 BC, as later did Jews, Christians and Muslims. To take in all the sights it is wisest to start at the top, near the Mosque of the Ascension, and walk downhill to the Tomb of the Virgin. The Old City views are best in the morning.



Dominus Flevit Chapel
The chapel's west window
frames a breathtaking
view of the Old City 5



★ Tomb of the Virgin

An impressive flight of Crusader steps leads into the cruciform underground church. Tradition says this is where the Virgin Mary was laid to rest (§)



★ Church of All Nations


Mosaics, predominantly in blues and greens, decorate the 12 domes of this church, built in 1924 with donations from many countries **1**


STAR SIGHTS

- ★ Tomb of the Virgin
- ★ Church of All Nations
- ★ Church of the Paternoster

Church of St Mary Magdalene This Russian Orthodox Church, with typically Muscovite gilded onion domes, was built by Tsar Alexander III memory of his mother, whose patron saint was Mary Magdalene

Jericho Road





Jewish Cemeteries

Many Jews wish to be buried on the Mount of Olives so as to be close to the Valley of Jehoshaphat, where it is said mankind will be resurrected on the Day of Judgment.



Church of the Ascension's bell tower in the quiet convent gardens

Russian Church of the Ascension •

Off Ruba el-Adawiya St, Mount of Olives. **Map** 2 F3. *Tel* (02) 628 4373.

9am-noon Tue & Thu.

This is the church of a still active Russian Orthodox convent built between 1870 and 1887. The bell tower, a prominent landmark on the Mount of Olives, was built tall enough to allow pilgrims too infirm to walk to the River Jordan to see it from afar. The 8-tonne bell was hauled from Jaffa by Russian pilgrims.

Two Armenian mosaics were found during construction. A small museum was built over the most beautiful, which is fragmentary and dates from the 5th century AD; the other, complete and of slightly later date, is in the Chapel of the Head of John the Baptist, inside the church. An iron cage on the floor shows where John's head was supposedly found.

Mosque of the Ascension 2

Off Ruba el-Adawiya St, Mount of Olives. **Map** 2 F3. daily (if closed, ring bell).

Poemenia, a Christian noblewoman, built the first chapel here around AD 380 to commemorate Christ's Ascension. It had three concentric porticoes around an uncovered space, where the dust miracu-

lously formed the image of Christ's footprints. The Crusaders rebuilt the chapel as an octagon and the column bases of a surrounding Crusader portico are still visible outside. By this time, the footprints, now set in stone, were venerated here and the right imprint remains to this day. The capitals were carved in the 1140s and the two depicting animals and leaves are particularly beautiful.

The chapel became a Muslim shrine after Saladin's conquest in 1187. In 1200 it was roofed with a dome, the arches were walled in, a mihrab added and a surrounding wall built. The outer wall today is largely rebuilt. The adjacent minaret and mosque are 17th century.

The underground tomb near the entrance is venerated by Jews as belonging to the Old Testament prophetess Huldah, by Christians as St Pelagia's and by Muslims as that of the holy woman Rabia el-Adawiya.

Church of the Paternoster **3**

Mount of Olives. **Map** 2 F4. **Tel** (02) 626 4904. 8:30am-noon & 2:30-4:30pm Mon-Sat.

This church stands next to the partly restored ruins of one commissioned by the Emperor Constantine, who sent his mother, St Helena, to supervise construction in



Site of Christ's footprint in the Mosque of the Ascension

AD 326. Called Eleona (elaion in Greek meaning "of olives"), it was sited above a grotto where the Ascension was commemorated. By Crusader times, the church had been rebuilt three times and the grotto was known as the place where Christ had taught the Disciples the Paternoster (meaning "Our Father"), or Lord's Prayer.

The present church and a Carmelite monastery were built close by between 1868 and 1872 by the French Princesse de la Tour d'Auvergne. Excavations of the Byzantine church in 1910–11 unearthed a marble plaque engraved in Latin with the Paternoster. In 1920, the grotto was restored, but plans to reconstruct the Byzantine church were never realized through lack of funds.

Today, the 19th-century church and its cloister are famous for the tiled panels inscribed with the Paternoster in more than 60 languages.



Panels inscribed with the Lord's Prayer, Church of the Paternoster


Mount of Olives. **Map** 2 F4.

The southwestern slope of the Mount of Olives, facing the Kidron Valley (also known along this stretch as the Valley of Jehoshaphat - see p115), is densely occupied by Jewish cemeteries. At the top of the slope, an unusual, fan-shaped catacomb containing kokhim (oven-shaped) graves is held by Christian and Jewish tradition to enclose the tombs of the 5th-century BC prophets Haggai, Malachi and Zechariah. The graves actually date from the 1st century AD and were reused in the 4th or 5th

Dominus Flevit Chapel **6**

Mount of Olives. **Map** 2 F4. **Tel** (02) 626 6450. 59. 8am–5pm daily.

Its name meaning "The Lord Wept", this chapel stands where medieval pilgrims identified a rock as the one on which Iesus sat when he went over the fate of Jerusalem. The chapel was designed in the shape of a teardrop by Italian architect Antonio Barluzzi and built in 1955 over a 7th-century chapel. Part of the original apse is preserved in the new one. The view of the Dome of the Rock from the altar window is justly famous. A mosaic floor preserved in situ outside is from a 5th-century monastery. The graves on view nearby



Russian Church of St Mary Magdalene, built in Muscovite style

show the types found in the 1950s in a vast cemetery here, in use periodically from 1600 BC to AD 70. Also on show are some carved stone ossuaries.

Church of St Mary Magdalene •

Mount of Olives. **Map** 2 E3. **Tel** (02) 628 4371. **99**. 10am-noon Tue. Thu & Sat.

In 1885, Tsar Alexander III had this Russian Orthodox church built in memory of his mother, Maria Alexandrovna. It is pleasantly set among trees, and the seven gilded onion domes are among the most striking features of Jerusalem's skyline when viewed from the Old City. The domes and other architectural and decorative features are in 16th–17th-century Muscovite style.

113

The church was consecrated in 1888 by Grand Duke Sergei Alexandrovich (Tsar Alexander III's brother) and his wife, Grand Duchess Elizabeth Feodorovna. In 1920, after her murder during the Russian Revolution, her remains were brought here for burial.

THE RUSSIANS IN JERUSALEM

Russia's Christians belong to the Eastern Orthodox church, the centre of which was once Constantinople. In the 19th century, when the European powers were competing to stake their claims on pieces of the crumbling Ottoman Empire, the Russians thus presented themselves as the successors to the Byzantine Empire and the true "defenders of Christianity and the Holy Places". At this time some 200,000

Russian pilgrims were

visiting Jerusalem each year. The Russian government purchased land on a grand scale, notably on the Mount of Olives and just west of the Old City, where they built

of the Old City, where they built a great cathedral, a consulate, a hospital and several hospices, all enclosed in a walled compound (see p124). In World War I Britain captured

Jerusalem and confiscated all Russian property as "enemy institutions". Although some White (Tsarist) Russians did remain after the war.



Russian Orthodox nuns embroidering vestments, Church of the Ascension



Mosaic-decorated, vaulted ceiling in the Church of All Nations

Church of All Nations •

Jericho Rd. **Map** 2 E3. **Tel** (02) 626 6444. 99. 8am-noon & 2:30-5pm (summer: 6pm) daily.

The Church of All Nations is also known as the Church of the Agony because it is built over the rock in the Garden of Gethsemane on which it is believed Christ prayed the night before he was arrested.

The 4th-century church built here was destroyed in an earthquake in 747. The Crusaders built a new one, aligned differently to cover three outcrops of rock, recalling Christ's three prayers during the night. It was

After excavation of the site in the early 20th century, the present church was designed by Antonio Barluzzi (see p113) and built in 1924 with financial contributions from 12 nations hence the church's name and its 12 domes decorated with national coats of arms. In the centre of the nave is the rock of the Byzantine church surrounded by a wrought-iron crown of thorns. The mosaic in the apse represents Christ's agony, while others depicting his arrest and Judas's kiss are at the sides. The plan of the Byzantine church is traced in black marble on the floor, and sections of Byzantine mosaic pavement can also be seen.


Outside, the gilded mosaic scene decorating the pediment also depicts the Agony. Next to the church is the surviving part of the Garden of Gethsemane with its centuries-old olive trees.

Tomb of the Virgin **3**

Jericho Rd. Map 2 E3. Tel (02) 628 4054. 99. 8am-noon & 2:30-5pm daily. Cave of Gethsemane 8:30am-noon & 2:30-5pm (winter: 3:30pm) daily.

Believed to be where the Disciples entombed the Virgin Mary, this underground sanctuary in the Valley of

Jehoshaphat is



The Church of All Nations in the Garden of Gethsemane

places in Jerusalem. The façade, the impressive flight of 47 steps and the royal Christian tombs in side niches half-way down all date from the 12th century. The tomb on the right, going down, was originally the burial place of Queen Melisande of Jerusalem, who died in 1161. Her remains were moved into the crypt in the 14th century and the tomb has been venerated since about that time as that of St Anne and St Joachim. Mary's parents.

The first tomb was cut in the hillside here in the 1st century AD. The cruciform crypt as seen today, much of it cut into solid rock, is Byzantine. By the 5th century, an upper chapel had also been built. This was destroyed by the Persians in 614, rebuilt by the Crusaders,



The 12th-century entrance to the atmospheric Tomb of the Virgin

but again destroyed by Saladin in 1187. He left the crypt, however, largely intact.

The Tomb of Mary stands in the eastern branch of the crypt, which is decorated with icons and sacred ornaments typical of Orthodox Christian tradition. Today, religious services are held here by Greek, Armenian, Coptic and Syrian Christians.

In the southwestern wall beside the Tomb of Mary is a mihrab installed after Saladin's conquest. The place was sanctified by Muslims because, according to the 15th-century scholar Mujir al-Din, Muhammad saw a light over the tomb of his "sister Mary" during his Night Journey to Jerusalem (see p27). In the opposite wall, a 1st-century tomb is evidence of the site's earliest use for burials.

Outside, to the right of the façade, is the **Cave of Gethsemane**, or Cave of the Betrayal, the traditional place of Judas's betrayal. It was once used for oil pressing, but fragments of 4th–5th-century mosaics bear



The Tomb of Bnei Hezir (left) and the pyramid-roofed Tomb of Zechariah in the Valley of Jehoshaphat

witness to its transformation into a place of worship. The stars on the vaults were painted in Crusader times.

Valley of Jehoshaphat 9

Map 2 E3.

The Kidron Valley separates the Old City from the Mount of Olives. Near Gethsemane the valley is also known by its Old Testament name, the Valley of Jehoshaphat (meaning "Yahweh judges", Yahweh being the Hebrew name for God), where it was believed the dead would be resurrected on the Day of Judgment (Joel 3: 1–17). For this reason, the valley sides are densely covered with Christian, Jewish and Muslim cemeteries.

At the southern end are several Jewish rock-hewn tombs of the 1st and 2nd centuries BC. Four are particularly fine. Absalom's Tomb, like an inverted funnel, was ascribed in medieval times to King David's rebellious son, Absalom. The so-called Tomb of Jehoshaphat (the 9th-century BC King of Judah) behind it has a carved frieze above the doorway.

The pyramid-topped Tomb of Zechariah is actually the above-ground monument of the adjacent Tomb of Bnei Hezir. The latter has a rectangular opening with two Doric columns and was identified by an inscription referring to the "sons of Hezir" a Jewish priestly family

City of David 10

South of the Temple Mount (Haram esh-Sharif) a rocky ridge runs beside the Kidron Valley. Its summit was already settled by the Jebusites, a Canaanite (see p41) people, in the 20th century BC, making this the oldest part of Jerusalem. It was from them that David supposedly took the city for his capital in about 1000 BC (2 Samuel 5: 6–17).

On the site are remains of buildings up to the city's capture by the Babylonians in 586 BC. They include 13th-century BC walls belonging to the Jebusite acropolis, fragments of a palace attributed to David, and houses burnt in the Babylonian attack. About 100 m



tion referring to the "sons of Hezir", a Jewish priestly family. The Pool of Siloam, which stored the City of David's water supply

Warren's Shaft, named after Charles Warren, its 19th-century English discoverer. A sloping tunnel, reached by spiral stairs, leads to the vertical shaft at the bottom of which is a pool fed by the Gihon Spring. The system was built by the Jebusites to ensure a water supply during sieges. Nearby is their 18th-century BC city wall, identified by the large, uncut stone blocks used in its con-

struction. It was sited to bring

the entrance to Warren's Shaft

within the confines of the city.

(330 ft) from the entrance to

the acropolis excavations is

In the 10th century BC a tunnel, later attributed to Solomon, was dug to take water from the Gihon Spring to fields in the Kidron Valley. In the face of Assyrian invasion in about 700 BC, King Hezekiah had a new tunnel built to bring the spring water right into the city, so concealing the source of the supply. Hezekiah's **Tunnel** ran 533 m (1,750 ft) from the spring to a large, new storage pool - the Pool of Siloam - in the south of the city. Not far from the Siloam end an inscription, carved by the engineer, describes the tunnel's construction. The pool is now smaller than it was originally and was rebuilt after the Romans sacked Jerusalem in AD 70 and burnt it "as far as Siloam", as told by contemporary historian Flavius Josephus.

Visitors can wade through the tunnel in thigh-deep water from the Gihon Spring – wear shoes and bring a flashlight.



The beautifully painted interior of St Peter in Gallicantu

St Peter in Gallicantu **a**

Malki Tsedek Rd. **Map** 2 D5. *Tel* (02) 673 4812. 38. 8:30am–5pm Mon–Sat.

Standing to the east of Mount Zion, on the slopes overlooking the City of David (see p115) and the Kidron Valley, this church commemorates the traditional site of St. Peter's reported denial of Christ which fulfilled the prophecy, "Before the cock crow twice. thou shalt deny me thrice (Mark 14: 72). Built in 1931. the church has a modern appearance. In the crypt. however, are ancient caves where, it is said, Christ spent the night before being taken to Pontius Pilate. The remains of some Herodian architecture have been discovered under the church and, in the garden, there still exists part of a Hasmonean stairway, in use in Christ's time, which once connected the city with the Kidron Valley. Mosaics from a previous 5th-6th-century Byzantine church and monastery have also been unearthed.

Mount Zion @

Map 1 C5. 🚃 1, 2.

A short walk from Zion Gate is the hill synonymous with biblical Jerusalem and the Promised Land. Believed by many to be the site of King David's tomb and associated with the final days of Christ, Mount Zion is revered by Jews, Muslims and Christians alike

The hill is bounded to the east by the Kidron Valley, to the south and west by the Hinnom Valley and to the north by the city walls. This makes it seem like an island outside the confines of the Old City. This was not always the case, however, for on the Madaba mosaic map in Iordan (see pp216-17) it is shown inside the walls. It appears to have been excluded in 1542. when the walls were rebuilt. Legend has it that Suleyman the Magnificent's architects left it outside by mistake.

Christians began assembling here some time after Christ's death to worship in the Hall of the Last Supper and later at the stone where the Virgin Mary is said to have died. Now the site of the Church of the Dormition, this point marked the ceasefire border from 1949 to 1967 (see p54).

Church of the Dormition **6**

Crowned by a tall bell tower and a dome with four small corner turrets, the Neo-Romanesque Church of the Dormition dominates the Mount Zion hilltop. The large, airy, white-stone church stands on the site where the Virgin Mary is said to have fallen into an "eternal sleep". After Christ's death, according to Christian tradition, his mother went to live on Mount Zion until she herself died


The hill soon became a holy site, available information suggesting that there may have been a church here as early as the 4th century AD. It is known with more certainty that around the 6th century a large basilica was built on the site which later fell into ruins. When the Crusaders came, they too erected a church with chapels devoted to the Dormition of the Virgin and the Last Supper.

The present-day church, which includes the Chapel of the Dormition and Dormition Abbey, was built in the early 20th century for Kaiser Wilhelm II and was inspired by the Carolingian cathedral in Aachen, Germany.

During the 1948 and 1967 wars the church was used as a strategic outpost by Israeli soldiers and was damaged in



The conical dome and bell tower of the Church of the Dormition



The Crusader-built Hall of the Last Supper, with fine Gothic details

the crossfire of several battles. The main part of the church boasts a fine mosaic floor featuring zodiac symbols and the names of saints and prophets. In the crypt is a wood and ivory sculpture of the "sleeping" Virgin, while the walls are adorned with images of women from the Old Testament, including Eve, Judith, Ruth and Esther. In the rooms on the mezzanine are some of the remains from the site's previous churches.

Hall of the Last Supper @

Mount Zion. **Map** 1 C5. 8am–8pm (winter: 6pm) daily.

On the first floor of a Gothic building – all that remains of the large church constructed by the Crusaders to commemorate Mary's Dormition and overshadowed slightly by the more recent Church of the Dormition – is the Hall of the Last Supper, or Coenaculum. Christian tradition maintains that it is

on the site of Christ's last meal with his Disciples. The room is unadorned apart from the Gothic arches dividing it.

In the Middle Ages it became part of the adjacent Franciscan monastery, while in the 15th century it was turned into a mosque by the Turks, who added a mihrab and some stained-glass windows.

King David's Tomb **6**

Beneath the Hall of the Last Supper, on the lower floor of the Crusader building, are some small chambers venerated as King David's Tomb. The main chamber is bare apart from a cenotaph covered by a drape. The site was first identified as David's tomb in the 15th century AD and in the 15th century was incorporated into a mosque by the Muslims,

who consider David one of the true prophets. In spite of recent doubts about the tomb's authenticity, it is one of the most revered Jewish holy sites It was particularly so between 1948 and 1967, when the Old City was under Iordanian control. As the Western Wall was inaccessible to Iews, they came here to pray. Today the entrance hall is still used as a synagogue. From the 4th to the 15th centuries, the tomb was associated with Pentecost and the death of the Virgin. and, according to tradition, it was here that Christ washed his Disciples' feet after the Last Supper (John 13: 1-17).

Schindler's Tomb 6

Mount Zion. **Map** 1 C5. 🚃 1, 2.

Straight down the hill from Zion Gate, the path forks left past the Chamber of the Holocaust, a small museum commemorating the thousands of Jewish communities wiped out by the Nazis. Across the road at the end of the path is a Christian cemetery. It is here that the grave of German-born Oskar Schindler is located.

Schindler was an industrialist who, during World War II, went out of his way to use Iewish prisoners as labourers in his factory. By doing this, he saved over 1,000 people from the death camps. He became a symbol of the fight against the Holocaust and before he died, in 1974, he asked to be buried in Jerusalem. The story of his courageous stand against the Nazis was told in Steven Spielberg's successful 1993 movie, Schindler's List.



Schindler's tomb in the Christian cemetery on Mount Zion



MODERN JERUSALEM

y the 1860s the Old City had become overcrowded, and the need for more space gave rise to a period of unrestricted building activity outside the walls. The earliest developments, such as Yemin Moshe, Nakhalat Shiva and Mea Shearim, were Jewish community projects or, like the Russian Compound, intended



Young Israelis in the lively district around Ben Yehuda Street

to cater for Holy Land pilgrims. The architecture of the new city became increasingly eclectic as colonial builders imported their own national styles. As a result, exotic features such as Muscovite domes and Florentine towers form the backdrop to the equally multi-cultural bustle on the streets of the modern city.

SIGHTS AT A GLANCE



Street-by-Street: Yemin Moshe

Sir Moses Montefiore, a rich British Jewish philanthropist was so shocked by the living conditions in the squalid Old City that he decided to improve the Jews' lot by building new homes outside the walls. The first project was Mishkenot Shaananim ("Dwellings of Tranquillity"). a communal block of 16 apartments, completed in 1860. Initially, people were afraid to move outside the security of the walls because of bandits, but by the end of the century a small community called Yemin Moshe had been established nearby and was thriving. From Jaffa Road this core, the vast spread of modern Jerusalem has grown. Yemin Moshe survives as its beautifully renovated historic heart.



Public Sculptures

Outdoor sculptures, such as these buried cubes, are found all around Yemin Moshe.

ABA SIKRA

KING

BLOOMFELD



eect (0) teet **★ YMCA** Even if a room is beyond your budget, as one of Jerusalem's most elegant and beautiful buildings both inside and out, the YMCA is well worth looking



King David Hotel

Still the premier botel in Jerusalem, and all Israel, the King David has been hosting royalty, politicians and international celebrities since it first opened its doors in the 1930s 2

KEY	
	Suggested route
0 metres	100
	100

STAR SIGHTS

- **★** YMCA
- ★ Yemin Moshe
- ★ Montefiore's Windmill

Herod's Family Tomb

The splendour of this 1st-century BC tomb, discovered in 1892. suggests that it may be that of Herod's family. The king himself was supposedly buried at the Herodion (see p192).




★ Yemin Moshe Built on the slope of the valley facing the Old City walls, these early, attractive Oriental-style houses are now some of the most sought-after and exclusive residences in all Jerusalem.

YEMIN MOSHE

- HA-TAKHANA

EMILE BOTTA





LOCATOR MAP
See Jerusalem Street Finder,





Mishkenot Shaananim

In the earliest days, lodging in this block bad to be offered rent-free in order to attract tenants. Now the place serves as a guesthouse for artists and writers. Saul Bellow, Marc Chagall and Simone de Beauvoir have all been accommodated bere.



Grassy parks fringe Yemin Mosbe. Attractive in their own right, and dotted with ornament, such as the Lion Fountain (right), the parks also afford great views across the valley to the Old City.



YMCA O


24 King David St. **Map** 1 A4. **Tel** (02) 569 2692. **7**, 8, 30, 38. **Tower** 8am-6pm daily.

Built in 1926-33 by Arthur Loomis Harmon, who also created New York's Empire State Building, Jerusalem's YMCA (see p257) is one of the city's best-known landmarks. It consists of three sections - the central body, dominated by a bell tower offering extraordinary views of the city, and the two side wings. The stone and wrought-iron decorative elements on the outside of the building, including the 5-m (16.5-ft) bas-relief of one of the six-winged seraphim described in the Old Testament (Isaiah 6: 2-3), reflect a stylized form of Oriental Byzantine design. combined with elements of Romanesque and Islamic art

Yet the exterior, splendid as it is, does not prepare the visitor for the fabulously elaborate decor on the inside. Here design elements from three different cultures are woven through with symbols from the three main mono-

theistic religions. In the concert hall, the dome's twelve windows represent the Twelve Tribes of Israel, the Twelve Disciples of Christ and the Twelve Followers of Muhammad, while depicted on

while depicted off the chandelier are the Cross, Crescent and the Star of David. The entire creation has a kind of Art Deco gloss, while the ethos of its eclectic design is



The distinctive bell tower of Jerusalem's YMCA

King David Hotel 2

23 King David St. **Map** 1 B4. *Tel* (02) 620 8888. 🚃 7, 8, 30, 38.

Eye-catching not least for its pink stone walls and green windows, this impressive 1930s hotel (see p258) is a grandiose

display of colonial architecture. It was designed by Swiss architect Emile Vogt for the Jewish-Egyptian Mosseri family.

Inside, the spacious lobbies and public areas, with their discreet period wooden

furnishings, reflect a sense of splendour from an altogether different era. The richly ornamental style is achieved through a mixture of various ancient architectural and decorative elements, including Egyptian, Phoenician, Assyrian and Greek, as well as aspects of Islamic art. The hotel boasts an impressive list of former guests, including Winston Churchill and Haile Selassie. and for a long time, part of the British Mandate administration (see p52) was housed here. In 1946 it was the target of a bomb attack perpetrated by the Zionist paramilitary terrorist group Irgun, led by Menachem Begin (see p53). It was rebuilt and the two top floors were added later.

Jerusalem Time Elevator 🛭

Beit Agron, 37 Hillel St. **Map** 1 A3. **Tel** (02) 625 2227. 10am–8pm Thu–Sun.

On the southern edge of the neighbourhood of Nakhalat Shiva (see p123), this is a themepark-style ride through 3.000 years of Jerusalem's often-turbulent history. The audience is belted into their seats and given surroundsound headphones for an audiovisual journey enhanced by computer-generated animation and other special effects. It begins in the times of King David and Solomon. and rattles through dramatic highlights of conquest, destruction, earthquake and fire, ending with the Six Day War of 1967 and reunification.


The special "motion" seats jolt and sway through the experience, which culminates in an "aerial" ride over the Jerusalem of today. It is a useful introduction to the city's complicated chropology.



The square-set form of the King David Hotel, the choice of many rich and famous visitors to Jerusalem

Inside the elegant lobby of

the King David Hotel



The Italian Synagogue and Museum of Italian-Jewish Art in a quiet square

conjunction with the Tower of David Museum at the Citadel (see p104) – buy a discounted joint ticket. The ride lasts about 30 minutes, with shows at 40-minute intervals. It is not recommended if you do not enjoy rollercoasters.

Ben Yehuda and Nakhalat Shiya 4

Map 1 A3. = 20. 23. 27.



One of the popular streetside cafés and restaurants in Ben Yehuda

At the heart of modern Ierusalem are the pedestrianized precincts of Ben Yehuda Street and Nakhalat Shiva. They constitute one of the liveliest parts of the city, with shops, restaurants, street vendors and musicians coming together to create a rich and varied atmosphere. In the minds of local people, Ben Yehuda Street and Nakhalat Shiva are the embodiment of secular Jerusalem. The contrast with the Orthodox city, just a short distance to the north in Mea Shearim (see p125), could not be more marked.

Ben Yehuda Street was built in the 1920s, and has since been the traditional meeting place for Jewish intellectuals, politicians and journalists. South of Ben Yehuda Street is a series of narrow lanes, with low houses and connecting courtvards. These are collectively known as Nakhalat Shiva, meaning "the Domain of the Seven", which refers to the seven families who built them. Dating back to 1869. this area was the third Iewish residential quarter to appear outside the Old City walls. Despite being threatened with demolition on more than one occasion, the area was finally renovated in the 1980s. Today it is filled with shops, workshops, bars, restaurants and cafés and is invariably busy until the early hours.

Other streets in this locality also have much to interest the visitor. Buildings of varied architectural styles reflect the diverse cultural influences that have shaped the city.

Italian Synagogue 6

27 Hillel St. **Map** 1 A3. **Tel** (02) 624 1610. ■ 18, 21, 22, 30. □ 9am–5pm Sun, Tue, Wed, 9am–2pm Mon, 9am–1pm Thu, Fri. ■ Jewish hols. ☑ www.jija.org

Originally a German college constructed in the late 19th century, this building now houses an 18th-century synagogue from Conegliano Veneto, near Venice in Italy. In 1952, with no more Jews living there, the synagogue had fallen into disuse. It was decided to dismantle the interior and bring it here. It is arguably the most beautiful synagogue in Israel, and on

Saturdays and Jewish holidays the Italian-Jewish community worships here. The building also houses the Museum of Italian-Jewish Art, which has some fascinating items, such as medieval ritual objects. On the lower floor is the Centre of Studies on Italian Judaism and a library on the same subject.

Ticho House 6

9 Ha-Rav Kook St. Map 1 A2. Tel (02) 624 5068. 11, 13, 18, 20, 35, 48. Museum 10 10am-5pm Sun, Mon, Wed & Thu, 10am-10pm Tue, 10am-2pm Fri. 1 2wish hols.

Built in the 19th century as the luxurious residence of a wealthy Jerusalem family. this is one of the city's loveliest examples of an Arab mansion. Its large central drawing room is the focal point of both the architecture and the social life. of the building. In the early 20th century the house was bought by Dr Abraham Ticho, a famous Jewish ophthalmologist who used to give the poor free treatment, irrespective of their ethnic origin or religion Dr Ticho's Viennese wife. Anna. was an artist. By day the house was a clinic and by night it was the centre of Jerusalem's social and intellectual life.

Nowadays the house is administered by the Israel Museum (see pp132-7), to which Anna Ticho left more than 2,000 watercolours and drawings. Some of these are exhibited here. The house also has a charming and very popular café overlooking a delightful garden.



View over the beautiful garden at the back of Ticho House

New City Hall •

Completed in 1993, the New City Hall complex is sited just outside the Old City walls, where Jewish West Jerusalem meets Arab East Jerusalem. Its architecture displays an appropriate spirit of synthesis – the complex includes ten renovated historical buildings, along with two modern blocks that refer subtly to historical models (for example, the banding of different coloured stone echoes the Mameluke buildings of the Old City).

One of the renovated buildings, on Jaffa Road, is the old City Hall. It is still pocked with bullet holes from its days as a frontline Israeli army post when, between 1948 and 1967, the city was divided (see p53).

Russian Compound 3

Kheshin St. **Map** 1 B3. 13, 18, 20, 23. **Underground Prisoners' Museum 1918–48** *Tel* (02) 523
3166. 9am–5pm Sun–Thu.

The Russians were some of the first people to settle outside the Old City in the 19th century (see p113). The process began around 1860 when a few acres of land were acquired a short distance outside the city walls. The Russians built a virtually self-contained compound to provide lodgings for the city's growing number of Russian pilgrims, and erected a cathedral for services.



The New City Hall, seen through the palms of Safra Square

Consecrated in 1864, the Cathedral of the Holy Trinity is fashioned in an unmistakably Muscovite style, with eight drums topped by green domes. Unfortunately, it is closed to the public. Across the plaza, under a pavement grille, is what is known as Herod's Column, a 12-m (40-ft) stone pillar, which historians believe was intended for the Second Temple before it cracked and was abandoned.

These days the Russians own only the cathedral, as many of the other buildings belonging to the compound were sold

off by the Soviet Union in exchange for shipments of Israeli oranges.

The building with the crenellated tower – the grandest of the former pilgrims' hostels – is now home to the Agriculture

Ministry. The street on which it stands, Heleni ha-Malka, is one of the city's nightlife centres, filled with bars and cafés. The former women's hostel, behind the cathedral, now

Underground Prisoners' Museum 1918–48, which is dedicated to Jewish resistance fighters, some of whom were jailed in this building during the period of the British Mandate (see pp52–3).

Ha-Neviim Street

Map 1 B2. 🚃 1, 27.

Royal lion above the

door, Ethiopian Church

One of the oldest streets outside the Old City, Ha-Neviim (Street of the Prophets) roughly marks the dividing line between the

> religious and secular halves of modern Jerusalem (ultra-Orthodox Mea Shearim lies just to the north; the drinking and dining scene of the Russian Compound is to the

south). Once a prestigious address, Ha-Neviim is lined with some grand buildings. At No. 58 is Thabor House, the self-designed home of Conrad Schick, a German who arrived in the Holy Land a Protestant missionary and became the city's most renowned architect of the late 19th century. The house now belongs to the Swedish Theological Institute, but visitors can admire the eccentric fortress-like main gate. Someone will usually answer the bell and admit the curious into the courtyard to admire the building's façade, complete with embedded archaeological finds.

A few steps west at No. 64 is the house once occupied by the Victorian painter



The Cathedral of the Holy Trinity, in the Russian Compound


William Holman Hunt (see p33). It is now a private residence and closed to the public. A couple of minutes' walk to the north, along narrow, leafy Etyopya Street, is Ben Yehuda House, named after the man responsible for reviving popular usage of the Hebrew language. This was his residence in the early years of the 20th century.

A little further up the lane is the striking, round form of the Ethiopian Church, which sits in beautifully tended gardens. It was built between 1873 and 1911, and is modelled after churches in Ethiopia. with its sanctuary clearly separated from the main body of the church. Just five minutes' walk away, back on Ha-Neviim Street, the Ethiopians also have their consulate. It is notable for a vivid blue and gold mosaic on the facade depicting the Lion of Judah.

Italian Hospital 10

Corner of Ha-Neviim and Shivtei Yisrael Sts. **Map** 1 B2. 27. to public.

The grandest building of all on Ha-Neviim Street is the Italian Hospital. It was built just before World War I to underscore Italian presence in the Holy City, at a time when the colonial powers were using architecture to assert their influence and status. Designed by prolific architect Antonio Barluzzi, the hospital is clearly inspired by the Palazzo Vecchio in Florence. The building now houses the Ministry of Education.



The extravagant Italian Hospital



Mea Shearim, the heartland of Jerusalem's insular ultra-Orthodox community

Mea Shearim **@**

Map 1 A1. 🚃 1.

Possibly the most unusual district in all Jerusalem, Mea Shearim is a perfectly preserved, living model of 18th-century Jewish Eastern Europe. It is a quarter inhabited exclusively by ultra-Orthodox Jews, where the influence of the outside world is kept to an absolute minimum. Dress is traditional in the extreme; many men wear black stockings and long black coats, and women

keep their hair covered beneath a snood. The streets either side of main Mea Shearim Street are narrow allevways, which squeeze between long, narrow two-storey dwellings. occasionally opening out into washingstrewn communal courtvards. The area is completely selfcontained, with its own bakeries, markets, synagogues and, although no longer in use, its own huge cistern.

own nuge cistern.
Mea Shearim was
founded in the late 19th
century and built in
three stages, to a design
by Conrad Schick, for
Jews from Poland and
Lithuania. Until well into

this century the quarter was shut off from the rest of the city each night by six gates.

The gates are gone but visitors should bear in mind that this is still a very insular community. Skirts should reach below the knee, and men must not wear shorts or T-shirts. Discretion is advised when taking photographs.

Northwest of Mea Shearim is the Bukharan Quarter, founded in the late 19th century by wealthy Central Asian Jews. Traces of its former grandeur remain in some elegant, if dilapidated, mansions.

ULTRA-ORTHODOX JEWS

The life of the ultra-Orthodox (*baredim*) is grounded in rigorous observance of Judaic law and study of the Torah. Their lifestyle involves an uncompromising rejection of modern life and all its trappings, which means no television, no cars and minimum intrusion by technology. The ultra-Orthodox live and dress strictly according to traditions

practised in Eastern Europe several centuries ago. This lifestyle means that they segregate themselves from less observant Jews. More radical factions are opposed to the common use of Hebrew, the "Holy tongue", and instead speak Yiddish; some do not recognize the State of Israel or its laws, even refusing to pay taxes. They claim that there can be no true Jewish state until the coming of the Messiah.



Ultra-Orthodox Jews dressed in everyday attire

Solomon's Ouarries **2**

Sultan Suleyman St. **Map** 4 D1. 23, 27. 9am–4pm Sun–Thu, 9am–2pm Fri.

This is an enormous empty cave stretching under the Old City, with its entrance at the foot of the wall between Damascus and Herod's gates. Despite the popular name, historians are not convinced that the cave has any connection with Solomon, but it is likely that Herod took stone from here for his many building projects, including his modification of the Second Temple.

The quarry is also known as Zedekiah's cave, after the last king of Judaea who, legend has it, hid here during the Babylonian conquest of Jerusalem in 586 BC.

Garden Tomb @

Conrad Schick St. **Map** 3 C1. **Tel** (02) 627 2745. 21, 3. 2–5:30pm Mon–Thu. www.gardentomb.com

Towards the end of the 19th century the British general, Charles Gordon, of Khartoum fame, was visiting Jerusalem and started a dispute among archaeologists. He argued that this skull-shaped hill was the Golgotha referred to in the New Testament (Mark 15: 22) and that the real burial site of Jesus Christ was here and not at the Holy Sepulchre



The simple Neo-Romanesque chapel at St Etienne Monastery



Tourists visiting the ancient Garden Tomb in its attractive setting

(see pp92–5). Excavations carried out in 1883 did in fact unearth some ancient tombs, but further study found them to date back to the 9th–7th century BC, with an entirely different configuration from those in use in Christ's time. However, regardless of its authenticity, this place is well worth a visit if only for the lovely garden.

St Etienne Monastery @

Nablus Rd. **Map** 1 C2. **Tel** (02) 626 4468. **23**, 27. open all day; ring the bell.

The name of this site relates to the belief that in AD 439 Cyril of Alexandria interred the remains of St Stephen (St Etienne in French), the first Christian martyr, in a basilica built on this spot. The basilica was destroyed by the Persians in AD 614, and a subsequent 7th-century chapel on the same site was also destroyed, this time by the Crusaders holding Jerusalem, who feared Saladin would use it as a base for assaults on the city.


The present monastery was built between 1891 and 1901 by the French Dominicans. Its eclectic design includes an Oriental tower, Romanesque walls and Neo-Gothic flying buttresses. Within are remains of the mosaic floor of the original Byzantine church, as well as the Ecole Biblique, the Holy Land's first school of biblical archaeology.

St George's Cathedral **6**

This Archetypal Middle England church, with its pretty, cloistered courtyard and connotations of vicars, tweeds and cucumber sandwiches, stands in startling contrast to the chaotic Arab streets of its East Jerusalem neighbourhood.

The cathedral dates from 1910 and is named for the patron saint of England, who was actually a Palestinian conscript in the Roman army, executed in AD 303 for tearing up a copy of the emperor Diocletian's decree forbidding Christianity. He is supposedly buried at Lod (ancient Lydda), now better known as the site of Ben Gurion airport.

In World War I the cathedral was the local headquarters of the Turkish army, and the 1917 truce sanctioning British presence in Palestine was signed in the bishop's quarters.




St George's Cathedral, part of Jerusalem's colonial heritage

Kings'Tombs 6

Salah ed-Din St. **Map** 1 C1. . 23, 27. 8am–5pm Mon–Sat. 6

Despite the name, this singlebut elaborate tomb is thought to have been that of Queen Helena of Adiabene. In the 1st century AD she converted to Judaism and moved to Jerusalem from her kingdom in Mesopotamia. The tomb was named by early explorers who believed that the magnificent tomb housed members of the dynasty of David. A small entrance leads down into a dimly lit maze of chambers with stone doors

The tomb is one of the places of interest on the East Jerusalem walk (see pp146–7).



Well-worn steps leading to the deceptively named Kings' Tombs

American Colony Hotel **6**

2 Louis Vincent St. **Map** 1 C1. **Tel** (02) 627 9777. 🚃 23, 27.

This elegant hotel (see p258) built in 1865-76 has long been a favourite of diplomats and journalists. It started life as the home of a rich Turkish merchant. The name American Colony came about in the late 19th century when Anna and Horatio Spafford of Chicago bought the building and made it the centre of an American religious community dedicated to good works. When the community broke up in the early 20th century, a Baron Ustinov, related to the actor Peter Ustinov, suggested converting the building to accommodate pilgrims to the Holy Land. Soon after, it was turned into a beautiful hotel.



The Rockefeller Museum courtyard

which it remains today. If you cannot afford to stay here, it is definitely worth coming for lunch, taken out in the tree-shaded courtyard.

Rockefeller Museum @

This museum was made possible by a substantial financial gift made in 1927 by the American oil magnate John D Rockefeller. British

architect Austin Harrison designed the building along Neo-Gothic lines. It is vaguely reminiscent of the Alhambra in Spain and runs around a central courtyard. Constructed from the white stone typical of Ierusalem buildings, the Rockefeller has Byzantineand Islamic-type decorative motifs. It was once one of the most important museums in the Middle East and the first to make a systematic collection of finds from the Holy Land. These days, it is a branch of the Israel Museum (see bb132-7), but still houses a very impressive collection.

Among its many remarkable objects are the stuccowork from Hisham's Palace in Iericho, beams from the Holy Sepulchre church and wooden panels from El-Agsa mosque. Other exhibits worth seeing include a fascinating portrait modelled on an 8.000vear-old cranium discovered in Jericho: a lovely Bronze Age bull's head; a Canaanite vase in the shape of a human head: sculptures from the time of the Crusades: and Hellenistic and Roman objects found in Judaean desert caves The museum also holds a number of the Dead Sea Scrolls (see p137).



The delightfully secluded courtyard of the American Colony Hotel



FURTHER AFIELD

ince the creation of the state of Israel in 1948, the boundaries of Jerusalem have greatly expanded in all directions. The city has also been endowed with a great many significant new buildings. Two stand out as being of particular importance: the Israel Museum. a world-class institution that incorporates several collections of priceless treasures, including the famous Dead Sea Scrolls: and the Knesset the

Yad Vashem psyche of Israeli society is Yad Vashem, the moving – and, in parts, harrowing – memorial complex that honours the more than six million Jews who died at the hands of

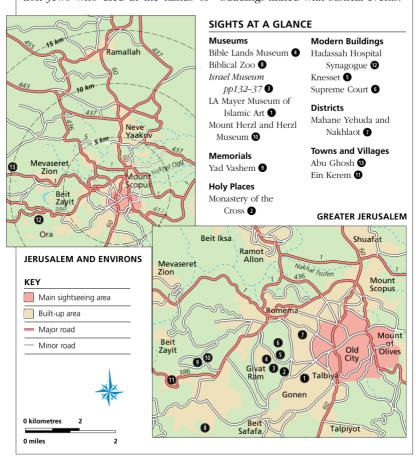
seat of national government.

the Nazis during the Holocaust. The site of this memorial is Mount Herzl.

named after Theodor Herzl, the founding father of Zionism (see p51). The grassy slopes here are also home to an extensive military cemetery in which many figures of national importance are buried.

As Jerusalem has expanded. what, not too long ago, were small. isolated villages are now virtually suburbs of the city. They have not, however, lost their character. Places such as Ein Another cornerstone in the Amemorial statue at Kerem, nestled in the valley below Mount Herzl, and Abu Ghosh, further to the north-

west, have a great deal of rural charm. as well as several attractive religious buildings linked with biblical events.





The refectory at the Monastery of the Cross

LA Mayer Museum of Islamic Art

2 Ha-Palmakh St. Talbiya. Tel (02) 566 1292. = 13, 15, 10am-3pm Sun. Mon. Wed & Thu. 10am-6pm Tue. 10am-2pm Fri & Sat. [6]

While the cream of Islamic artifacts collected in the Holy Land are to be found in the Rockefeller Museum (see p127) and the Museum of Islamic Art on the Haram esh-Sharif (see p70), this modern. purpose-built museum offers a beautifully presented collection of pieces from the greater Islamic world. Especially attractive are the examples of Persian tiling and Indian Moghul miniatures, and there is a very informative section on Arabic calligraphy.

Monastery of the Cross 2

Shalom St. Neve Granot. Tel (02) 679 0961. = 18, 31, 32. 10am-4pm Mon-Sat. M

Stranded in the middle of a large area of scrubland, ringed at its outer perimeters by main roads and modern buildings, this solitary Byzantine monastery has the look of a place that time forgot and urban planners ignored. Its high, buttressed walls emphasize still more its seclusion and reflect its once precarious position outside the Old City.

There was a church here in the 5th century, but it was destroyed by the Persians in 614. Part of its mosaic floor can still be seen on one side of the main altar in the present church. The monastery which exists today was built in the

11th century by monks from Mount Athos with financial backing from King Bagrat of Georgia. According to tradition, it marks the spot where the tree grew that was used to make Christ's cross.

In the 13th century the Georgian poet Shota Rustaveli lived here and commissioned the frescoes in

the main church. They were repainted in the 17th century respecting the original style.

By the 14th century the monastery had become the centre of Jerusalem's Georgian community and a major centre of Georgian culture in the region. Gradually, however, their standing declined and by 1685 the monastery had been taken over by the Greek Orthodox Patriarchate

The church is largely in its original. 11th-century form, while many other parts of the complex have been altered or added to The courtvard and the late Baroque bell tower display clear signs of 19thcentury changes. In the late 1990s largescale restoration was undertaken. The simple dome is one of the church's

most beautiful features. Also remarkable are the frescoes. which show an unusual combination of Christian, pagan and worldly images. Visitors

are permitted to wander freely around the complex. Particularly evocative of monastic life are the refectory on the upper floor and the kitchen.

Israel Museum 6

See pp132-7.

Rible Lands Museum 4

25 Avraham Granot St. Givat Ram. Tel. (02) 561 1066. 🚃 9, 17, 24, 99. 🦳 9:30am-5:30pm Sun-Tue & Thu, 9:30am-9:30pm Wed. 9:30am-2pm Fri & eves of Jewish hols. Sat & Jewish hols. 🎉 🌠 English-speaking guides available (phone for times).

Opposite the Israel Museum is this rather unremarkable. building which houses an outstanding collection of archaeological finds that

> cultures of the Holv Land region in biblical times The museum was inaugurated in 1992 with the private collection of Elie Borowski, a passionate scholar of ancient Middle Eastern civilizations. The collection features many finely crafted objects from ancient Egypt,



Babylonian tablet. Bible Lands Museum

Syria, Anatolia, Mesopotamia and Persia. Among these are a great number of artifacts that shed light on the culture of the Mesopotamian region in



The Bible Lands Museum, covering the early history of the Middle East



The sculpted menorah near the entrance to the Knesset

the millennia before the Christian era. The many fascinating and unique objects include ancient inscriptions, jewellery, mosaics, seals, ivory carvings and scarabs.

The exhibits are displayed in a way that enables the visitor to build a clear and illuminating picture of the cultural context in which the biblical texts were written. The items are arranged according to both chronology and region. The result is a clear illustration of the way in which different cultures influenced each other and new societies evolved

Knesset 6

Rothschild St, Givat Ram. *Tel* (02) 675 3333. 9, 24, 99. 8:30am–2pm Sun & Thu. compulsory (ring in advance to book).

The Knesset (Assembly) is the seat of the Israeli Parliament. It takes its name from the Knesset ha-Gedola (Great Assembly) of 120 men that governed the political and civic life of Jews in the Second Temple period (see p42). The building, inaugurated in 1966, was designed by Joseph Klarwin. His design makes use of classical elements and is inspired by the Parthenon in Athens and various reconstructions of the Temple.

Opposite the entrance is a large, seven-branched menorah (candelabrum), symbol of the State of Israel. It is the work of British sculptor Benno Elkan and was a gift from the British parliament. The relief work on its branches depicts crucial moments in Jewish history and is accompanied by biblical quotations. Nearby is a monument with an eternal flame, commemorating the dead of the Holocaust and Israel's wars (see ph53–5).

The reception area inside the Knesset was designed and decorated by the Russian-Jewish artist Marc Chagall (see p33). It is adorned with his mosaics and a triple tapestry which depicts the creation of the world, the exodus of the Israelites from Egypt, and the city of Jerusalem. The main chamber ends in a stone wall that is a very clear reference to the Western Wall (see p85).



The Supreme Court, one of the city's architectural highlights

Supreme Court 6

Shaarei Mishpat St, Givat Ram. *Tel* (02) 675 9612. 22 9, 24, 99. 3:30am—2:30pm Sun—Thu. 10 noon daily in English (ring in advance to book).

In the absence of a formal constitution, Israel's Supreme Court plays a pivotal role in the lives of ordinary citizens. Its significance is reflected in the building's design – by Ram Karmi and Ada Karmi-Melamed – which manages to depict the concept of justice in architectural terms. The two copper pyramids on the roof are powerful symbols of the immutable nature of the principles of law. The long sweeping stairway seems to represent the accessibility of the law to ordinary people, and at the top it offers an allembracing view of Jerusalem.

Motifs from the past, such as the Islamic elements in the inner courtyard and the Byzantine-era mosaic outside the entrance, recall the cultural and historical influences that have shaped contemporary Israel. They are given a modern context to link the past with the present and reflect the universality of justice.

The district of Mahane Vehuda which means Field of Iudah, was built in 1929 to house Jewish immigrant workers. It is famous for its vibrant and very colourful market, selling mainly foodstuffs. It is also home to a large number of popular local restaurants, which specialize in Middle Eastern salads and kebabs. To the south of Mahane Yehuda is the older district of Nakhlaot. This lively, warren-like jumble of low houses and narrow alleyways is fascinating to explore.



Displays of fruit and vegetables at the market in Mahane Yehuda

Israel Museum

Built in 1965 on a ridge overlooking
West Jerusalem, the Israel Museum
contains some of the country's finest art
and archaeology. Its modular design,
by Israeli architects A Mansfeld and D
Gad, consists of a series of pavilions
echoing the layout of traditional Arab
villages. Inside, the collection includes
entire synagogue interiors from
Europe and India, a stunning array of

(1992), Claes entire synagogue interiors from

Oldenburg Europe and India, a stunning array of
regional art and archaeology and the worldfamous Dead Sea Scrolls. Much of the museum is
currently closed for renovation, so call in advance.



★ Shrine of the Book

This innovatively designed underground hall houses the Dead Sea Scrolls. It is the most visited part of the museum (see pp136–7).



★ Beth Shean Mosaic

This 6th-century mosaic floor, from a synagogue at Beth Shean (see p185), shows the Ark of the Covenant (see p19) flanked by two menorahs.



Onen-air

nlaza



KEY TO FLOORPLAN

- Judaica and Jewish Ethnography
- Art collections
- Archaeology
- Temporary exhibitions
- Non-exhibition space

Billy Rose Art Garden

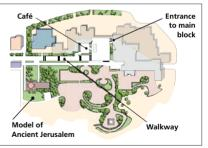
Woman Combing Her Hair (1914), by Ukrainian-born Alexander Archipenko, is one of the art garden's striking sculptures.



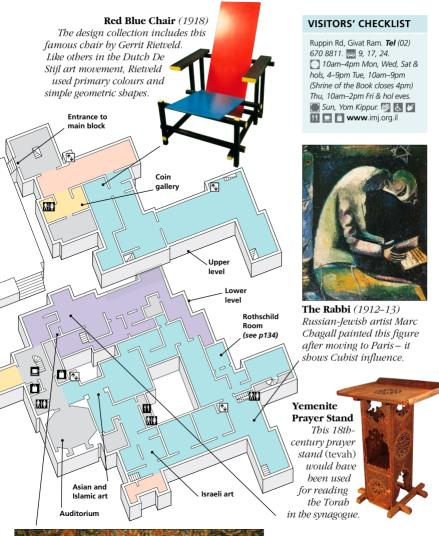
PLAN OF MUSEUM

KEY

- Entrance pavilion
- Main museum block
- Ruth Youth Wing
- Billy Rose Art Garden
- Shrine of the Book
- Temporary exhibitions



For hotels and restaurants in this area see p258 and p274



A Committee of the Comm

★ Horb Synagogue

This richly painted synagogue interior from Horb in Germany dates from 1735. The decoration includes flowers, animals and excerpts from traditional prayers.

MUSEUM GUIDE

The main block is on two levels. The upper (entrance) level concentrates on contemporary art and design. The lower level displays Judaica, archaeology and the rest of the art collection. The complex also has a sculpture garden, a space for children's activities and the Sbrine of the Book.

STAR EXHIBITS

- ★ Shrine of the Book
- ★ Beth Shean Mosaic
- ★ Horb Synagogue

Byzantine-era

oil lamn

Exploring the Israel Museum

Thanks to its wide variety of sources, the collection is extraordinarily eclectic. Its core

was inherited from the Bezalel School and Museum (Israel's first arts academy) and the Israel Department of Antiquities, and this has been supplemented by gifts, loans and acquisitions from around the globe. The big-

gest draw, though, for most visitors is the Shrine of the Book, which houses the Dead Sea Scrolls (see pp. 136–7).

JUDAICA AND JEWISH ETHNOGRAPHY

Jewish culture is represented by two separate sections. The Judaica section, one of the largest of its kind in the world, displays objects connected with Jewish religious practice (see

pp22–3). It spans the period from the Middle Ages to the present, and has exhibits from as far afield as Spain and China. Among the most pre-




cious objects are the medieval illuminated manuscripts. These include a 14th-century German *Haggadah* (the story read at Passover of the Israelites' liberation from Egypt) and the Rothschild Miscellany, a 15th-century collection of biblical, legal and other pieces.

Elaborate silverwork on display includes *badassim* (spiceboxes used during the ceremony of separation between the Sabbath and the start of the week) and the *rimonim* (pomegranates that decorate Torah scrolls in the synagogue). Another highlight is the large collection of *Hamukkiot* – the oil lamps

that are lit for Hanukkah (see p39). There are also three beautiful, complete synagogue interiors, from Italy, Germany and India

The ethnographic section covers the culture and daily life of various Jewish communities around the world. It exhibits textiles, clothing, jewellery, reconstructions of rooms and ritual articles connected with life events such as birth, circumcision and marriage.



Jeanne Hebuterne, Seated (1918), by Amedeo Modigliani

ART COLLECTIONS

The museum's various art collections cover a wide range of periods and artistic disciplines. In consecutive rooms visitors can take in Chinese porcelain, African figurines, Impressionist masterpieces and even an entire 18th-century French salon.

Rooms on the lower level house the modern art collection, which has international works from the 1890s to the 1960s. These include paintings by figures such as Gauguin, Cézanne, Chagall, Matisse and Modigliani. Twentieth-century sculpture is also represented,



The Rothschild Room, an 18th-century Parisian salon donated by Baron Edmond de Rothschild

both here and outdoors in the Billy Rose Art Garden (see p136). On the upper level, the rooms are devoted to design, architecture and contemporary art. The exhibits on this level are rotated regularly.

One of the largest collections of Israeli art in the country is exhibited in a series of rooms on both floors. It begins with paintings and drawings produced in the 19th century, at the beginning of Jewish resettlement (see ti51). The 1920s and 30s are represented by figurative pieces by artists such as Reuven Rubin and Yitzhak Danziger. The contemporary Israeli art on display mirrors, and sometimes anticipates, tendencies seen elsewhere in the world

Other lower-floor rooms are devoted to prints and drawings, photography, Old Master paintings (including a large work by Poussin depicting the sacking of the Second Temple; see p45), Islamic and East Asian art and the art of Africa, Oceania and the Americas.



Anthropoid sarcophagi, a highlight of the archaeology collection


ARCHAEOLOGY

The archaeology collection constitutes the largest section of the museum. Most pieces are on loan from the Israel Antiquities Authority and come from excavations carried out all over the country, which has the highest concentration of digs in the world. The digs cover a vast period of history – from as far back as 1.5 million BC – and have revealed artifacts from an impressive number of civilizations, from Palaeolithic flint

utensils, through Canaanite and Israelite figurines, to Byzantine mosaics and Islamic jewellery. The museum's collection represents most aspects of this cultural spectrum, and visitors will require at least two hours to fully appreciate the range of pieces on display.

The artifacts are arranged chronologically, starting in the gallery that leads from the main staircase. Objects to look out for in the first section (Palaeolithic to Chalcolithic periods, 1.5 million-3500 BC) include the iewellery and sculpted figures of the Natufian culture (10th-9th millennium BC), the 6,000vear-old, house-shaped ossuaries at the end of the first gallery and the elegant copperware of the so-called Judaean Desert Treasure (5th millennium BC) Highlights of the following rooms, the Canaanite Period (3500-1200 BC), are the sophisticated gold iewellery and, particularly, the anthropoid sarcophagi found in a cemetery at Deir el-Balah in the Gaza Strip

The Israelite Period (1200-586 BC) starts with the rise of the Israelites in the region and ends with the destruction of Solomon's Temple. In these rooms, look out for the beautiful Philistine pottery, the ivory pomegranate inscribed with ancient Hebrew (believed to be the only object ever found relating to worship in Solomon's Temple) and the priestly benediction written on a tiny silver amulet - the earliest known fragment of biblical text (7th century BC).



300 years are relatively scarce but the Hellenistic, Roman and Byzantine periods

(332 BC–AD 636) offer fascinating objects, such as the sarcophagi and ossuaries from various Jewish catacombs, the bronze statue of the emperor Hadrian and the beautiful mosaics from Tsipori (Sepphoris), Kisufim, Gaza and Beth Shean.

In the last room are objects from neighbouring Middle Eastern and Mediterranean civilizations that had some bearing on the history of the Holy Land. The artifacts here include Egyptian cult and game objects, Assyrian and Babylonian reliefs, Greek vases and Roman jewellery.

Throughout the section are interesting models and reconstructions of some of the most important sites in this part of the world. The permanent exhibition is also flanked by temporary displays based on historical themes or particular archaeological sites.

JEWISH ART OF THE DIASPORA

During the many centuries of the Diaspora, Jews around the world directed their artistic talents primarily to ritual objects connected with the life cycle and synagogue liturgy. They produced fine examples of applied art, especially in the fields of gold- and silverware, other metalwork and manuscript decoration. Naturally, the motifs and techniques reflect the place and time in which the objects were produced, but many elements, both functional and iconographic, recur again and again. These recurring themes and local variations can be appreciated among the many exhibits in the museum's Judaica section.

18th-century silver spicebox from Germany



RUTH YOUTH WING

This section of the museum is devoted to interactive art activities. The idea behind it was to introduce children to art and culture. The largest of its kind in the world, the centre has now extended its reach to adults With ten classrooms an auditorium, library, recycling workshop and exhibition space, it provides a stimulating environment for children and adults to learn about creative processes. There are regular "hands on" exhibitions, art courses and summer schemes for all ages, as well as tours for groups with special needs.



Children participating in creative activities in the Ruth Youth Wing

BILLY ROSE ART GARDEN

The garden was designed by the American sculptor Isamu Noguchi. It is an extraordinary combination of elements from local history and landscape, motifs from the traditional Zen garden and significant works of modern sculpture. It is laid out as a series of semi-circular terraces echoing those made for centuries by farmers in the Judaean Hills. Indigenous plants such as olive trees, cypresses and rosemary bushes are dotted around the garden.

The garden offers an overview of sculpture through the 20th century. There are stunning early works by Rodin, Maillol, Picasso and Bourdelle. The curvaceous shapes in Henry Moore's pieces contrast with the angular composition of David Smith's Cubi VI (1963). Contemporary sculptures include James Turrell's intriguing installation with a large rectangular opening in the top for observing the sky, and Claes Oldenburg's "rotting" apple core, rich in symbolism and existential allusions.

SHRINE OF THE BOOK

Built to house the Dead Sea Scrolls and other important artifacts, the intriguingly shaped Shrine of the Book has become a symbol of the whole museum. The unusual design, by American architects F Kiesler and A Bartos is inspired by the scrolls themselves. The distinctive dome is intended to imitate the lids of the jars in which the scrolls were found. Near the entrance is a black granite wall. The contrast between the black of the wall and the white of the dome is a reference to the decisive battle between the Children of Darkness and the Children of Light, described in the scroll known as the War Scroll. This final confrontation between good and evil would the authors believed herald the coming of the Messiah.

Inside, a long, subtly lit passageway, designed to evoke the catacomb-like environment in which the scrolls were found, has a permanent exhibition on life in Qumran at the time the scrolls were written. It leads into the main. chamber under the dome. The imposing showcase directly beneath the dome contains a facsimile of the Great Isaiah Scroll, the only biblical book that survived in its entirety. Its 66 chapters were written on several strips of parchment, which were then sewn together, making it more than 7 m (23 ft) long. One of the surrounding display cases contains part of the real scroll. Also on show are the Psalms Scroll. 28



Magdalena Abakonowicz's Negev (1987), Billy Rose Art Garden

columns of text consisting of psalms, hymns and a prose passage about the psalms; the War Scroll; the Manual of Discipline; the Temple Scroll; and the 10th-century Aleppo Codex – not one of the Dead Sea Scrolls, but the oldest complete Bible in Hebrew.

On the Shrine's lower level are 2nd-century AD articles. such as keys and baskets, found in the Cave of Letters, south of Ein Gedi (see p197). Adjacent to the Shrine of the Book is a Second Temple-era model of Jerusalem. Originally constructed on the grounds of the Holyland Hotel on the outskirts of the city. this large-scale model was relocated to the museum in 2006. It offers visitors a threedimensional view of the landscape of Jerusalem during the 1st century. Mainly built from local limestone, the model covers almost one acre and was constructed at a scale of 1:50, with 2 cm of the model representing one metre of the city.



Symbolic clash of darkness and light at the Shrine of the Book entrance

The Dead Sea Scrolls

found

In 1947, a Bedouin shepherd, in search of a lost goat near the Dead Sea, entered a cave and discovered jars containing seven ancient scrolls. Over the next two decades fragments of some 800 more were found in 11 caves At the same time, archaeologists, looking for signs of habitation. uncovered the nearby settlement of Oumran (see p191). The scrolls had been written in the Late Second Temple period, between the 3rd century

BC and AD 68. Some contain the oldest existing versions of biblical scriptures. Others are tracts on history, daily life and the messianic predictions of a Hebrew sect generally identified with the separatist and monastic Essenes Since the discovery of the scrolls, their Jar in which interpretation, the identity and scrolls were mission of their authors and the significance of nearby Oumran

have been the subject of passionate academic and theological debate.

The Shrine of the Book is dominated by a dramatic display case, which contains a copy of the Great Isaiah Scroll. It was designed to look like the wooden rods around which the Torah

found at

Oumran



The reconstruction of thousands of scroll fragments is still being carried

The parchment on which the scrolls were written was made from sheepskin. Inkwells found near a table at Qumran suggest a scriptorium – a room for copying manuscripts.

to unravel the mysteries surrounding the scrolls.



The Great Isaiah Scroll is the largest and best preserved of the scrolls. Written around 100 BC, it is 1,000 years older than the oldest biblical manuscript known before the finds at Qumran.



Roland de Vaux, a French Dominican friar. He believed that the settlement was a communal retreat used by the Essenes.

Biblical Zoo @

Manahat. **Tel** (02) 675 0111. ■ 26, 33, 99. □ 9am–5pm (7pm Jun–Aug) Sun–Thu, 9am–4:30pm Fri, 10am–5pm (6pm Jun–Aug) Sat. ☑

The Jerusalem Biblical Zoo also known as the Tisch Family Zoological Gardens. is famous for its collection of wildlife featured in the Bible This group of animals, many of which are no longer naturally present in the Holy Land, includes bears, lions, Arabian orvx and Nile crocodiles. There are also other endangered species from around the world. The zoo occupies an attractive site in the southwestern suburbs of the city, surrounded by green hills. Visitors can gain an overview of the zoo on a train ride around the grounds.

Yad Vashem 9

Mount Herzl. *Tel* (02) 644 3400. ■ 13, 21, 23, 27. 9am–5pm Sun–Thu, 9am–2pm Fri. ✓ www.yadyashem.org

Yad Vashem, meaning "a name and a place" (from Isaiah 56: 5), is an archive, research institute, museum and, above all, a monument to perpetuate the memory of the more than six million who died in the Nazi Holocaust. More than 20 monuments occupy this hillside site.

Entrance to Yad Vashem is along the Avenue of the Righteous Among Nations, which is lined with plaques bearing the names of Gentiles who helped Iews and, in doing so, put their own lives at risk. Some 16,000 people are recognized. including Oskar Schindler (see p117). The avenue leads to the new Historical Museum which was designed by Iewish architect Moshe Safdie and inaugurated in 2005. The museum is one long corridor. carved into the mountain, with 10 exhibition halls, each dedicated to a different chapter of the Holocaust. Its exhibits include some 2,500 personal items donated by survivors, adding a harrowing first-person

harrowing first-person dimension to the horrors that began with the rise of the Nazis in 1933 and culminated in the death camps. The Hall of Remembrance

beside the museum is a stark.

tomb-like chamber that bears

the names of 21 of the main camps on flat, black basalt slabs. At the centre of the vast chamber is a casket of ashes from the cremation ovens: above it is an eternal flame The nearby Hall of Names is devoted to recording the names of all those Jews who perished, along with as much biographical detail as possible.

Visitors to Yad Vashem are expected to dress appropriately; shorts and miniskirts are not acceptable.



Grave of Rabin, Mount Herzl

Mount Herzl and Herzl Museum @

Mount Herzl. **Tel** (02) 643 3266. 13, 17, 18, 20, 23.

9am-3:30pm Sun-Thu, 9am-12:30pm Fri. 8

Mount Herzl (in Hebrew *Har Hertzel*) is a high hill north of

central Jerusalem, named after Theodor Herzl, the man considered to have been the founder of Zionism (see p51). The slopes serve as a large cemetary and Herzl's tomb lies at the top of the hill. At the entrance to the site is the new Herzl Museum, which opened in 2005. It

offers a crash course in Zionist history, with audiovisual presentations and recreations of the founding father's study and library. Mount Herzl is also the burial place of three of Israel's prime ministers and the country's presidents. It is also the site of Israel's main military cemetary.



Janusz Korczak the new Herzl Memorial, Yad Vashem Museum, which

Ein Kerem @

7 km (4 miles) W of central Jerusalem. = 17, 184.

A picturesque village, Ein Kerem ("the vineyard spring") has strong biblical associations. According to Christian tradition, John the



Memorial to the Victims in Camps, Yad Vashem

Baptist was born and lived here The village boasts several fine churches and monasteries connected with his life. Recognizable by its tall, thin tower, the Franciscan Church of St John the Baptist dates from the 17th century but is built over the ruins of earlier Byzantine and Crusader structures, Steps inside the church lead down into a natural cave, known as the Grotto of the Nativity of St John, which tradition connects with the birth of the Baptist.

The other church of note is the two-tiered Church of the Visitation, completed in 1955 to a design by Antonio Barluzzi, architect of the Dominus Flevit Chapel (see p113) and the Chapel of the Flagellation (see p64). It commemorates the Virgin Mary's visit to Elizabeth mother of John the Baptist. who was then pregnant. an episode depicted in mosaic on the church's facade Within is a natural grotto, in front of which are the remains of Roman-era houses. According to tradition. the grotto is where Elizabeth hid with her infant son to escape from the Massacre of the Innocents (the killing of all first-born sons, ordered by King Herod). The courtvard walls are lined with tiled panels inscribed with the Magnificat (Luke 1: 46–55), Mary's hymn of thanks, in 42 languages.

At the bottom of the hill below the church is a small. abandoned mosque. Beside it surfaces the spring (popularly known as the Spring of the Virgin) from which the village takes its name.

One of the other pleasures to savour in Ein Kerem is its tranquil, wooded, valley setting. This can be best appreciated on a beautiful

scenic walk that starts beside the sculpture at the beginning of the access road to Yad Vashem, and winds through the trees.



Church of St John the Baptist, Ein Kerem

Hadassah Hospital Synagogue @

Ein Kerem. Tel (02) 677 6271. 🚃 19, 27. 🦳 8am–1pm & 2–3:30pm Sun–Thu, 8am– 12:30pm Fri. 🚳 🌃 🧭

A splendid cycle of 12 stainedglass windows decorates the synagogue at the otherwise unremarkable Hadassah Hospital. The windows were created in 1960-61 by the Russian-Jewish artist Marc Chagall (see p33), and installed the following year for the inauguration of the building. Each of the windows represents one of the 12 tribes of Israel (Genesis 49). Tradition associates each of the tribes with a symbol, a precious stone and a social role, and these elements are all represented in Chagall's imagery and choice of colour.

Several of the windows were damaged by shrapnel during the 1967 War (see p54) and had to be repaired by the artist. However, one of the windows (a green one) bears a small symbolic bullet hole in the lower half, deliberately left there as a testimony to the fighting.

Abu Ghosh &


13 km (8 miles) W of central Jerusalem. = 185, 186.

This Arab village just north of the main Jerusalem-Tel Aviv highway was considered by the Crusaders to be Emmaus where Christ appeared to two disciples in the days after his Resurrection. The beautiful Romanesque Crusader Church was built in the early 12th century by the Knights Hospitallers and stands almost complete in its original form. Its 12th-century frescoes are lovely, but in a poor state of repair. The adjacent early 20thcentury monastery belongs to French Olivetan Benedictine monks, who produce pottery. Up on the hill above the village stands the Church of Notre Dame de l'Arche de l'Alliance. built in 1924 over the remains of a 5th-century church, whose mosaics are still visible. It is

> the fabled Ark of the Covenant (see p21) rested for 20 years (1 Samuel 7: 1-2) until David took it to Jerusalem.



The modern Church of Notre Dame de l'Arche de l'Alliance, Abu Ghosh



THREE GUIDED WALKS

erusalem is a perfect city to explore on foot: it is small and compact, traffic is light, the pavements are rarely crowded, and there are plenty of sites to see and places to sit and rest. This is particularly true in the Old City, which, with the excep-

tion of just one or two roads, doesn't

allow for motor vehicles at all. Most

streets are simply too narrow and

meandering, and there are too many steps. It is a place perfectly described

by the over-used adjective "labyrin-

thine": a place in which getting lost is inevitable. However, this is no bad

thing because wandering aimlessly

around the Old City is a highly plea-

surable and rewarding activity. For

that reason, we have avoided describ-

ing any walks within Jerusalem's



Jerusalem shield at New City Hall

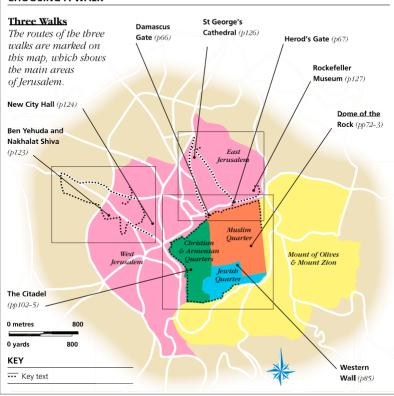
Instead, we suggest you get up on the walls themselves. which is something few visitors do, largely because they remain unaware that the opportunity exists.

Similarly, few visitors spend any time exploring the more modern parts of the city and

so miss out on some attractive old quarters and some fine architecture. Much of this is non-indigenous, raised at the end of the 19th century, when the great powers of Europe were all vying for political influence in the Holy City. This was expressed through ostentatious examples of their own national architectures Muscovite churches. English Gothic cathedrals. German hospices and Italian insurance offices all serve as reminders of the central role Jerusalem has always played in the Western consciousness.

CHOOSING A WALK

ancient fortified walls



A 60-Minute Walk around the Old City Walls

The Old City of Jerusalem may occupy a relatively small area geographically, but its compactness and uneven topography make it a frequently confusing place to explore. One good way to gain an overview is to take to the ramparts and view the crush of alleys, domes and towers from the top of the walls that enclose them. Visitors can walk along two sections of wall: from Jaffa Gate clockwise to St Stephen's Gate, and from Jaffa Gate anti-clockwise to the Dung Gate. The section between St Stephen's Gate and the Dung Gate is closed to the public. Many steep flights of steps mean that this is not a walk for the elderly or infirm.

Clockwise from Jaffa Gate
Jerusalem's walls were built
in the first half of the 16th
century (in part on the line of
earlier walls) on the order of
the Ottoman sultan Suleyman
the Magnificent. They are
pierced by eight gates, of
which seven remain in use.
Until as recently as 1870, the
gates were all closed from
sunset to sunrise.



A section of the ramparts just east of New Gate (2)

TIPS FOR WALKERS

Starting point: Jaffa Gate. Length: Jaffa Gate to St Stephen's Gate 1.5 miles (1 km); Jaffa Gate to Dung Gate 0.75 miles (0.5 km).


Open: 9am–4pm Sat–Thu; 9am–2pm Fri. There is a separate admission fee for each of the two sections of wall.

Stopping-off points: There are several small cafés on Omar ibn el-Khattab Square, just inside the Jaffa Gate. Otherwise, when you descend at St Stephen's Gate, walk west along the Via Dolorosa and then left onto El-Wad Road for Abu Shukri, which serves the best boumous in town

Start the walk by climbing the steps that are immediately inside the Jaffa Gate (1) (see b100), to your left as you enter the Old City. After paying admission, you pass through a gate and ascend a steep flight of steps leading to the top of the gatehouse. Heading north brings you to the first of some 35 watchtowers that punctuate the circuit of the walls This one has a raised platform which allows walkers to step up for a view of the large new shopping and office development that is currently taking shape outside the city walls. Looking into the Old City, you will see the backs of buildings belonging to the Latin Patriarchate, the centre of Roman Catholicism in Jerusalem.

A short distance on and vou'll notice that the third watchtower along has been reinforced with side walls: this was done by the Jordanians when they were in occupation of the Old City between 1948 and 1967, and Jerusalem was divided between Arabs and Jews. After skirting around three sides of a crescenttopped dome, the ramparts pass over **New Gate** ②. This was added in 1889 to allow pilgrims in the compounds outside the walls direct access to the Christian Quarter.

From here the ramparts drop, following the slope of the land. Notice the profusion of aerials and satellite dishes inside the walls, evidence of



The city walls wrap around the Tower of David

CHRISTIAN

OUARTER



KEY

••• Walk route

Viewpoint

the large number of people who continue to live in the Old City. At a certain point the level of the rooftops falls below that of the ramparts, affording a fine view of the golden Dome of the Rock.

Damascus Gate to

The ramparts now climb over **Damascus Gate** ③ (see p66), the grandest of all the Old City gates. From up here you can survey the vaulted roof over the gate's defensive dogleg entrance tunnel and the crowds on El-Wad Road. Continuing east, you will encounter a rapid succession of



towers, because attacks on Jerusalem have traditionally always come from the north, where the approach is flattest (the approaches to the east, south and west are protected by deep valleys).

It was the north wall, just east of the next gate, **Herod's Gate** ① (see p67), that the Crusader army breached on 15 July 1099 to capture Jerusalem from the Muslims. Look outwards from the gate and you are facing down Salah ed-Din Street, the main street of Arab East Jerusalem.



The view from the ramparts between New Gate and Damascus Gate

Crenellations on

Damascus Gate (3)

At Storks' Tower ③, with its views to the northeast of the Hebrew University's Mount Scopus campus, the wall swings through 90° to run due south. From the

ramparts here, you overlook the tombs that fill the Kidron Valley below and the slopes of the Mount of Olives (pp110–111). As you approach

the final gate, to your right, just inside the walls, are the

remains of the complex of the biblical Pool of Bethseda and, beside them, the Crusader-built St Anne's Church (see p67).

The walk ends at **St Stephen's Gate** (§) (see p67), where you descend to street level. The beginning of the Via Dolorosa (see pp30-31) is just ahead, which, if followed, will lead back towards the Jaffa Gate area. Energy permitting, you can then embark on another short ramparts walk.



The modern amphitheatre outside Damascus Gate (3)

Anti-clockwise from Jaffa Gate

The access to this section of the ramparts is from outside the city walls, just south of the **Citadel** \bigcirc (see pp102–5).

The initial stretch southwards is like a trench, with a high stone wall on either side of the walkway. This arrangement was fashioned by the Jordanian army between 1948 and 1967. Occasional vantage points allow you to look out

across the Hinnom Valley below to the red rooftops of the early Jewish settlement of Mishkenot Shaananim (see p121) and the cliff-like bulk of the King David Hotel (see p122). At the southwestern corner you have a good view of Sultan's Pool, an ancient reservoir, now dry and used as an outdoor concert venue.

As the ramparts run east, they pass close by the Church of the Dormition (see p116) before passing over the **Zion Gate** (3) (see p106). The gate is riddled with bulletholes from the fighting in 1948, although, of course, you can't see this from above.

The final stretch affords wonderful views of the Arab village of Silwan, before the rampart walk ends on Batei Makhase Street, which you can follow down to the **Dung Gate** ① (see p84). This is the smallest of the city gates, despite being widened for cars by the Jordanians. The name indicates that what is now the main access to the Western Wall was probably once the site of a refuse tip.

A 90-Minute Walk around West Jerusalem

The heart of West Jerusalem, centred on Jaffa Road, was largely developed during the years of the British Mandate (1917–1948). So, while it is nowhere near as ancient as the Old City, it does carry a weight of recent history related to the founding of the Jewish state of Israel. Aside from the scattering of historic buildings and monuments, this is also the heart of the modern city, with pedestrianised streets of cafés, restaurants and shops, cultural centres and busy markets. It is a highly rewarding area to explore.



Water sculpture on Safra Square at the New City Hall (1)

laffa Road

Until Tel Aviv got its own port in the 1930s, Jews arriving in Palestine would disembark at Iaffa, entering Ierusalem on the Jaffa Road. It ran right up to the Old City and the correspondingly named Jaffa Gate. The road now ends just short of the city walls, which is where this walk begins, at the rounded facade of the Former Barclays Bank ① (look for the "BB" in the iron window grilles). The building was on the line that divided Arabs and Jews between 1948 and 1967 and still bears the scars left by bullets.

Walk west, past two British Mandate-era post boxes, and almost immediately you come to palm-filled Safra Square, forecourt to the New City Hall ② (see b124), also home to the main tourist information office Cross to the lefthand side of the road at the

next junction to pass **Feingold** House (3), built in 1895, with its series of arched shop fronts and one arched entrance to a passageway containing the fine bar-restaurant Barood (see p150). Look back to spot the winged lion on top of the Generali Building. trademark of the Italian insurance company that

Continue along Jaffa Road, taking the next left into Rivlin Street and Nakhalat Shiva 4 (see p123). This is one of the oldest parts of the modern city (founded 1869) but also one of the liveliest. Its attractive two-storey buildings are home to trendy eateries and late-night bars. At the bottom of Rivlin turn right,

once had its offices here.



Passing time on pedestrianised Ben Yehuda Street (5)



· · · Walk route

A balcony in the historic neighbourhood of Nakhalat Shiva 4

then head up Salomon to Jaffa Square, the traditional gathering point for protests and demonstrations. Running west from here, Ben Yehuda Street (5) (see p123) is one of the city's main shopping streets. Take the third right into Ben Hillel, cross over main King George V Street and you will be standing in front of Felafel & Shwarma King, which makes supposedly the best felafels in the city.

Mahane Yehuda

Continue west along Agrippas Street (6), passing on the right a passage that leads to top restaurant Arcadia This has traditionally been a poor area with cheap rents that have proved attractive to recent immigrants, hence all the signs in Cyrillic. Agrippas is also the southern boundary of Mahane Yehuda Market (7), the city's colourful prime source of fresh produce, from fruit and vegetables to fish and meat (see til48).

Exit the market back onto Iaffa Road, now returning east. Pass by a building on your right that has a doorway flanked by two lions on pillars - the former residence of the British Consul 1863-90



Decorative panel,

The garden terrace at Ticho House, open daily for lunch (1)

 before arriving at a major junction marked by a small monument of a mortar on a plinth: this is a Davidka (8). a weapon that played a

large role in the 1948 War The Hebrew inscription is from the Old Testament Book of Isaiah

and reads, "For I will defend this city to save it".

Fork left at the monument to follow historic Ha-Neviim

> **Street** (9) (see p124), which during the 19th century was one of Jerusalem's main avenues. It is lined by some notable buildings, including at No. 64 a fine house once occupied by the English Victorian

> > painter William

Holman Hunt

and, at No. 58, Thabor House, designed and once occupied by the German Conrad Schick, one of the city's foremost early architects.

Just past Thabor House, a pretty, high-walled lane on the left leads to the **Ethiopian** Church (10), a modest basilica with an interior painted in nursery blues and pinks, and filled with glittery, golden icons and smoky incense.

Return to Ha-Neviim and cross over to head south down Ha-Rav Kook Street looking for the signs for Ticho **House** ① (see p123). This is an historic Arab residence

that has been turned into a lively cultural centre hosting art exhibitions and regular iazz, folk and classical recitals:

it also has a pleasant garden terrace. Returning to Ha-Neviim take the next right and walk straight over the roundabout. the end point of the walk is visible ahead in the form of the three Muscovite-Ethiopian Church (10) styled domes of the

Cathedral of the **Holy Trinity (2)** (see p124). Consecrated in 1872, the church was built to cater to Russian pilgrims, who at the time far outnumbered pilgrims from any other country. From here, it's just a short step back to Jaffa Road and the start of the walk.

TIPS FOR WALKERS

Starting point: Jaffa Road. Length: 2 miles (3 km). Best time to walk: Any time. but avoid Friday afternoon and Saturday, when everything is closed

Stopping-off points: In addition to the places mentioned in the walk, there are dozens of food stalls around Mahane Yehuda Market, including some selling "meorav Yerushalmi", literally "Jerusalem meats", a mix of chopped livers, kidneys, hearts and beef, fried and served in pockets of bread. At the end of the walk, there are two good cafés at the iunction of Heleni Ha-Malka and Jaffa Road, and many more cafés and restaurants in Nakhalat Shiva, which is just across Jaffa Road.



A stall in one of the covered lanes of Mahane Yehuda Market (7)

A 90-Minute Walk around East Jerusalem

East Jerusalem is the Palestinian Arab part of the city. It lies north of the Old City and east of the main north-south road Derekh Ha-Shalom, swelling over the Mount of Olives and down the other side. The main street is Salah ed-Din Street, which is visited as part of this walk. High-profile tourist sights are few, but it is a vibrant area with many points of interest, including Christian pilgrimage sights and the Holy Land's most atmospheric old hotel.

Nablus Road

The walk starts at Damascus Gate (1) (see p66), the largest and one of the busiest of the Old City gates. Taking advantage of the perpetual crowds, small traders spread their wares on sheets around the amphitheatre-like space in front of the gate so that it operates as a small makeshift market Cross the busy road that runs parallel with the city walls to the junction with Nablus Road, which is also busy with street traders selling breads and fruit. Some of these traders stand in the shadow of

Schmidt's Girls' College

(2), part of the St Paul's
Hospice complex, designed

Q, part of the St Paul's Hospice complex, designed in fine Germanic style by the same architect responsible for Mount Zion's Church of the Dormition (see p116).

Walk north up Nablus Road and shortly you come to an alley enclosed between high walls off to the right: this leads to the **Garden Tomb** ③ (see p126). The claims for it as the burial place of Jesus Christ have been dismissed by



Handpainting a ceramic tile at the Palestinian Pottery workshop 4

archaeologists, but that does not seem to deter the coachloads of Christian pilgrims who flock here each day to engage in open-air prayer

sessions in what is, admittedly, a lovely garden setting. Stroll on. passing on your left the Arab bus station for services to West Bank towns and Gaza At the next traffic junction marked by the modest little Sadd and Said Mosque, continue north as Nablus Road becomes a narrow, leafy lane saueezed beside the fortified bulk of the local

US Consulate. On your right at No.

Palestinian 14 is Palestinian Pottery (4).

founded on this site back in 1922 by the Balians, one of three Armenian families brought over by the British authorities from Kuthaya, Turkey, to renovate the ceramic tiles on the Dome of the Rock. Ring the bell to enter and visit the showrooms and a small museum on the history of ceramics in Jerusalem. You can also

watch the craftspeople at work hand-painting designs onto the pottery prior to firing.

Further along, on the left, are several fine examples of late 19thand early 20th-century buildings, including a villa that houses the East Jerusalem offices of the British Council. On the right is the high wall that rings St George's Cathedral, which is visited later in the walk.



A fruit stall on the corner of



KEY

** Walk route

Nablus Road now joins with Salah ed-Din Street, but continue on, taking the second right, Louis Vincent Street, a short cul-de-sac leading to the **American Colony Hotel** (§) (see p127). Originally built (1865–76) as

a home by a wealthy Arab merchant, the building was subsequently sold to pilgrims from Chicago, hence the name, before later becoming a hospice and then a hotel. It boasts a beautiful courtyard café and equally welcoming cellar bar. Opposite the main entrance to the hotel, beside an attractive little giftshop, steps leads up to the excellent Bookshop at the American Colony Hotel (see p149).

Salah ed-Din Street

Return the way you came, taking a quick detour left down Abu Obeida Street to take a look at **Orient House** ⓐ, an elegant 1897 villa that





The Gothic bell tower of St George's Cathedral ®



Lobby area of the historic American Colony Hotel (5)

served as the headquarters of the Palestinian Authority in Jerusalem until it was shut down by the Israeli government in 2001.

Back on Salah ed-Din Street an easily missed, plain door in a wall gives access to the **Kings' Tombs** ① (see p127)
– actually the tomb of a single queen, dating from the 1st century AD. From here, cross over the street to the main gate of **St George's**

Cathedral (3) (see p126) and buzz for admittance. Visitors are usually free to wander the gardens and courts of what is a surprisingly large compound. It is worth finding your way into


the cathedral for its admirably restrained interior, which contains the royal arms formerly displayed in Government House during the time of British rule and deposited here when the Mandate came to an end in 1948. Services are still held throughout the week, although the language

of mass these days is Arabic.

South of the cathedral,
Salah ed-Din Street ①
becomes a busy high street
with a clutter of low-rise
shops, moneychangers,
pharmacies and snack joints.
Although vibrant, the scene is
very visibly poorer than the
corresponding main streets
over in West Jerusalem. At its
southern end Salah ed-Din
Street terminates opposite the
city walls and Herod's Gate
①, which to the Arabs is the
far more poetic Bab el-Zahra,

or "Flower Gate". At this point you can enter the Old City; or turn left and follow the walls down to the very worthwhile **Rockefeller**

Museum (1) (see p127) and its archaeological finds from the Holy Land; or bear right and follow Sultan Suleyman Street, past rows of small clothes and jewellery shops, and eateries, back to the Damascus Gate area.



Decorative sarcophagus at the Rockefeller Museum (1)

TIPS FOR WALKERS

Starting point: Damascus Gate. Length: 1.5 miles (2.4 km). Palestinian Pottery: Open 9am—4pm Mon–Sat. Stopping-off points: The American Colony Hotel serves lunch in the courtyard garden or indoors in Val's Brasserie Lounge. Café Europe, at 9 El-Zahra Street, just off Salah ed-Din, offers good value Western-style cuisine, including ham and eggs, in premises that resemble an English tearoom.

Shops and Markets

When it comes to shopping, the main attractions in Jerusalem are the souks (markets) of the Old City. In comparison with the great bazaars of Istanbul or Cairo, Jerusalem's souks are perhaps a little small, and the array of goods on offer is largely limited to souvenir items such as T-shirts and religious articles, but they still reward exploration. There is better shopping elsewhere, however, notably in the modern centre of West Jerusalem, where you'll find high-street shopping and malls, and areas of interesting boutiques: see Where to Shop, below. For more information on methods of payment and bargaining, see pp284–5.



Religious souvenirs are popular throughout the Old City

OPENING HOURS

Shops in the Muslim Ouarter of the Old City and in East Jerusalem are open daily except for Friday morning -Friday being the Islamic holy day. Many shops and stalls in the souks of the Old City are also closed all day Sunday, as many of the shop owners are Christian. Shops in the Iewish Quarter of the Old City and throughout West Jerusalem are open Sunday to Thursday from around 9am to 7pm, Friday from 9am to 3pm, and closed Saturday. Beware of local religious holidays (see pp36-9): during the holy month of Ramadan Muslim shops close 30 minutes to one hour before sunset. All Iewish-owned businesses close for Jewish holidays.

WHERE TO SHOP

Away from the Old City, visit King George V Street around the intersection with Jaffa Road for general high-street shopping. For boutique shopping, visit nearby Ben Hillel and Bezalel Streets. However, for the most diverse selection of interesting shops you need to take a taxi south to Emek Refa'im Street in the German Colony (it is just five minutes from the King David Hotel/YMCA), which boasts a mile-long stretch of chic boutiques and cafés.

MARKETS

The streets in the Muslim and Christian Quarters of the Old City form a single large market or souk. In the traditional Middle Eastern manner, different areas specialise in specific wares. David Street, for example, which runs east from the Iaffa Gate area, is almost entirely devoted to tourist trinkets and is the place to buy Christianthemed kitsch. Christian Quarter Road, off David Street, is more upmarket and, in addition to more religious souvenirs, also sells items such as richly coloured Palestinian rugs, covers and dresses. Many of the shops



Sacks of spices at a shop on the Old City's Souk Khan el-Zeit Street

in the Muristan (see pp90–91) specialise in leather, while the Via Dolorosa is strong on religious items. Most diverse of all is Souk Khan el-Zeit, where stores sell everything from CDs and clothes to live chickens and honey-drenched Arabic pastries.

West Ierusalem has an excellent covered central market in Mahane Yehuda. which runs between Agrippas Street and Jaffa Road. Many stalls sell fruit and vegetables, but there are also fishmongers. butchers, sellers of dairy produce, olives, nuts and dried fruits, plus clothing stalls. There are a handful of cafés and even a couple of small jewellery and designer apparel boutiques. The market is open Monday to Thursday from 9am to 8pm. and Friday 9am to one hour before Shabbat

ANTIQUES

In Jerusalem (and Israel in general), unlike other parts of the Holy Land, you may buy antiques and objects from excavations, but to take them



A typical antiques shop in the Christian Quarter of the Old City

out of the country you must obtain a permit from the Israeli Antiquities Authority (see pp284-5). Only certain shops are authorised to deal in antiques of this kind: buy from a non-accredited source and there is a chance that you may be buying looted goods. Tzadok in West Jerusalem is an authorised specialist that often has items for sale garnered from recent digs. Founded in 1938 Baidun is one of the better known of a great many antique dealers along the Via Dolorosa. It sells pieces from the Chalcolithic era to early Islamic times. The Via Dolorosa Rest House, in addition to antiques, always has a good selection of lovely, high-quality Russian icons.

BOOKS

Israel's oldest and largest bookstore chain is Steimatzky. founded in Jerusalem in 1925. It still has several branches in the city (including on Jaffa Road. Ben Yehuda Street and King George V Street), all of which sell English-language newspapers and magazines. fiction and non-fiction, and books about Jerusalem and Israel However the best selection on the history and politics of the city, and the Middle East in general, is found at the Bookshop at the American Colony Hotel.

It also carries a well chosen selection of general Englishlanguage literature.

CERAMICS

Distinctive items of pottery are sold in shops throughout the Old City but for the best quality visit **Palestinian Pottery** (see p146). Its showrooms are filled with displays of the company's trademark hand-painted cups, bowls, tiles and vases, with prices starting from a few dollars.

In West Jerusalem, the narrow lanes of Nakhalat Shiva are full of potterystocked gift stores, including the **Guild of Ceramists Gallery Shop**, which has different collections of unique pieces by a variety of Israeli artisans.



Distinctive items of handpainted ceramics at Palestinian Pottery

IFWFIIFRY

Israeli-jewellery designer Michal Negrin, whose whimsical designs are sold in her own-brand boutiques across the world, has several stores in Jerusalem; the most central of these is located in Nakhalat Shiva. Goldtime is another respected local chain store with several branches in Jerusalem. For more one-off and highly decorative designs visit Puenta, which is also in Nakhalat Shiva

RELIGIOUS ARTICLES

For Christian religious items there is a plethora of shops along the Old City's David Street and the Muristan area of the Christian Quarter specialising in crucifixes. rosaries and biblical scenes crafted from olive wood Shops selling exquisitely crafted items of Judaica are found all throughout the Old City's Jewish Quarter, particularly on the ancient Cardo, which is where vou'll find Ot Fzra and Chahad In the new city they cluster on King David Street, near the King David Hotel and YMCA. Try Tzadok, which carries everything from simple silver candlesticks to chalah dishes and menorabs, and shofars, the traditional Iewish trumpet made from a ram's horn.

DIRECTORY

MARKETS

Mahane Yehuda

120 Jaffa Road, West Jerusalem.

ANTIQUES Raidun

20 Via Dolorosa, Muslim Quarter, Old City. **Map** 4 D2. *Tel* (02) 627 5135. **www**.baidun.com

Tzadok

18 King David Street, West Jerusalem. **Map** 1 B4. **Tel** (02) 625 8039.

Via Dolorosa Rest House

40 Via Dolorosa, Muslim Quarter, Old City. **Map** 4 D2. *Tel* (02) 628

BOOKS

Bookshop at the American Colony Hotel

2 Louis Vincent Street, off Nablus Road, East Jerusalem. **Map** 1 C1. **Tel** (02) 627 9731.

Steimatzky

39 Jaffa Road, West Jerusalem. **Map** 1 A3. **Tel** (02) 625 3654.

CERAMICS

Guild of Ceramists Gallery Shop

27 Yoel Salomon Street,

Nakhalat Shiva, West Jerusalem. **Map** 1 A3. **Tel** (02) 624 4065.

Palestinian Pottery 14 Nablus Road, Fast

Jerusalem. **Map** 1 C2. **Tel** (02) 628 2826. **www**.palestinianpottery.

JEWELLERY

Goldtime

8 King George V Street, West Jerusalem. **Map** p1 A3. **Tel** (02) 623 4774.

Michel Nearin

12 Yoel Salomon Street, Nakhalat Shiva, West Jerusalem. **Map** p1 A3. **Tel** (02) 677 3753. **www**.michalnegrin.com

Puenta

21 Yoel Salomon Street, Nakhalat Shiva, West Jerusalem. **Map** 1 A3. **Tel** (02) 624 0383.

RELIGIOUS ARTICLES

Chabad

Cardo, Jewish Quarter, Old City. **Map** 3 C4. **Tel** (02) 627 2217.

Ot Ezra

8 Cardo, Jewish Quarter, Old City. **Map** 3 C4. **Tel** (02) 628 8166.

Entertainment

For a relatively small city, Jerusalem offers a wide range of high-quality entertainment, especially in the fields of theatre and classical music. It enjoys several months of dynamic artistic and cultural activity a year, focused on summer and the Christmas season. Every May and June there is the Israel Festival, the country's most important cultural jamboree, and in April/May there is the Jerusalem Arts Festival. The Jerusalem Film Festival is in July and there is an annual Jewish Film Festival. For information on what's on, consult the daily *Jerusalem Post* or the free monthly *Time Out Jerusalem*, available at hotels and tourist offices



The Armenian Tavern, a lone drinking spot in the Old City

BARS & PUBS

Apart from a small but characterful bar in the corner of the Armenian Tavern restaurant, just south of the Citadel, there is nowhere to drink in the Old City. You need to go to West Jerusalem and, specifically, the district of narrow lanes known as Nakhalat Shiva. This small neighbourhood has become the centre of nightlife in the city, with dozens of bars, whose patrons spill outside in the warmer months. Among them, Barood stands out for its superb selection of spirits and liqueurs, including shelves of absinthes, schnapps and home-made flavoured vodkas. Nearby Stardust is the place for terrific music on the sound system, sports on the big screen, and a happy hour that lasts four hours.

Also in West Jerusalem, just off King George V Street is Link, a bar-restaurant with a pleasant garden terrace. One block north and west in the premises of the Bezalel Art School, **Mona** is another good bar-restaurant, beloved of the city's secular population for being one of the few places open on Shabbat (the Jewish day of rest).

Predominantly Muslim East Jerusalem is naturally thin on venues serving alcohol, but a drink at the Cellar Bar of the American Colony Hotel is a signature experience every bit as essential as a stroll along the Via Dolorosa. It's the place to meet UN officials, international correspondents. NGO workers and Palestinian entrepreneurs. Otherwise, the Kan Zaman garden restaurant at the Jerusalem Hotel serves Palestinian beers, wine and nargilehs (waterpipes).

CHILDREN

The Jerusalem Biblical Zoo (see p138) brings together all the animals that the Bible mentions as living in the Holy Land. It is beautifully designed and kids love it. The Bloomfield Science Museum is devoted to acquainting


children with science via lots of interactive exhibits. It's fun for adults too. In the Liberty Bell Gardens (Ha-Pa'amon), just south of the Bloomfield Gardens (see p121), an old railway carriage acts as a summer Puppet Theatre. The park itself is also very child friendly, with basketball courts, ping-pong tables and a rollerblade rink.

CINEMA

Jerusalem's cinemas screen both local Israeli films plus international and Hollywood hits. Non-Hebrew films are usually screened in the original language with subtitles. For mainstream fare, the best bet is the Gil cinema complex in the Malkha Mall in the southwest of the city. The Jerusalem Cinematheque on the slopes of the Hinnon Valley just outside the Old City walls, screens seasons of classics and retrospectives, as well as recent world cinema releases. Every July it hosts the Ierusalem Film Festival. Lev Smador in the German Colony is another quality arthouse cinema, specialising in European and independent films. The nearby Third Ear is a courtvard book. DVD and CD store that also screens films in its small auditorium.

MUSIC

The Henry Crown Concert Hall at the Jerusalem Centre for the Performing Arts is the major venue for classical performances and home to the Jerusalem Symphony



Creative advertising for the Cinematheque Film Festival

Orchestra, Organ and choral concerts are held regularly at the Church of the Dormition (see till 16) on Mount Zion while the YMCA and Ticho House host regular classical recitals by soloists and ensembles, and regular folk evenings. In East Jerusalem. the Kan Zaman restaurant has Friday night performances of classical Arabic music.

ROCK, POP & JAZZ

The city's premier live music venue is Yellow Submarine. which features nightly acts performing blues, jazz, rock and folk. It is in an industrial district south of the centre but it's only a short taxi ride from the Jaffa Road area. At the heart of West Jerusalem.

Syndrome also has nightly live blues, jazz and rock, while nearby Art-L lazz is the city's first dedicated jazz club. When the occasional big name plays town, the venue is the Sultan's Pool on Hebron Road a now-dry ancient reservoir, which, when not in use, resembles an abandoned quarry, just outside the city walls.

THEATRE & DANCE

The Jerusalem Centre for the Performing Arts is the city's largest and most active cultural centre. In addition to the main Sherover Theatre it has an additional three concert spaces and is a busy venue for both local and foreign productions. Smaller,

but housed in a beautifully renovated old Ottoman structure the Khan Theatre has two performance spaces. kept busy with a lively programme of international productions. The **Gerard** Bahar Performance Centre which is just west of central King George V Street, hosts regular theatre and dance events (it's the home of the respected Vertigo and Kombina dance companies) as well as occasional music concerts. Ha-Ma'abada (The Lab) is a beautifully designed modern performance space that is used for avant-garde theatre and dance. Over in East Jerusalem is Fl-Hakawati Palestinian National Theatre with performances in Arabic often of a political nature.

DIRFCTORY

BARS & PUBS

Armenian Tavern

79 Armenian Patriarchate Road, Armenian Ouarter. Old City. Map 3 B4. Tel (02) 627 3854.

Rarood

31 Jaffa Street, Nakhalat Shiva. West Jerusalem. Map 1 A3 Tel (02) 625 9081.

Cellar Bar

American Colony Hotel. 2 Louis Vincent Street. off Nablus Road, Fast Jerusalem. Map 1 C1. Tel (02) 627 9777.

Kan Zaman

Jerusalem Hotel, Nahlus Road, East Jerusalem. Map 1 C1.

Tel (02) 628 3282.

3 Hama'alot Street. West Jerusalem Tel (02) 625 3446.

Mona

12 Shmuel Ha-Nagid, West Jerusalem Tel (02) 622 2283.

Stardust

6 Rivlin Street, Nakhalat Shiva. West Jerusalem. Map 1 A3.

Tel (02) 622 2196.

CHILDREN

Bloomfield Science Museum

Hebrew University, Givat Ram West Jerusalem Tel (02) 654 4888

Jerusalem Biblical 700

Manahat West Jerusalem Tel (02) 675 0111.

Puppet Theatre

King David Street, West Jerusalem, Map 1 B5. Tel (02) 561 8514.

CINEMA

Malkha Mall, Manahat, West Jerusalem Tel (02) 678 8448

Jerusalem Cinematheque

11 Hebron Road, West Jerusalem, Map 1 B5. Tel (02) 565 4333.

Lev Smador

4 Lloyd George Street, German Colony, West Jerusalem. Tel (02) 561 8618.

Third Ear

8 Emek Refa'im Street, German Colony, West Jerusalem. Tel (02) 563 3093

MUSIC

Church of the Dormition

Mount Zion, Old City. Map 1 C5. Tel (02) 565 5330.

Henry Crown Concert Hall

Jerusalem Centre for the Performing Arts, 20 David Marcus Street, Rehavia. West Jerusalem

Tel (02) 560 5757. www.iso.co.il

Kan Zaman

See Bars & Pubs.

Ticho House

9 Ha-Ray Kook Street. West Jerusalem, Map 1 A2. Tel (02) 624 4168.

26 King David Street, West Jerusalem. Map 1 A4. Tel (02) 569 2692.

ROCK, POP & JAZZ

Art-L Jazz

9 Heleni Ha-Malka Street. Russian Compound, West Jerusalem, Map 1 A3. Tel (077) 962 0165.

Syndrome

18 Ben Hillel Street, West Jerusalem. Map 1 A3.

Vellow Submarine

13 Ha-Rechavim Street. Talpiot, West Jerusalem. Tel (02) 679 4040.

THEATRE & DANCE

Gerard Rahar Performance Centre

11 Rozalal Stroot Nakhla'ot, West Jerusalem. Tel (02) 625 1139.

Ha-Ma'abada (The Lab)

28 Hebron Road, West Jerusalem, Map 1 B5. Tel (02) 629 2000. www.maabada.org.il

El-Hakawati Palestinian National Theatre

El-Nuzha Street, East Jerusalem. Map 1 C1. Tel (02) 628 0957.

Jerusalem Centre for the Performing Arts

20 David Marcus Street, Rehavia, West Jerusalem Tel (02) 560 5757. www.jerusalem-theatre.

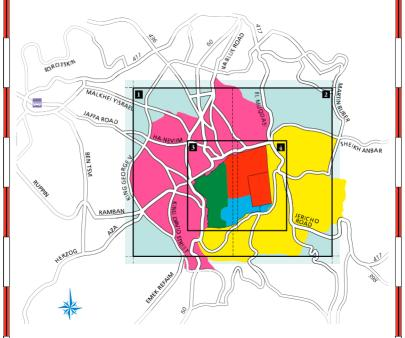
Khan Theatre

2 David Remez Square. West Jerusalem. Tel (02) 671 8281.

JERUSALEM STREET FINDER

he map references that are given throughout the Jerusalem chapters of this guide refer to the maps on the following pages. References are also given in the listings for hotels (see pp256–8) and restaurants (see pp272–4). Some of the many small streets and alleys may not be named on the maps. Many streets and monuments have two or even three names: one in Hebrew, one in Arabic and, occasionally, a commonly used English-language form,

too. What we call Damascus Gate is also known as Shaar Shkhem to Israelis and Bab el-Amud to Arabs. In this guide and on the following maps, where there is a sufficiently well-recognized English name, we have used it; otherwise, we have used the Arabic names for predominantly Arab areas (for example, the Muslim Quarter of the Old City) and Hebrew names for Jewish areas. Spellings in this guide may vary from those you see on street signs.



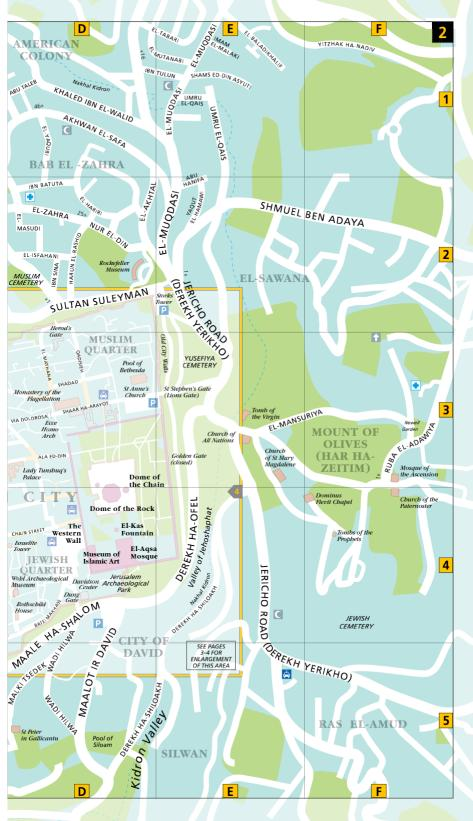
KEY TO JERUSALEM STREET FINDER			MAP ABOVE
Major sight	■ Mosque	0 metres	1000
Other sight	Route of Via Dolorosa	0 yards	1000
Other important building	IV Station of the Cross	_	
Bus station	A Police station	SCALE OF	
🔁 Taxi rank	✓ Post office	0 metres	250
P Parking	Hospital with casualty unit	0 yards	250
Tourist information	= City wall	- "	
Synagogue	Covered street	SCALE OF	
† Church	25» Street number	0 metres	100
		0 yards	100

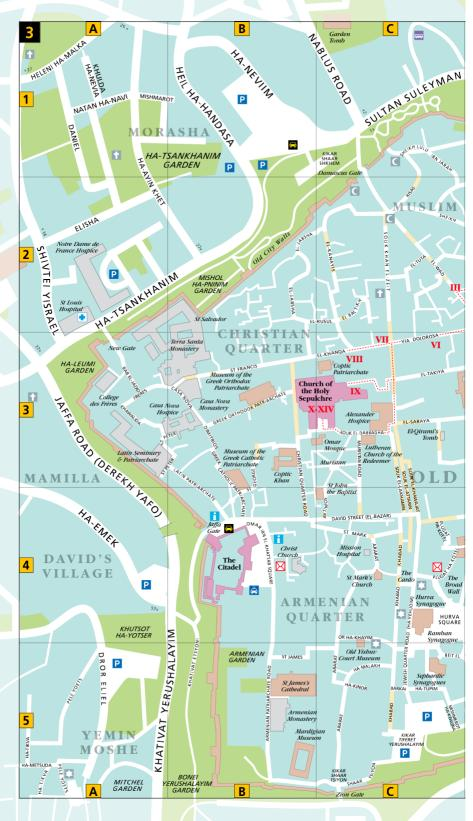
Α	Brenner 1 A5	see Jericho Road	Ezer Yoldot 1 A1
	Proad Wall 2 C4	Derekh Shkhem	Ezra 1 A1
Aba Sikra 1 B	Duri Landan 4 F4	see Nablus Road	Ezrat Yisrael 1 A2
Absalom's Tomb 4 F4			LZIAL IISIAEI I AZ
Abu Hanifa 2 E2	Burnt House 4 D4	Dhu Nuwas 1 A3	
Abu Taleb 1 D1		Dimitrios 3 B3	F
Abu Ubaida 1 C1		Disraeli 1 A5	-
		Dome of the	Freres 3 A3
	(ardo 1 CA	Ascension 4 E3	Friedman Abud 1 A1
Admon 1 B2	& 3 CA	Dome of the 2 D4	
Agron 1 A	Casa Nova 3 B3	Chain & 4 E3	
Akhad ha-Am 1 A			G
Akhwan el-Safa 2 D1	Casa Nova	Dome of the 2 D4	_
Ala ed-Din 2 Di	HOSDICE 3 A3	Rock & 4 E3	Galed 4 D5
	(asa Nova 1 C/	Dominus Flevit	Garden Tomb 1 C2
& 4 D3	Monastery & 3 R3	Chapel 2 F4	& 3 C1
Alexander 1 C3	Central Souk 3 C3	Dorot Rishonim 1 A3	Gate of
Hospice & 3 C			
Alkalai 1 A	Chain Gate 4 E3	Dror Eliel 1 B4	Darkness 4 E2
Alsheikh 1 A	(nain Street	& 3 A5	Gate of the
	Liario Bab 2 D4	Dung Gate 2 D4	Tribes 4 E2
Amelim 1 B1	el-Silsila) & 4 D4	& 4 D5	George Eliot 1 A4
American Colony	Christian Quarter 1 C3	4.755	Ghawanima 4 D2
Hotel 1 C1			Gimzo 1 B2
Antonia 4 E1	NOAU & 3 B3	E	
Ararat 3 C	L Church of	_	Gmul 1 B1
	All Nations 2 E3	Ecce Homo Arch 2 D3	Greek Catholic
Armenian 1 C		& 4 D2	Patriarchate
Garden & 3 B	the Baptist & 3 C3	Edelman 1 B1	Road 3 B3
Armenian 1 C4		Ein Yakov 1 B1	Greek Orthodox
Monastery & 3 B	Critici of 3t Mary		
	iviagualerie 2 E3		Patriarchate
Armenian	Church of the	El-Aqsa Mosque 4 E4	Road 3 B3
Patriarchate 1 C	DOMINION ICS	El-Baladi Khalif 2 E1	Gruzenberg 1 B3
Road & 3 B	Church of	El-Battikh 3 C2	
Ashkenazi 1 A1	the Holy 1 C3	El-Bazar	
Auerbuch 1 A1		see David Street	Н
Avigdori 1 A2	sepuicille & s bs		
	Church of the	El-Bustami 4 D1	Ha-Atsmaut
Avinoam Yellin 1 A1	raterroster 2 r4	El-Ghawanima	Garden 1 A4
Avodat Yisrael 1 A1	Church of the	Gate 4 D2	Ha-Besht 1 B1
Avraham	Redeemer 3 C3	El-Hamra 4 D2	Ha-Emek 1 B4
Mi-Slonim 1 B2		El-Hariri 2 D2	& 3 A4
	Ciricinatileque 100		
Avtimos 3 C	Citadel 1 C4	El-Hilal 4 D4	Ha-Gitit 4 D5
	& 3 B4	El-Isfahani 2 D2	Ha-Histadrut 1 A3
В	City of David 2 D5	Elisha 1 B3	Ha-Kharash 1 A2
_	& 4 E5	& 3 A2	Ha-Khavatselet 1 A2
Bab el-Hadid 4 D3		El-Jabsha 3 B2	Hakhnasat
Bab el-Jadid 3 A3	College des Frères 3 A3		
Baharan 1 A2	Conrad Schick 1 C2	El-Kanayis 3 C2	
Balfour 1 As	(onvent of the	El-Khalidiya 4 D3	Ha-Khoma
	Sisters of Jion 102	El-Khanqa 1 C3	ha-Shlishit 1 B2
Barkai 3 C	Contic Khan 3 R3	& 3 C3	Ha-Kinor 3 C5
Barquq 4 D2	Coptic Patriarchate 3 C3	El-Mansuriya 2 E3	Ha-Leumi 1 B3
Batei Makhase 2 D4		El-Masudi 2 D2	Garden & 3 A3
& 4 D	Cotton Merchants'	El-Mathana 2 D3	Hall of the Last
Batei Makhase	Gate 4 D3		
	Cotton Merchants'	& 4 D1	Supper 1 C5
Square 4 D5	IVIAIKEI 4 D3	El-Mawlawiya 4 D2	Ha-Maaravim 1 A4
Batei Varsha 1 A1		El-Muazamiya 4 E1	Ha-Malakh 3 C5
Beit David 1 A3		El-Muqdasi 2 E2	Ha-Masger 1 A2
Beit El 3 C5	D	El-Mutanabi 2 E1	Ha-Melakha 1 A2
Beit ha-Kneset 1 A3	Damascus Gate 1 C3	El-Qirami's Tomb 3 C3	Ha-Metsuda 1 B5
Beit ha-Shoeva 4 D	Dairiascas Gate 1 C3		& 3 A5
Beit Yisrael 1 B1	0.501	El-Rahbat 4 D2	
	Darner	El-Rusul 3 B2	Ha-Nagar 1 B1
Ben Amram 1 A1	W 3 A 1	El-Saraya 3 C3	Ha-Neviim 1 A2
Ben Hillel 1 A3		El-Tabari 2 E1	& 3 B1
Ben Maimon 1 A4	David Marcus 1 A5	El-Takiya 3 C3	Ha-Omer 4 D4
Ben Shimon 1 B4	David Street 1 C4	El-Tuta 3 C2	Ha-Radbaz 1 A1
Ben Sira 1 B3		El-Wad 1 C3	Haram esh-Sharif 2 D3
Ben Yehuda 1 A3	(=: = ::==::)		
		& 4 C2	& 4 E3
Bianchini 1 A3		El-Yaqubi 2 D1	Ha-Rav Adani 1 B1
Birenbaum 1 A2		Elyashar 1 A3	Ha-Rav Agan 1 A2
Blezer 1 A1		El-Zahra 2 D2	Ha-Rav Ashlag 1 A1
Blilius 1 A2	Derekh Haim-	Emet Le-Yakov 1 A1	Ha-Rav Kook 1 A2
Bloomfield	Barlev 1 B1	Emile Botta 1 B4	Ha-Rav Shmuel
Gardens 1 B		Eshtori ha-Farkhi 1 A1	
Bnai Brith 1 A2		Ethiopian Church 1 A2	Ha-Rokeakh 1 A2
Bonei	Derekh Yafo	Etyopya 1 A2	Har-Tsiyon 1 C5
Yerushalayim 1 C		Etyopya 1 A2 Even Yehoshua 1 A1	Har-Isiyon 1 C5 Ha-Run el-Rashid 2 D2
	see Jaffa Road		

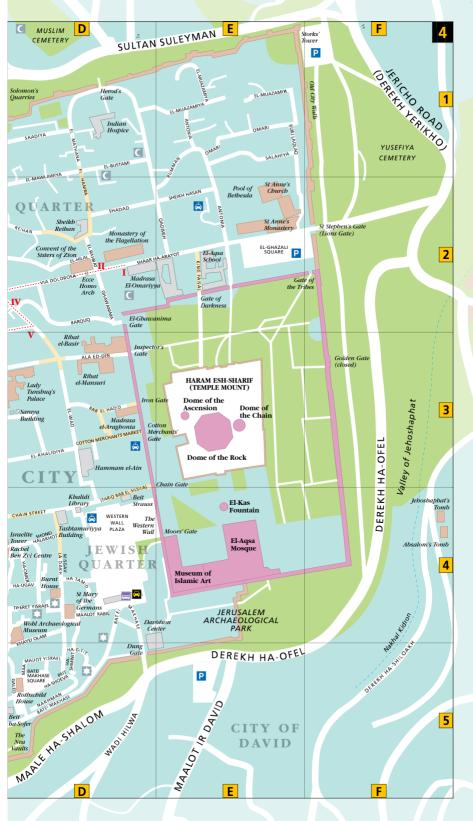
ets Khayim 1 A1 I	N 4 1 - 4		Notre Dame de	
CL3 Killayiiii IAI I				
	Maamadot			
gai 1 A1	Yisrael	4 D5	France Hospice	3 A2
giz 1 A2 1	Madrasa		Nur el-Din	2 D2
khmei Lublin 1 B1		4 D3		
		+ 03		
			0	
Walid 2 D1	el-Omariyya 4	4 D2	U	
idi Library 4 D4 1	Malki Tsedék :	2 D5	Old Yishuv Court	
,				3 C5
sandvits 1 A2 ľ	Mardigian	1 C5	Olifant	1 A5
idei Karlin 1 R1	Museum &	3 R5	Omari	4 E1
				3 C3
& 3 B5 1	Mekhoza	1 B2	Omar ibn el-	
				2 D4
rushalayim & 3 A5	Starim	1 A5	Oneg Shabat	1 B2
	Meyo ha-Matmid	1 Δ 3	Onhel	
				2 0.4
			Archaeological	2 D4
∕ei Adam 1 A2 │ ľ	Misgay la-Dakh 🛂	4 D4	Park &	4 E4
				3 C4
sed	Shaananim	1 B5	Otsar ha-Sfarim	1 B2
Avraham 1 A1 1	Mishmarot	1 C2		
and the second s				
		3 A I	D	
rat Mishnayot 1 B2 📗 🛚	Mishmerot ha-		r	
rat Shas 1 B2	Kehuna	3 C5	Peat ha-Shulkhan	1 A1
				1 B4
vevei Tsiyon 1 A5	Garden &:	3 B2	&	3 A5
			Peres	1 A2
khal Kidron	Monastery of the 2	2 D3	Plugat ha-Kotel	3 C4
			Pool of Retherda	2 02
r I zahal 1 B3 I	Monbaz	1 B2	&	4 E2
David Hotel 1 B4	Montefiore's		Prague	1 A2
		1 DE		1 A1
			i ii Kiiadasii	1 41
avid l	Moors' Gate	4 E4		
-Melekh) 1 B4 1	Moshe ve-Ester		_	
		4 D4	Ω	
		IBI		
e Hall of the	Mosque of the		Qadisien	2 D3
st Supper	Ascension	2 F3	&	4 E2
		2 F3		
	Mount of Olives			
George V 1 A2 I	Mount Zion	1 C5	D	
			R	
s' Tombs 1 C1	Muhammad	1 C5		4 42
s' Tombs 1 C1 1 sh 1 B3	Muhammad el-Salah	1 C5 1 C1	Rabi Akiva	1 A3
s' Tombs 1 C1 1 sh 1 B3	Muhammad el-Salah	1 C5		1 A3 1 B1
s' Tombs 1 C1 1 sh 1 B3	Muhammad el-Salah Muristan	1 C5 1 C1 1 C4	Rabi Akiva Rabi Shlomo	
s' Tombs 1 C1 I sh 1 B3 der 1 C1 I	Muhammad el-Salah Muristan & :	1 C5 1 C1 1 C4 3 C3	Rabi Akiva Rabi Shlomo Rachel Ben	1 B1
s' Tombs 1 C1 I sh 1 B3 der 1 C1 I	Muhammad el-Salah Muristan & :	1 C5 1 C1 1 C4	Rabi Akiva Rabi Shlomo Rachel Ben Zvi Centre	1 B1 4 D4
s' Tombs 1 C1	Muhammad el-Salah Muristan & :	1 C5 1 C1 1 C4 3 C3	Rabi Akiva Rabi Shlomo Rachel Ben	1 B1
s' Tombs 1 C1	Muhammad el-Salah Muristan &: Muristan Road Museum of	1 C5 1 C1 1 C4 3 C3 3 C3	Rabi Akiva Rabi Shlomo Rachel Ben Zvi Centre Ramban	1 B1 4 D4 1 C4
s' Tombs 1 C1	Muhammad el-Salah Muristan &: Muristan Road Museum of Islamic Art	1 C5 1 C1 1 C4 3 C3	Rabi Akiva Rabi Shlomo Rachel Ben Zvi Centre Ramban Synagogue &	1 B1 4 D4 1 C4 3 C4
s' Tombs 1 C1	Muhammad el-Salah Muristan & Muristan Road Museum of Islamic Art Museum of the	1 C5 1 C1 1 C4 3 C3 3 C3	Rabi Akiva Rabi Shlomo Rachel Ben Zvi Centre Ramban Synagogue & Rapaport	1 B1 4 D4 1 C4 3 C4 1 B1
s' Tombs 1 C1	Muhammad el-Salah Muristan &: Muristan Road Museum of Islamic Art	1 C5 1 C1 1 C4 3 C3 3 C3	Rabi Akiva Rabi Shlomo Rachel Ben Zvi Centre Ramban Synagogue &	1 B1 4 D4 1 C4 3 C4
s' Tombs 1 C1	Muhammad el-Salah Muristan Muristan Road Museum of Islamic Art Museum of the Greek Catholic	1 C5 1 C1 1 C4 3 C3 3 C3 4 E4	Rabi Akiva Rabi Shlomo Rachel Ben Zvi Centre Ramban Synagogue & Rapaport Reem	1 B1 4 D4 1 C4 3 C4 1 B1 1 B1
s' Tombs 1 C1	Muhammad el-Salah Muristan &: Muristan Road Museum of Islamic Art Museum of the Greek Catholic Patriarchate	1 C5 1 C1 1 C4 3 C3 3 C3	Rabi Akiva Rabi Shlomo Rachel Ben Zvi Centre Ramban Synagogue & Rapaport Reem Reichman	1 B1 4 D4 1 C4 3 C4 1 B1 1 B1 1 B1
s' Tombs 1 C1	Muhammad el-Salah Muristan 84 Muristan Road Museum of Islamic Art Museum of the Greek Catholic Patriarchate Museum of the	1 C5 1 C1 1 C4 3 C3 3 C3 4 E4	Rabi Akiva Rabi Shlomo Rachel Ben Zvi Centre Ramban Synagogue & Rapaport Reem Reichman Reshit Khokhma	1 B1 4 D4 1 C4 3 C4 1 B1 1 B1 1 B1
s' Tombs 1 C1	Muhammad el-Salah Muristan &: Muristan Road Museum of Islamic Art Museum of the Greek Catholic Patriarchate	1 C5 1 C1 1 C4 3 C3 3 C3 4 E4	Rabi Akiva Rabi Shlomo Rachel Ben Zvi Centre Ramban Synagogue & Rapaport Reem Reichman	1 B1 4 D4 1 C4 3 C4 1 B1 1 B1 1 B1
s' Tombs	Muhammad el-Salah Muristan & Muristan Road Museum of Islamic Art Museum of the Greek Catholic Patriarchate Museum of the Greek Orthodox	1 C5 1 C1 1 C4 3 C3 3 C3 4 E4 3 B3	Rabi Akiva Rabi Shlomo Rachel Ben Zvi Centre Ramban Synagogue & Rapaport Reem Reichman Reshit Khokhma	1 B1 4 D4 1 C4 3 C4 1 B1 1 B1 1 B1
s' Tombs 1 C1 sh 1 B3 der 1 C1 sh 1 C1	Muhammad el-Salah Muristan & Muristan Road Museum of Islamic Art Museum of the Greek Catholic Patriarchate Museum of the Greek Orthodox	1 C5 1 C1 1 C4 3 C3 3 C3 4 E4	Rabi Akiva Rabi Shlomo Rachel Ben Zvi Centre Ramban Synagogue & Rapaport Reem Reichman Reshit Khokhma Risas Rivlin	1 B1 4 D4 1 C4 3 C4 1 B1 1 B1 1 B1 1 A1 3 C2
s' Tombs 1 C1 sh 1 B3 der 1 C1 sh 1 B3 der 1 C1 sh 1 C	Muhammad el-Salah Muristan & Muristan Road Museum of Islamic Art Museum of the Greek Catholic Patriarchate Museum of the Greek Orthodox	1 C5 1 C1 1 C4 3 C3 3 C3 4 E4 3 B3	Rabi Akiva Rabi Shlomo Rachel Ben Zvi Centre Ramban Synagogue & Rapaport Reem Reichman Reshit Khokhma Risas Rivlin Rockefeller	1 B1 4 D4 1 C4 3 C4 1 B1 1 B1 1 A1 3 C2 1 A3
s' Tombs 1 C1 sh 1 B3 der 1 C1 sh 1 B4	Muhammad el-Salah Muristan & Muristan Road Museum of Islamic Art Museum of the Greek Catholic Patriarchate Museum of the Greek Orthodox Patriarchate	1 C5 1 C1 1 C4 3 C3 3 C3 4 E4 3 B3	Rabi Akiva Rabi Shlomo Rachel Ben Zvi Centre Ramban Synagogue & Rapaport Reem Reichman Reshit Khokhma Risas Rivlin Rockefeller Museum	1 B1 4 D4 1 C4 3 C4 1 B1 1 B1 1 B1 1 A1 3 C2
s' Tombs 1 C1 sh 1 B3 der 1 C1 sh 1 C1	Muhammad el-Salah Muristan & Muristan Road Museum of Islamic Art Museum of the Greek Catholic Patriarchate Museum of the Greek Orthodox	1 C5 1 C1 1 C4 3 C3 3 C3 4 E4 3 B3	Rabi Akiva Rabi Shlomo Rachel Ben Zvi Centre Ramban Synagogue & Rapaport Reem Reichman Reshit Khokhma Risas Rivlin Rockefeller	1 B1 4 D4 1 C4 3 C4 1 B1 1 B1 1 A1 3 C2 1 A3
s' Tombs 1 C1 sh 1 B3 der 1 C1 sh 1 B4 bereit and 3 B3 sh 1 B4 bereit and 3 B3 sh 1 B4 bereit and 1 B1 yttskhak bereit and 1 A1 sh 1 B4 bereit and 1 B1 yttskhak bereit and 1 A1 sh 1 B4 bereit and 1 B1 yttskhak b1 yttskhak b1 yttskhak b1 yttskhak b1 yttskhak b1 yttskhak b1 b1 yttskhak b1 yttskha	Muhammad el-Salah Muristan 8 Muristan Road Museum of Islamic Art Museum of the Greek Catholic Patriarchate Museum of the Greek Orthodox Patriarchate	1 C5 1 C1 1 C4 3 C3 3 C3 4 E4 3 B3	Rabi Akiva Rabi Shlomo Rachel Ben Zvi Centre Ramban Synagogue & Rapaport Reem Reichman Reshit Khokhma Risas Rivlin Rockefeller Museum Rokakh	1 B1 4 D4 1 C4 3 C4 1 B1 1 B1 1 A1 3 C2 1 A3
s' Tombs 1 C1 sh 1 B3 der 1 C1 sh 1 B3 der 1 C1 sh 1 C	Muhammad el-Salah Muristan 8. Muristan Road Museum of Islamic Art Museum of the Greek Catholic Patriarchate Museum of the Greek Orthodox Patriarchate	1 C5 1 C1 1 C4 3 C3 3 C3 4 E4 3 B3	Rabi Akiva Rabi Shlomo Rachel Ben Zvi Centre Ramban Synagogue & Rapaport Reem Reichman Reshit Khokhma Risas Rivlin Rockefeller Museum Rokakh Rothschild House	1 B1 4 D4 1 C4 3 C4 1 B1 1 B1 1 A1 3 C2 1 A3 2 D2 1 B1 2 D4
s' Tombs 1 C1 sh 1 B3 der 1 C1 sh 1 B4 bereit and 3 B3 sh 1 B4 bereit and 3 B3 sh 1 B4 bereit and 1 B1 yttskhak bereit and 1 A1 sh 1 B4 bereit and 1 B1 yttskhak bereit and 1 A1 sh 1 B4 bereit and 1 B1 yttskhak b1 yttskhak b1 yttskhak b1 yttskhak b1 yttskhak b1 yttskhak b1 b1 yttskhak b1 yttskha	Muhammad el-Salah Muristan 8 Muristan Road Museum of Islamic Art Museum of the Greek Catholic Patriarchate Museum of the Greek Orthodox Patriarchate N Nablus Road	1 C5 1 C1 1 C4 3 C3 3 C3 4 E4 3 B3	Rabi Akiva Rabi Shlomo Rachel Ben Zvi Centre Ramban Synagogue & Rapaport Reem Reichman Reshit Khokhma Risas Rivlin Rockefeller Museum Rokakh Rothschild House	1 B1 4 D4 1 C4 3 C4 1 B1 1 B1 1 A1 3 C2 1 A3
s' Tombs 1 C1 sh 1 B3 der 1 C1 sh 1 B3 der 1 C1 sh 1 C	Muhammad el-Salah Muristan Road Museum of Islamic Art Museum of the Greek Catholic Patriarchate Museum of the Greek Orthodox Patriarchate	1 C5 1 C1 1 C4 3 C3 3 C3 4 E4 3 B3 3 B3	Rabi Akiva Rabi Shlomo Rachel Ben Zvi Centre Ramban Synagogue & Rapaport Reem Reichman Reshit Khokhma Risas Rivlin Rockefeller Museum Rokakh Rothschild House	1 B1 4 D4 1 C4 3 C4 1 B1 1 B1 1 B1 1 A1 3 C2 1 A3 2 D2 1 B1 2 D4 4 D5
s' Tombs 1 C1 sh 1 B3 der 1 C1 sh 1 B3 der 1 C1 sh 1 C	Muhammad el-Salah Muristan & Muristan Road Museum of Islamic Art Museum of the Greek Catholic Patriarchate Museum of the Greek Orthodox Patriarchate N Nablus Road (Derekh Shkhem) &	1 C5 1 C1 1 C4 3 C3 3 C3 4 E4 3 B3 3 B3 3 B3	Rabi Akiva Rabi Shlomo Rachel Ben Zvi Centre Ramban Synagogue & Rapaport Reem Reichman Reshit Khokhma Risas Rivlin Rockefeller Museum Rokakh Rothschild House & Ruba el-Adawiya	4 D4 1 C4 3 C4 1 B1 1 B1 1 A1 3 C2 1 A3 2 D2 4 D5 2 F3
s' Tombs 1 C1 sh 1 B3 der 1 C1 sh 1 B3 der 1 C1 sh 1 Sh	Muhammad el-Salah Muristan & Muristan Road Museum of Islamic Art Museum of the Greek Catholic Patriarchate Museum of the Greek Orthodox Patriarchate N Nablus Road (Derekh Shkhem) & Nakhalat Shiva	1 C5 1 C1 1 C4 3 C3 3 C3 4 E4 3 B3 3 B3 1 C2 3 C1 1 A3	Rabi Akiva Rabi Shlomo Rachel Ben Zvi Centre Ramban Synagogue & Rapaport Reem Reichman Reshit Khokhma Risas Rivlin Rockefeller Museum Rokakh Rothschild House & Ruba el-Adawiya Rumman	1 B1 4 D4 1 C4 3 C4 1 B1 1 B1 1 B1 1 A1 3 C2 1 A3 2 D2 1 B1 2 D4 4 D5
s' Tombs 1 C1 sh 1 B3 der 1 Sanctuary Patriarchate ad 3 B3 sh 1 Sanctuary Patriarchate 3 A3 Dayan 1 B1 Yitskhak berditchev 1 A1 sh 1 by Bell s Gate see	Muhammad el-Salah Muristan 8 Muristan Road Museum of Islamic Art Museum of the Greek Catholic Patriarchate Museum of the Greek Orthodox Patriarchate N Nablus Road (Derekh Shkhem) Nakhalat Shiva	1 C5 1 C1 1 C4 3 C3 3 C3 4 E4 3 B3 3 B3 3 B3	Rabi Akiva Rabi Shlomo Rachel Ben Zvi Centre Ramban Synagogue & Rapaport Reem Reichman Reshit Khokhma Risas Rivlin Rockefeller Museum Rokakh Rothschild House & Ruba el-Adawiya Rumman Rusman Russian	1 B1 4 D4 1 C4 3 C4 1 B1 1 B1 1 A1 3 C2 1 A3 2 D2 4 D5 2 F3
s' Tombs 1 C1 sh 1 B3 der 1 C1 sh 1 B3 der 1 C1 sh 1 Sh	Muhammad el-Salah Muristan 8 Muristan Road Museum of Islamic Art Museum of the Greek Catholic Patriarchate Museum of the Greek Orthodox Patriarchate N Nablus Road (Derekh Shkhem) 8 Nakhalat Shiva Nakhal Kidron	1 C5 1 C1 1 C4 3 C3 3 C3 4 E4 3 B3 3 B3 3 B3 1 C2 3 C1 1 A3 2 E4	Rabi Akiva Rabi Shlomo Rachel Ben Zvi Centre Ramban Synagogue & Rapaport Reem Reichman Reshit Khokhma Risas Rivlin Rockefeller Museum Rokakh Rothschild House & Ruba el-Adawiya Rumman Rusman Russian	4 D4 1 C4 3 C4 1 B1 1 B1 1 B1 1 A1 3 C2 1 B1 2 D4 4 D5 4 E1
s' Tombs 1 C1 sh 1 B3 der 1 C1 sh 1 B3 der 1 C1 sh 1 C	Muhammad el-Salah Muristan Road Muristan Road Museum of Islamic Art Museum of the Greek Catholic Patriarchate Museum of the Greek Orthodox Patriarchate N Nablus Road (Derekh Shkhem) & Nakhalat Shiva Nakhalat Kidron &	1 C5 1 C1 1 C1 1 C4 3 C3 3 C3 3 C3 4 E4 4 E4 3 B3 3 B3 1 C2 3 C1 1 A3 2 E4 4 F4	Rabi Akiva Rabi Shlomo Rachel Ben Zvi Centre Ramban Synagogue & Rapaport Reem Reichman Reshit Khokhma Risas Rivlin Rockefeller Museum Rokakh Rothschild House & Ruba el-Adawiya Rumman	1 B1 4 D4 1 C4 3 C4 1 B1 1 B1 1 A1 3 C2 1 A3 2 D2 4 D5 2 F3
s' Tombs	Muhammad el-Salah Muristan & Muristan Road Museum of Islamic Art Museum of the Greek Catholic Patriarchate Museum of the Greek Orthodox Patriarchate N Nablus Road (Derekh Shkhem) Nakhalat Shiva Nakhalat Kidron & Nakhman	1 C5 1 C1 1 C4 3 C3 3 C3 4 E4 3 B3 3 B3 3 B3 1 C2 3 C1 1 A3 2 E4	Rabi Akiva Rabi Shlomo Rachel Ben Zvi Centre Ramban Synagogue & Rapaport Reem Reichman Reshit Khokhma Risas Rivlin Rockefeller Museum Rokakh Rothschild House & Ruba el-Adawiya Rumman Rusman Russian	4 D4 1 C4 3 C4 1 B1 1 B1 1 B1 1 A1 3 C2 1 B1 2 D4 4 D5 4 E1
s' Tombs	Muhammad el-Salah Muristan Road Museum of Islamic Art Museum of the Greek Catholic Patriarchate Museum of the Greek Orthodox Patriarchate N Nablus Road (Derekh Shkhem) Nakhalat Shiva Nakhalat Kidron & Nakhman Nakhman	1 C5 1 C1 1 C1 1 C4 3 C3 3 C3 3 C3 4 E4 4 E4 3 B3 3 B3 1 C2 3 C1 1 A3 2 E4 4 F4	Rabi Akiva Rabi Shlomo Rachel Ben Zvi Centre Ramban Synagogue & Rapaport Reem Reichman Reshit Khokhma Risas Rivlin Rockefeller Museum Rokakh Rothschild House & Ruba el-Adawiya Rumman Russian Compound	4 D4 1 C4 3 C4 1 B1 1 B1 1 B1 1 A1 3 C2 1 B1 2 D4 4 D5 4 E1
s' Tombs	Muhammad el-Salah Muristan Road Museum of Islamic Art Museum of the Greek Catholic Patriarchate Museum of the Greek Orthodox Patriarchate N Nablus Road (Derekh Shkhem) Nakhalat Shiva Nakhalat Kidron & Nakhman Nakhman	1 C5 1 C1 1 C1 1 C4 3 C3 3 C3 3 C3 4 E4 3 B3 3 B3 1 C2 3 C1 1 L3 2 E4 4 F4 4 L5	Rabi Akiva Rabi Shlomo Rachel Ben Zvi Centre Ramban Synagogue & Rapaport Reem Reichman Reshit Khokhma Risas Rivlin Rockefeller Museum Rokakh Rothschild House & Ruba el-Adawiya Rumman Russian Compound	4 D4 1 C4 3 C4 1 B1 1 B1 1 B1 1 A1 3 C2 1 B1 2 D4 4 D5 4 E1
s' Tombs 1 C1 sh 1 B3 der 1 C1 sh 1 B3 der 1 C1 sh 1 B3 der 1 C1 sh 1 Sh	Muhammad el-Salah Muristan Road Museum of Islamic Art Museum of the Greek Catholic Patriarchate Museum of the Greek Orthodox Patriarchate N Nablus Road (Derekh Shkhem) Nakhalat Shiva Nakhalat Kidron Nakhman Nakhman Mi-Braslav	1 C5 1 C1 1 C1 1 C4 3 C3 3 C3 4 E4 3 B3 3 B3 3 B3 1 C2 3 C1 1 LA3 2 E4 4 F4 4 D5 1 LA1	Rabi Akiva Rabi Shlomo Rachel Ben Zvi Centre Ramban Synagogue & Rapaport Reem Reichman Reshit Khokhma Risas Rivlin Rockefeller Museum Rokakh Rothschild House & Ruba el-Adawiya Rumman Russian Compound	1 B1 4 D4 1 C4 3 C4 1 B1 1 B1 1 A1 3 C2 1 B1 2 D4 4 D5 2 F3 4 E1 1 B3
s' Tombs 1 C1 sh 1 B3 der 1 C1 sh 1 B3 der 1 C1 sh 1 Sh	Muhammad el-Salah Muristan & Muristan Road Museum of Islamic Art Museum of the Greek Catholic Patriarchate Museum of the Greek Orthodox Patriarchate N Nablus Road (Derekh Shkhem) & Shkhem) Nakhalat Shiva Nakhalat Kidron & Wakhman Makhman mi-Braslav Nakhon	1 C5 1 C1 1 C4 3 C3 3 C3 3 C3 4 E4 4 E4 3 B3 3 B3 1 C2 3 C1 1 LA3 2 E4 4 F4 4 D5	Rabi Akiva Rabi Shlomo Rachel Ben Zvi Centre Ramban Synagogue & Rapaport Reem Reichman Reshit Khokhma Risas Rivlin Rockefeller Museum Rokakh Rothschild House & Ruba el-Adawiya Rumman Russian Compound S Saadiya	1 B1 4 D4 1 C4 3 C4 1 B1 1 B1 1 A1 3 C2 1 B1 2 D2 2 F3 4 E1 1 B3
s' Tombs 1 C1 sh 1 B3 der 1 C1 sh 1 B3 der 1 C1 sh 1 Sh	Muhammad el-Salah Muristan & Muristan Road Museum of Islamic Art Museum of the Greek Catholic Patriarchate Museum of the Greek Orthodox Patriarchate N Nablus Road (Derekh Shkhem) & Shkhem) Nakhalat Shiva Nakhalat Kidron & Wakhman Makhman mi-Braslav Nakhon	1 C5 1 C1 1 C1 1 C4 3 C3 3 C3 4 E4 3 B3 3 B3 3 B3 1 C2 3 C1 1 LA3 2 E4 4 F4 4 D5 1 LA1	Rabi Akiva Rabi Shlomo Rachel Ben Zvi Centre Ramban Synagogue & Rapaport Reem Reichman Reshit Khokhma Risas Rivlin Rockefeller Museum Rokakh Rothschild House & Ruba el-Adawiya Rumman Russian Compound	1 B1 4 D4 1 C4 3 C4 1 B1 1 B1 1 A1 3 C2 1 B1 2 D2 2 F3 4 E1 1 B3
s' Tombs 1 C1 sh 1 B3 der 1 C1 sh 1 B3 der 1 C1 sh 1 Sh	Muhammad el-Salah Muristan & Muristan Road Museum of Islamic Art Museum of the Greek Catholic Patriarchate Museum of the Greek Orthodox Patriarchate N Nablus Road (Derekh Shkhem) Nakhalat Shiva Nakhalat Kidron & Nakhman Makhman mi-Braslav Nakhon Natan ha-Navi	1 C5 1 C1 1 C1 1 C4 3 C3 3 C3 3 C3 4 E4 4 E4 3 B3 3 B3 1 C2 3 C1 1 LA3 2 E4 4 F4 4 F4 4 F5 1 LA1 1 LA1	Rabi Akiva Rabi Shlomo Rachel Ben Zvi Centre Ramban Synagogue & Rapaport Reem Reichman Reshit Khokhma Risas Rivlin Rockefeller Museum Rokakh Rothschild House & Ruba el-Adawiya Rumman Russian Compound S Saadiya Sachs Van Paassen	1 B1 4 D4 1 C4 3 C4 1 B1 1 B1 1 B1 1 A1 3 C2 1 B1 2 D4 4 D5 2 F3 4 E1 1 B3
s' Tombs 1 C1 sh 1 B3 der 1 C1 sh 1 B3 der 1 C1 sh 1 Sh	Muhammad el-Salah Muristan Muristan Road Museum of Islamic Art Museum of the Greek Catholic Patriarchate Museum of the Greek Orthodox Patriarchate N N Nablus Road (Derekh Shkhem) Nakhalat Shiva Nakhalat Shiva Nakhalat Kidron & Nakhman Mi-Braslav Nakhon Natan ha-Navi	1 C5 1 C1 1 C4 3 C3 3 C3 3 C3 4 E4 3 B3 3 B3 1 C2 1 C1 1 A3 2 E4 4 F4 4 D5 1 A1 1 B5 3 A1	Rabi Akiva Rabi Shlomo Rachel Ben Zvi Centre Ramban Synagogue & Rapaport Reem Reichman Reshit Khokhma Risas Rivlin Rockefeller Museum Rokakh Rothschild House & Ruba el-Adawiya Rumman Russian Compound S Saadiya Sachs Van Paassen St Anne's Church	1 B1 4 D4 1 C4 3 C4 1 B1 1 B1 1 B1 1 A1 3 C2 1 B1 2 D4 4 D5 2 F3 4 E1 1 B3
s' Tombs 1 C1 sh 1 B3 der 1 C1 sh 1 B3 der 1 C1 sh 1 Sh	Muhammad el-Salah Muristan Road Muristan Road Museum of Islamic Art Museum of the Greek Catholic Patriarchate Museum of the Greek Orthodox Patriarchate N Nablus Road (Derekh Shkhem) & Nakhalat Shiva Nakhalat Shiva Nakhalat Kidron & Nakhman mi-Braslav Nakhon Natan ha-Navi & Natan ha-Navi & Nea Yaults	1 C5 1 C1 1 C4 3 C3 3 C3 3 C3 4 E4 3 B3 3 B3 1 C2 3 C1 1 C2 3 C1 1 L1 1 L2 4 L4 4 L5 1 L1 1 L3 1 L3 1 L3 1 L4 1 L4	Rabi Akiva Rabi Shlomo Rachel Ben Zvi Centre Ramban Synagogue & Rapaport Reem Reichman Reshit Khokhma Risas Rivlin Rockefeller Museum Rokakh Rothschild House & Ruba el-Adawiya Rumman Russian Compound S Saadiya Sachs Van Paassen St Anne's Church &	1 B1 4 D4 1 C4 3 C4 1 B1 1 B1 1 B1 1 A1 3 C2 1 B1 2 D4 4 D5 2 F3 4 E1 1 B3
s' Tombs 1 C1 sh 1 B3 der 1 C1 sh 1 B3 der 1 C1 sh 1 Sh	Muhammad el-Salah Muristan Road Muristan Road Museum of Islamic Art Museum of the Greek Catholic Patriarchate Museum of the Greek Orthodox Patriarchate N Nablus Road (Derekh Shkhem) & Nakhalat Shiva Nakhalat Shiva Nakhalat Kidron & Nakhman mi-Braslav Nakhon Natan ha-Navi & Natan ha-Navi & Nea Yaults	1 C5 1 C1 1 C4 3 C3 3 C3 3 C3 4 E4 3 B3 3 B3 1 C2 1 C1 1 C2 1 C2 1 C3 1 C4 1 C4	Rabi Akiva Rabi Shlomo Rachel Ben Zvi Centre Ramban Synagogue & Rapaport Reem Reichman Reshit Khokhma Risas Rivlin Rockefeller Museum Rokakh Rothschild House & Ruba el-Adawiya Rumman Russian Compound S Saadiya Sachs Van Paassen St Anne's Church	1 B1 4 D4 1 C4 3 C4 1 B1 1 B1 1 B1 1 A1 3 C2 1 B1 2 D4 4 D5 2 F3 4 E1 1 B3
s' Tombs	Muhammad el-Salah Muristan & Muristan Road Museum of Islamic Art Museum of the Greek Catholic Patriarchate Museum of the Greek Orthodox Patriarchate N Nablus Road (Derekh Shkhem) Nakhalat Shiva Nakhalat Kidron & Nakhman Makhman mi-Braslav Nakhon Natan ha-Navi & Shea Vaults Net Sold	1 C5 1 C1 1 C4 3 C3 3 C3 3 C3 4 E4 4 E4 3 B3 3 B3 1 C2 3 C1 1 A3 2 E4 4 4 D5 1 A1 1 B5 1 B3 3 A1 1 B3 1 B3	Rabi Akiva Rabi Shlomo Rachel Ben Zvi Centre Ramban Synagogue & Rapaport Reem Reichman Reshit Khokhma Risas Rivlin Rockefeller Museum Rokakh Rothschild House & Ruba el-Adawiya Rumman Russian Compound S Saadiya Sachs Van Paassen St Anne's Church & St Anne's	1 B1 4 D4 1 C4 3 C4 1 B1 1 B1 1 A1 3 C2 1 B1 2 D4 4 D5 4 E1 1 B3 4 E1 1 B3 4 E1
s' Tombs	Muhammad el-Salah Muristan & Muristan Road Museum of Islamic Art Museum of the Greek Catholic Patriarchate Museum of the Greek Orthodox Patriarchate Nablus Road (Derekh Shkhem) Nakhalat Shiva Nakhalat Shiva Nakhman Mi-Braslav Nakhman mi-Braslav Nakhon Natan ha-Navi Nea Vaults Netsivin New City Hall	1 C5 1 C1 1 C4 3 C3 3 C3 3 C3 4 E4 4 E4 3 B3 3 B3 1 C2 3 C1 1 A3 2 E4 4 F4 4 F4 4 F5 1 1 B3 3 A1 1 B3 3 A1 1 B3 1 B3 3 B3	Rabi Akiva Rabi Shlomo Rachel Ben Zvi Centre Ramban Synagogue & Rapaport Reem Reichman Reshit Khokhma Risas Rivlin Rockefeller Museum Rokakh Rothschild House & Ruba el-Adawiya Rumman Russian Compound S Saadiya Sachs Van Paassen St Anne's Monastery	1 B1 4 D4 1 C4 3 C4 1 B1 1 B1 1 B1 1 A1 3 C2 1 B1 2 D4 4 D5 2 F3 4 E1 1 B3
s' Tombs	Muhammad el-Salah Muristan Muristan Road Museum of Islamic Art Museum of the Greek Catholic Patriarchate Museum of the Greek Orthodox Patriarchate N Nablus Road (Derekh Shkhem) Nakhalat Shiva Nakhalat Shiva Nakhman mi-Braslav Nakhon Natan ha-Navi Nea Vaults Netsivin New City Hall New Gate	1 C5 1 C1 1 C4 3 C3 3 C3 3 C3 4 E4 4 E4 3 B3 3 B3 1 C2 3 C1 1 A3 2 E4 4 4 D5 1 A1 1 B5 1 B3 3 A1 1 B3 1 B3	Rabi Akiva Rabi Shlomo Rachel Ben Zvi Centre Ramban Synagogue & Rapaport Reem Reichman Reshit Khokhma Risas Rivlin Rockefeller Museum Rokakh Rothschild House & Ruba el-Adawiya Rumman Russian Compound S Saadiya Sachs Van Paassen St Anne's Church & St Anne's	1 B1 4 D4 1 C4 3 C4 1 B1 1 B1 1 A1 3 C2 1 B1 2 D4 4 D5 4 E1 1 B3 4 E1 1 B3 4 E1
	Walid 4 D4 Indiction of the provided Hall of the best Supper Set Hall of the set Supper Set Set Hall of the set Supper Set Hall of the set Supper Set	Walid 2 D1 dictionary 4 D4 dictionary 4 D4 dian 1 B2 didei Karlin 1 B1 divat Etsyoni 1 C4 dictionary 8 B5 divat 1 C5 didei Karlin 8 B5 didei Karlin 8 B5 divat 1 C5 didei Karlin 8 B5 didei Karlin 8 B5 didei Karlin 1 C5 di	Walid (di Library) 2 D1 di Library el-Omariyya 4 D2 dalki Tsedek 2 D5 dalki Tsedek 3 D5 despending Tsedening 3 D5 despending Tsedening 3 D4 despend	Walid 2 D1 di Library 4 D4 di Library 4 D4 han 1 B2 mandvits 1 B2 mandvits 1 A2 museum 8 3 B5 miscale Karlin 1 B1 museum 8 3 B5 metale Mokner 1 B2 metale Mokner Sfarim 1 A3 metale Mosher Sfarim 1 A3 mishale Mishale 1 A1 museum 8 3 B5 metale Mokner Sfarim 1 A5 metale Mokner Sfarim 1 A3 mishale Mishale Mishale Mishale Mosher 1 C2 metale Mosher 1 C2 metale Mosher 1 C2 metale Mosher 1 C2 metale Mosher 1 C3 metale Mosher 1 C4 metale Mosher 1 C4 metale Mosher 1 C5 metale Mosher 1 C6 metale Mosher 1 C6 metale Mosher 1 C6 metale Mosher 1 C6 metale Mosher 1 C7 metale Mosher 1 C6 metale Mosher 1 C7 metale M

St George (New City) 1 C1 St George (Old City) 3 B4 St George's	Shama 1 B4 Shamai 1 A3 Shams ed-Din Asyuti 2 E1 Sheikh Hasan 4 E2	Tariq Bab el-Silsila see Chain Street Tarmav Tashtamuriyya		Wohl Archaeologica Museum	al 2 D4 & 4 D4
Cathedral 1 C1 St Francis 1 C3	Sheikh Lulu 3 C1	Temple Mount see	4 D4	Yaavets	1 A2
& 3 B3	Sheikh Reihan 3 Ca	Haram esh-Shar		Yanai	1 B3
St James 3 B5	Shimon Ben	Terra Sancta	1 C3	Yaqut	
St James's 1 C4	Shatakh 1 A3 Shivtei Yisrael 1 B2	ivionastery &	3 B3	el-Hamawi	2 E2
Cathedral & 3 B5	& 3 A2	Tiferet Yisraei	4 D4	Yedidya Yekhezkel	1 B3
St Louis	Shlomo ha-Melekh 1 B	Ticno House	1 A2	Yemin Moshe	1 A1 1 B5
Hospital 3 A2 St Mark 3 C4	Shlomo Musayof 1 A1	TIKNO	1 A2	Yeshaayahu	1 A 1
St Mark's Church 3 C4	Shlomtsiyon	TOTTID OF THE	2 E3	Yitzhak	171
St Mary of the	ha-Maĺka 1 B3	Virgin Tombs of the	2 E3	Elkhanan	1 A5
Germans 4 D4	Shmuel ha-Navi 1 B1	Prophets	2 F4	Yitzhak	
St Peter 3 A3	Shmuel Ben	Tsyfanya	1 A1	ha-Nadiv	2 F1
St Peter in	Adaya 2 E2			YMCA	1 A4
Gallicantu 2 D5	Shomrei Emunim 1 B1			Yoel	1 A1
St Stephen's Gate 2 E3	Shonei Halakhot 4 D4	0		Yona	1 A1
(Lions Gate) & 4 F2	Shushan 1 B3 Smolenskin 1 A5	Ullilu el-Qais	2 E1	Yosef Karo	1 B1
Salah ed-Din 1 C2	Sokolov 1 A			Yosef Mizrakhi	1 B1
Salahiya 4 E1	Solomon's 1 C	3. /			
Salomon 1 A3	Quarries & 4 D1		2 E4	7	
Sephardic 1 C4	Sonnenfeld 1 B1	vancy or	4 F3	Zamenhof	
Synagogues & 3 C5	Souk el-Attarin 3 C	JCHOSHaphat G	1 C3	Zion Gate	1 A4 1 C5
Schindler's	Souk	via Boiorosa	3 C3	Zion Gale	& 3 C5
Tomb 1 C5	el-Dabbagha 3 C3				∝ 3 C3
Shaar ha-Arayot 4 D2	Souk	307			
Shaar Tsiyon 3 C5	el-Khawajat 3 C				
Shaarei Pina 1 A1	Souk el-Lakhamin 3 C		2 D5		
Shaarei Shamayim 1 B1	Souk Khan 1 C		4 D5		
Shadad 2 D3	el-Zeit & 3 C2		1 A4		
& 4 D2 Share Moshe 1 A2	Spitzer 1 B2		2 D4		
Shakham 1 A3	Strauss 1 A2 Sultan Suleman 2 D2	, , , , ,	4 D4		
Shalom Aleikhem 1 A5	& 3 C1	Plaza	4 D4		
JII AIGINI AIGINII I AS	α 3 C	Haza	4 04		













THE HOLY LAND Region by Region



THE HOLY LAND AT A GLANCE 162–163
THE COAST & GALILEE 164–185
THE DEAD SEA & THE NEGEV DESERT 186–205
WESTERN JORDAN 206–235
THE RED SEA & SINAI 236–249

The Holy Land at a Glance

The Holy Hand is rich in historical sights far beyond its biblical associations. In Petra it has one of the most unusual and magical ruined cities in the world, and the Roman-era remains at sites such as Jerash in Jordan and Beth Shean in northern Israel are similarly stunning. The scenery that the visitor encounters while travelling can also be dramatic, especially in the region of the Dead Sea (a geographic marvel in itself) and in the Sinai peninsula. Off the coast of Sinai, the Red Sea conceals underwater scenery every bit as spectacular as that on dry land.



Waterfront at Jaffa, a virtual suburb of Tel Aviv and a favourite place for city-dwellers to dine at weekends

THE DEAD SEA AND THE NEGEV DESERT (See pp 186 - 205)



Beautiful sandstone cloisters at the Church of the Nativity in Bethlehem

THE RED SEA AND SINAI (See pp236-249)



St Catherine's Monastery, Sinai, one of the world's oldest continuously functioning monasteries







View from the shore of the Sea of Galilee, rich in associations with the miracles and teachings of Jesus Christ



The ruined main street of Jerash, the best-preserved Roman city in the Holy Land





The incredible shaping of the landscape in the carved rock façades of Petra



The mountaintop fortress of Masada on the Dead Sea, the most visited site in Israel after Jerusalem

0 kilometres 50 0 miles 50



THE COAST AND GALILEE

fertile corridor squeezed between the sea and the desert, this is the Promised Land of the Old Testament. The green hills and fresh waters of Galilee provided the setting for many episodes in the early life and ministry of Christ. Beside all its religious associations this is very much a secular paradise too, the heartland of modern Israel and a sun-drenched scenic magnet for tourists.

The wealth of ancient sites along this stretch of coast bears witness to the fact that for centuries this has been an important land corridor connecting Africa, Europe and Asia. The great empires of ancient Egypt to the south and Assyria and Babylon to the east met here in trade and battle. Later, the Romans exploited this coastline with the laving of a great highway, the Via Maris, and Herod built a magnificent port in Caesarea (see p176), one of the grandest and most important in the eastern Mediterranean. Ports such as this formed the nuclei of the Latin Kingdoms when the Crusaders came conquering in the Middle Ages. The Muslim Arabs eventually drove out the Christian knights but their legacy remains in some superb muscular architecture, especially at Akko,

which retains one of the most charming old towns in the whole of the Holy Land. When in the 19th century the first major waves of Jewish immigrants began arriving, it was on the fertile coastal plains and rolling hills of Galilee that they chose to settle. They planted wheat and cotton in the fields, orange groves and vineyards on the slopes, and cities overlooking the sea. The capital they founded. Tel Aviv. has become a vibrant centre of culture and commerce, while Haifa. attractively tumbling down Mount Carmel to the sea, is a thriving economic powerhouse. Inland Galilee remains rural and idyllic, equally pleasing to pilgrims on the trail of Christ and to seekers after relaxation and the picturesque.



The harbour at Akko, stronghold of the Crusaders and one of the Holy Land's best preserved old cities

Exploring the Coast and Galilee

Northern Israel is arguably the most attractive region in the Holy Land. The coast has long white sandy beaches. while Galilee is a landscape of rolling green hills, forested valleys and clear freshwater lakes. The Golan even has mountains that are capped with snow for part of each year. Places of interest include the hillton lewish holy town of Safed, Nazareth, traditionally held to be where Iesus spent his childhood, and many fine archaeological sites, including Crusader castles and Roman towns. With such a concentration of beauty spots and picturesque vistas, this is an area ideally explored by car.

SIGHTS AT A GLANCE

Akko pp178-9 Belvoir Castle @ Beth Alpha 🚯

Beth Shean @ Caesarea 2

Capernaum 10 Golan Heights 3 Haifa and Mount Carmel 6

Megiddo 🚯 Nazareth 6 Safed

Sea of Galilee pp182–3 🧿 Tabkha 🚯 Tel Aviv pp168-73

Tiberias 12



Herod the Great's port of Caesarea, now an impressive set of ruins beside the sea

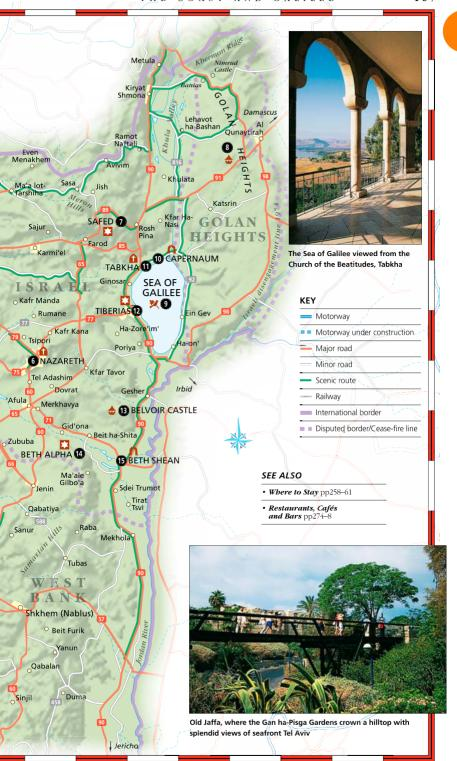
GETTING AROUND

Jerusalem and Tel Aviv are linked by a good motorway. Buses depart roughly every 15 minutes and the journey takes less than an hour. Northbound services along the coastal highway from Tel Aviv to Caesarea and Haifa are only slightly less frequent. Trains link Tel Aviv and Jerusalem, and there is a coastal line from Tel Aviv to Nahariya.



0 kilometres

20



Tel Aviv o

Tel Aviv represents the modern face of the Iewish state - a brash, confident centre of commerce and contemporary culture. It is also a true Mediterranean resort city, with a long, sandy beach fringed by cafés. bars and shops. Away from the seafront are gracious palm-filled avenues, lined with elegant buildings in the international Bauhaus style (see p171). All this has been created since 1909, when the Jewish National Fund purchased land among the dunes north of the old Arab port of Jaffa (see pp174-5) on which to build a new city, to be called Tel Aviv ("Hill of the Spring").

fl Museum of the Jewish Diaspora (Beit Ha-Tefutsoth)

University Campus, Gate 2, Klausner Street, Ramat Aviv. Tel (03) 640 8000. 10am-4pm Sun-Tue, Thu: 10am–6pm Wed; 9am–1pm Fri. 🕼

www.bh.org.il When it opened in 1978, this was regarded as one of the world's most innovative museums. It is still worth setting aside several hours to visit. Instead of showing historical artifacts, it uses thematically arranged dioramas. interactive displays and short videos to

illustrate aspects of life in the Iewish diaspora, past and present, throughout the world, and the influence of Iewish arts and literature on other cultures. One of the highlights is a display of beautifully made scale models of synagogues from various countries. The permanent

where Iews from around the world can trace their lineage. III Fretz Israel Museum

2 Haim Levanon, Ramat Aviv. Tel (03) 641 5244. 9am-3pm Sun-Thu: 10am-2nm Fri & Sat W www.eretzmuseum.org.il Built around the site of Tel Oasile, where excavations have revealed lavers of human habitation dating back to 1200 BC, this Museum of the Jewish Diaspora museum depicts the history and

collection is supplemented by

temporary exhibitions. There

is also a genealogy centre,

culture of the land of Israel. It comprises a number of themed pavilions, all containing permanent exhibitions. One has a very fine collection of ancient and Islamic-era glass; others are devoted to coins, ancient pottery, Judaica, copper mining,

postal history and philately, and to ancient crafts, with demonstrations by artisans. Additionally there's a square with a collection of beautiful mosaic floors from early synagogues, churches and mosques; an old olive oil press; a reconstructed flour mill; and a 1925 fire engine given by the city of New York to the Tel Aviv volunteer fire brigade in 1947.



Museum in northern Tel Aviv





Historical Jewish personages - part of a display at the Museum of the Jewish Diaspora



North of the centre, at the point at which the Yarkon River empties into the Mediterranean, Tel Aviv's port was developed in the late 1930s to lessen Jewish dependence on the Arab port of Jaffa. It was

SIGHTS AT A GLANCE

Beachfront Promenade ①
Bialik Street ③
Dizengoff Street ③
Eretz Israel Museum ②
Manshiye ⑫
Museum of the Jewish Diaspora (Beit Ha-Tefutsoth) ①
Neve Tzedek ⑪
Old Port ③
Rabin Square ⑥
Rothschild Avenue ⑪
Shalom Tower ⑩

Tel Aviv Museum of Art (7)

Yemenite Quarter (9)



HA.

RAKEVE

Key to Symbols see back flap

Synagogue

FLORENTIA

(11)

decommissioned in 1965, when bigger facilities were created in Ashdod to the south, and lay neglected for around 30 years until the site was revitalised in the 1990s. It is now a lively area of bars, cafés, restaurants, nightclubs and shops. There is even an antiques market on Saturdays.



A café on the boardwalk in the fashionable Old Port area

Many of the businesses are on the boardwalk facing the sea; many also have a view of the disused power plant just across the river, which serves as the venue for the Ha'aretz Art Festival every autumn.

⊞ Beachfront Promenade

A white-sand beach stretches right along the seafront of central Tel Aviv. backed by a long promenade. modern hotels and Miami-style condominiums. It is possible to walk all the way from the Old Port in the north down to Iaffa in the south (see pp174-5) along the promenade. At its northern end this takes the form of a big, rolling wooden

VISITORS' CHECKLIST

Road Map B3. M 370,000.

■ Ben Gurion, 22 km (14 miles)
SE. Arlosoroff Station,
Arlosoroff Rd, (03) 577 4000.

New Central Bus Station, Levinsky
St, (03) 639 4444 (local buses),
(03) 694 8888 (long-distance
buses). ↑ 7 Mendale Street,
(03) 570 7600. ☑ Beach Festival
(Jul & Aug). ☑ daily.

deck, which in parts gently undulates like sand dunes. This is a favourite area for fishermen and for wedding couples, who have their photographs taken with the Mediterranean Sea as a backdrop.

Further south, in the vicinity of Independence Park (Gan Ha-Atzmaut), there's a small children's playground. Beside this, a section of beach is screened off for the use of Orthodox Jews (men and women on different days).

The city centre stretch of beach is dominated by the huge, pink **Opera Towers**, with shops and restaurants at street level, and a distinctive stepped profile. The beach here is crowded all summer with sun-seekers and, after dark, with open-air concertand disco-goers. Strong sea currents mean that you should swim only where you see white flags. Red flags mean that it is dangerous; black flags that it is forbidden.



The beachfront parade in central Tel Aviv, part of a well-maintained promenade that stretches the length of the city

Exploring Tel Aviv

North central Tel Aviv is where the money is. Visit Basel Street for chic cafés and boutiques. The real heart of the city, however, lies south of Ben Gurion Avenue, which is named for Israel's first prime minister (see p53); his former home at No. 17 is now a museum. The main streets run north–south and are Ben Yehuda Street and Dizengoff Street (see below), both of which run almost the whole length of the city centre. South again is the Yemenite Quarter and the districts of Manshiye and Neve Tzedek, which are some of the oldest parts of Tel Aviv.



Dizengoff Square with a performing fountain at its centre

T Dizengoff Street

The city's main shopping street is named after Tel Aviv's first mayor. Meir Dizengoff. It is at its liveliest around the junction with Frishmann Street, where there are plenty of street cafés with pavement seating and a large branch of the Israeli chain bookstore Steimetzky's, Also here is the Bauhaus Center. which is dedicated to raising awareness of Tel Aviv's unique architectural heritage (see p171). To this end, the Center runs two-hour Englishlanguage tours at 10am each Friday visiting some of the city's Bauhaus buildings.

One block south of the Bauhaus Center is **Dizengoff Square**, an irregularly shaped concrete platform raised above a traffic underpass. It sports a drum-like fountain by Israeli artist Yaakov Agam that has water jets programmed to perform hourly light and music shows. At the weekend, the square is host to a flea market. On the east side are two beautifully renovated Bauhaus buildings, one of which is now the **Hotel**

Cinema Eden; it's possible to take the elevator up to the fifth-floor roof terrace to enjoy the city views.

M Bauhaus Center

99 Dizengoff Street. *Tel* (03) 522 0249. 10am–7:30pm Sun–Thu; 10am–2:30pm Fri.

Rabin Square

A large, rectangular plaza in the eastern part of central Tel Aviv, Rabin Square is overlooked by **City Hall**, a brutal concrete block that is only slightly softened by



Modern large-scale sculpture outside the Tel Aviv Museum of Art

having its windows painted in different colours. The square is a venue for demonstrations celebrations and concerts. It was at one such gathering – a peace rally on 4 November 1995 - that the then Israeli Prime Minister Yitzhak Rabin was assassinated. The basalt stones of the Rahin Memorial on Ibn Givrol Street, beside City Hall, occupy the very spot where he was shot. Nearby is a wall covered with graffiti drawn by mourning citizens and now preserved behind glass.

At the centre of the square is another memorial, the Monument of Holocaust and Resistance, a huge glass and iron structure erected in the 1970s and designed by well-known and often controversial Israeli artist Yigal Tumarkin.

There are some good shops on the west side of the square, notably Tola'at Seferim, a bookshop with a pleasant café, and Mayu, a youthful fashion boutique. Across on the east side is Brasserie, an excellent Art Deco, French-style restaurant.

ITI Tel Aviv Museum of Art

27 Ha-Melekh Shaul Avenue. **Tel** (03) 607 7000. 10am-4pm

Mon, Wed, Sat; 10-10pm Tue, Thu;

10am-2pm Fri.

www.tamuseum.com Israel's most important collection of 19th- and 20thcentury art includes works representing the major trends of modernism: Impressionism (Degas, Renoir, Monet), Post-Impressionism (Van Gogh, Gauguin, Cézanne), Cubism (Braque, Leger, Metzinger) and Surrealism (Miró), as

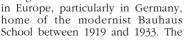
well as key pieces by Pablo Picasso. Other works range from 17th-century Flemish to modern Israeli. In addition to the permanent collections, there are excellent temporary exhibitions. A ticket also covers entrance to the Helena Rubenstein Pavilion

Rubenstein Pavilion on Habima Square, where additional contemporary art

shows are held.

Tel Aviv's Bauhaus Architecture

Tel Aviv has the world's largest assemblage of buildings in the International Modern style, also known as Bauhaus. Altogether there are some 4,000 examples within the city. These buildings, largely erected in the 1930s and 1940s, were designed by immigrant architects trained





Rounded balconies on a Bauhaus building

simplicity and functionality of the style, which aimed to unify art with technology, was considered highly appropriate to the socialist ideals of Zionism that underpinned the founding of the new city. In 2003, Tel Aviv's unique

konies on building and bountiful Bauhaus legacy was recognised by the United Nations cultural agency UNESCO, who declared the "White City" on the

Mediterranean a World Heritage Site.



Horizontals

Characteristics of Bauhaus architecture include asymmetrical façades with "ribbons" of windows running horizontally. Balconies are often curbed and have overhanging ledges to provide shade for the rooms below.



Ships Some of the most striking buildings were inspired by the superstructure of the ships that brought the Jewish immigrants to Palestine. Windows shaped like maritime portholes are a common feature.




Where to look The highest concentration of Bauhaus buildings is on Rothschild Boulevard and neighbouring Ahad Ha'am Street. The Bauhaus Centre, on Dizengoff Street (see p170) is a source of books and information on the subject, as well as a place to find some unusual souvenirs.



Verticals The sole vertical element in the typical Bauhaus building is provided by the internal stairwell; this appears on the façade as a ladder-like arrangement of windows.



Rounded forms Although initially Bauhaus buildings were completely rectilinear, later architects began to introduce more rounded forms. This was decried by purists who regarded curves as heretical because of their supposed impracticality: "How do you hang a picture on a curved wall?" they asked.



Nahum Gutman's colourful, mosiac-covered fountain on Bialik Street

Bialik Street

Bialik is one of the city's most historic streets. At No. 14 is the Rubin Museum, the former residence of one of Israel's most famous painters. Reuven Rubin (1893-1974). It now contains a permanent collection of 45 of his works. as well as a historical archive of his life. Changing exhibits feature other Israeli artists A few doors along Bialik House (Beit Bialik) is the former home of Haim Nahman Bialik (1873-1934). Israel's national poet. The house has been kept as it was during Bialik's time, and includes a library and paintings by some of Israel's best-known artists.

At the end of the street is a striking mosaic-covered fountain by Nahum Gutman (see p173).

A little south of Bialik, Bezalel Street is home to a street market famed for cutprice fashion. South again, Sheinkin Street was a centre of alternative culture in the 1980s. That is no longer the case, but it still boasts many independent shops and cafés.

m Rubin Museum

14 Bialik Street. *Tel* (03) 525 5961.

10am–3pm Mon, Wed, Thu;
10am–8pm Tue; 11am–2pm Sat.

III Bialik House

22 Bialik Street. **Tel** (03) 525 4530. 9am–5pm Sun–Thu; 10:45am– 2pm Sat.

TYPE Yemenite Ouarter

A masterplan for Tel Aviv was drawn up by Scottish urban planner Sir Patrick Geddes at the request of Mayor Dizengoff in 1925. This influenced the growth of the city for decades to come. The Yemenite Quarter (Kerem Ha-Temanim). however, predates the Geddes plan, and its maze of small streets contrasts sharply with the orderly lavout of the rest of the city. The architecture also predates the arrival of the Bauhaus style that characterises much of the rest of Tel Aviv.

Here, buildings instead employ motifs from Classical, Moorish and Art Nouveau styles. This is most apparent on Nakhalat Binyamin Street, which boasts many curious, if slightly faded, examples of this eclectic

The street is especially worth visiting on Tuesdays and

architecture

Fridays, when it hosts a busy craft market. This is also one of the busiest nightlife streets, in particular the area around the junctions with Rothschild Avenue and Lilienblum Street.

The other local landmark is **Carmel Market** (open 8am– 5pm Sun–Fri), which is on Ha-Carmel Street and is the city's largest and busiest open-air market. It begins near the junction with Allenby Street with stalls selling cheap clothing and household items, before switching to fresh fish, meat, fruit and vegetables, spices and herbs, breads and biscuits, and nuts and seeds. Many of the side streets off Ha-Carmel specialise in different food produce.

∰ Shalom Tower

Observatory 9 Ahad Ha'am Street.

Tel (03) 517 7304. 10am-6:30pm
Sun-Thu; 10am-2pm Fri; 11am-4pm
Sat.

S

One block west of Nakhalat Binyamin Street, this austere, 1960s office building sits on the former site of Israel's first secular Hebrew school. At the

time of its construction, the tower was the tallest structure in Israel

(it is now surpassed by the radio tower near the Tel Aviv Museum). There are impressive mosaics in the lobby area, shops on the first and second floors, and a wax museum on the third, but the main attraction is the observation area on the 34th (top) floor. On a clear day, the

view stretches all the way north to Mount Carmel near Haifa and inland to Jerusalem and the Judaean Desert.

Rothschild Avenue

This is one of Tel Aviv's most elegant old thorough-fares, lined with palm trees and some of the city's finest examples of Bauhaus buildings (see p171).



Street performer on

Nakhalat Binyamin

Twice-weekly craft market on Nakhalat Binyamin in the Yemenite Quarter



Attractive Hassan Bek Mosque, founded by a local governer

Independence Hall (Beit Ha-Tanakh) at No. 6 was once the residence of the first mayor Meir Dizengoff This is also where Ben Gurion declared the independence of Israel on 14 May 1948. The museum's Hall of Declaration remains as it was on that day. with original microphones on the table and a portrait of Herzl, the Zionist leader. Nearby 23 Allenby Street is now the Haganah Museum. The Haganah was the clandestine pre-1948 military organisation that later became the Israeli army.

∰ Manshive

Manshive is the coastal neighbourhood that acts as a buffer between the twin municipalities of Tel Aviv and Jaffa (see pp174–5). Its most distinguished landmark is the little Hassan Bek Mosque on the main seafront road, built in 1916 by a governor of Jaffa of the same name. During the 1948 War, Arab soldiers used the mosque's minaret as a firing position: this is one of the episodes recorded in the nearby Etzel Museum 1947-1948, which is dedicated to the Israeli defence forces and their role in this particular conflict. Historical documents, photos, newspaper clippings

a purpose-built, black-glass structure in attractive **Charles Clore Park** on the seafront. The park is a venue for many of the city's big open-air events, including the annual Love Parade

Etzel Museum 1947–1948 South Herbert Samuel Promenade. Tel (03) 517 2044. 8:30am–4pm Sun–Thu.

T Neve Tzedek

Neve Tzedek is where Tel Aviv began. The settlement was founded on empty sandy flats in the late 1880s by a group of Jewish families keen to escape overcrowding in the port of Jaffa. Today, the area retains the feel of a small village, with narrow lanes lined by high walls and a strange mix of architectural styles. Decades of neglect are currently being reversed by an energetic programme of renovation and restoration.

At the heart of the district is the **Suzanne Dellal Centre** for dance and drama. It boasts four performance halls in a building that was once a local school. The main courtyard, with orange trees and tiled murals, is a popular place to meet and relax.

Nearby, the Rokach House Museum occupies the former home of Shimon Rockach, one of the founding fathers of Neve Tzedek. Inside, photos and documents illustrate the daily life of the community at the end of the 19th century.

A few doors away, the **Nahum Gutman Museum** is dedicated to another of Israel's best-known artists, a Russian-born painter who was also admired for his children's books. As well as displaying a small collection of Gutman's work, the galleries are used for temporary exhibitions.

⚠ Rokach House Museum
36 Shimon Rockach Street. *Tel* (03)
510 0655. ☐ 10am-2pm Fri, Sat.
www.rokach-house.co.il

⚠ Nahum Gutman Museum 21 Shimon Rokach Street. Tel (03) 516 1970. ☐ 10am-4pm Sun-Wed; 10am-7pm Thu; 10am-2pm Fri; 10am-5pm Sat. www.gutmanmuseum.co.il



and weapons are exhibited in The history of Neve Tzedek in tiled murals at the Suzanne Dellal Centre

Street-by-Street: Old Jaffa



Quarter mural

According to the Bible, Jaffa (then called Joppa) was founded in the wake of the great flood by Noah's son Japheth. Archaeologists have unearthed remains dating back to the 20th century BC, establishing Iaffa as one of the world's oldest ports. However, with the growth of Tel Aviv. Jaffa, which had flourished under the Ottomans, went

> To Flea Market

into decline. Following Iewish victory in the 1948 War it was absorbed into the new city to the north. The core of the old town has since been revived as an attractive arts, crafts and dining centre.



The seafront of Old Jaffa with its warehouses reborn as restaurants

Ha-Pisga open-air amphitheatre is used for concerts during the summer



Tower

The Mahmoudiya Mosque dates from 1812 and remains in use by the local Muslim community.

> A 19th-century sabil (fountain) To the Promenade

Clock Tower

Built in 1901 to mark the 25th anniversary of the then Turkish sultan, the clock tower has since been heavily

serves as	and now a symbol
J	ern Jaffa.
0 metres	50
	_

0 yards KEY

Suggested route



was the mosque of local fishermen.

Gan ha-Pisga Ha-Pisga garden lies

on top of the ancient 'tel' (mound) of Jaffa. An observation area, marked by the curious Statue of Faith, offers good views across to Tel Aviv.



MIFRAZ SHLOMO

HA-ALIVAH HA-SHNIYA

★ Artists' Quarter A compact area of old Arab bouses and narrow stone-flagged alleys, in recent times this has been transformed into residences. studios and galleries for artists and craftspeople. Ha-Simta Theatre Ilana Goor Museum of Ethnic and Applied Art Svnagogue St Michael's Church Dating from the 19th century, this small Greek Orthodox church has recently been renovated.

TFI

VISITORS' CHECKLIST

2 km (1 mile) S of central Tel Aviv.

**Redumim Square, (03) 518
4015.**\[10am-6pm www. \]
oldjaffa.co.il Archaeological

*Museum 10 Mifraz Shlomo St.

*Tel (03) 682 5375.**

9am–1pm Sun–Thu. 44

House of Simon the Tanner
8am–7pm daily. 44

The House of Simon the Tanner is traditionally held to be where the apostle Peter once stayed (Acts 9: 43).

★ Kedumim Square

Underneath the
picturesque main square of
Old Jaffa is the Visitors'
Centre, with exposed
Roman-era exhibits
and a light and
sound show about
the old city.



Monastery of St Peter

Built in Latin American Baroque style, this Roman Catholic monastery and church was dedicated in 1891. It stands on a site formerly occupied by a Crusader citadel.


been renovated. It is said to bring true the wish of anyone crossing it if they touch the bronze statue of their zodiac sign while looking at the sea.

The Wishing Bridge has recently

The Monastery of St Nicholas, built around 1667, still serves Jaffa's Armenian community.

STAR SIGHTS

- ★ Artists' Quarter
- ★ Kedumim Square



The impressive Roman aqueduct at Caesarea

Caesarea 2

Road map B2. **76** and 77 from Khadera. (04) 617 4444/6550.

At the height of his power, in 29–22 BC, Herod the Great (see pp43–5) built a splendid city over the site of an ancient Phoenician port and dedicated it to Augustus Caesar, the Roman emperor. The splendour of this city is attested to by the lavish description of it by Flavius Josephus in his book The Jewish War. Until the many recent excavations, this had been seen by many scholars as wild exaggeration.

This period of prosperity lasted in Caesarea until AD 614, after which its history became more unstable. During the early 12th century and the Crusades, Caesarea again became an important city, and was used once more as a port. By the late 13th century however, it had been destroyed by the Mamelukes and was left to be reclaimed by the sand, with only a small Arab village remaining. The

The magnificent ruins of the Roman theatre at Caesarea

importance of these great hidden ruins was not realized until the 1940s, and now Caesarea is one of Israel's major archaeological sites.

Most of the main sights lie in the Caesarea National Park. If entering from the south, you will first see the huge Roman theatre. With seats for 4,000 spectators, it has been restored, and hosts summer concerts. A short distance to the west, on a small coastal promontory, a group of half-submerged walls indicate the site of Herod's palace. Further inland are the neglected ruins of one of the largest hippodromes in the Roman Empire.

On the coast by the inner harbour is the Crusader citadel, still surrounded by walls which date back to around AD 1250. Enclosing this whole area are the ruins of the much larger Crusader city walls. Within these ruins lies the unique Underwater Archaeological Park. The four diving complexes at this new park enable divers to see the techniques used to build the ancient port, as well as remnants of wrecked ships.

North of the ancient city is the extraordinary Roman aqueduct dating from the Herodian period. Extending for 17 km (11 miles), it carried water from the foothills of Mount Carmel to Caesarea. A short way to the south of the site, the Caesarea Museum has interesting artifacts from the Roman city.

↑ Caesarea National Park
○ 8am-4pm daily. ※ &
↑ Underwater

Archaeological Park
Caesarea Harbour. *Tel* (04) 626 5898.

6am-dark daily.



For hotels and restaurants in this region see pp258-9 and pp275-8

Haifa and Mount Carmel

The city of Haifa lies on the Mediterranean coast at the foot of Mount Carmel. Israel's third largest city, it is a major industrial centre. Away from the busy port, steep slopes rise up the mountain, providing quiet, attractive suburbs for the wealthy. A small trading port for most of its history, Haifa was conquered by the Crusaders in the early 12th century (see pp48–9), and later fortified under Ottoman rule. In the late 19th century it became an important refuge for Jewish immigrants. Between 1918 and 1948 Haifa was taken over by the British in the occupation of Palestine. Today it is a mixed, non-religous city, and the only one where buses run on Saturdays.



The spectacular Baha'i Temple and gardens in Haifa

National Museum of Science and Technology

Old Technion, 12 Balfour St. *Tel* (04) 862 8111. Daily. W & www.mustsee.co.il

The former Technology Institute in the city centre is one of Haifa's most important buildings. Founded by German immigrants in the early 1900s, it was Israel's first institute of higher education. Renovated many times, it is now home to the National Museum of Science and Technology, which has many interesting interactive exhibits, exploring the latest innovations in Israeli science.

Baha'i Temple and Gardens

Ha-Ziyonut St. *Tel* (04) 835 8358. ☐ daily (temple: am only). ☑ On the edge of the city centre towards Central Carmel is Haifa's most striking landmark, the impressive goldendomed Baha'i Temple. Standing imperiously on the hillside, it is surrounded by a splendidly manicured park,

and is the headquarters of the Baha'i faith. Its followers believe that no religion has a monopoly on the truth, and aim to integrate the teachings of all holy men. The ornate temple houses the tomb of the Bab, the herald of Bahaulla. Bahaulla (1817–92) is the central figure of the Baha'i faith and is considered by his disciples to have been the most recent of God's messengers.

Central Carmel

South of the temple, Central Carmel spreads up the slopes of the mountain. A largely wealthy residential area, it manages to resist the onslaught of traffic and busy modern life. Its many parks, cafés, and stylish bars make it a relaxing detour.

VISITORS' CHECKLIST

Road map B2. 290,000. 3

Bat Galim

Northwest of Central Carmel is the popular coastal area of Bat Galim. Close to the city centre, its beach and busy seafront promenade have made it a favourite with tourists. For those wanting more extensive beaches, however, try the attractive Carmel Beach. This is 6 km (4 miles) to the south, away from the busy city.

♠ Carmelite Monastery

Stella Maris St. *Tel* (04) 833 7758.

daily.

On much of the upper slopes of Mount Carmel are wide stretches of vegetation, the remnants of an ancient forest. On these slopes, to the southwest of Bat Galim. is the Stella Maris Carmelite Monastery, which can be reached by cable car or on foot. Built in an area that for centuries was frequented by hermits, this was a place of worship where the Carmelite order was founded. The beautiful church here dates from the early 1800s.

♠ Elijah's Cave

Stella Maris St. *Tel* (04) 852 7430.


Sun-Fri (Fri: am only).

Below the monastery is
Blijah's Cave, with its small
altar, where Elijah is said to
have lived and meditated
before defeating the pagan
prophets of Baal on Mount
Carmel. Today it is a
pilgrimage site for all three
monotheistic religions.



Dome of the Stella Maris Carmelite Monastery

Akko 4



Khan el-Umdan clocktower

Outside of Jerusalem Akko (the historic Acre) has the most complete and charming old town in all of the Holy Land. Its origins date back to Canaanite times, but the form in which it survives today was set by the Arabs and their Crusader foes. After the Crusaders took Jerusalem in 1099, they seized Akko as their main port and lifeline back to Europe. Lost at one point to the Muslim armies under Saladin, it was regained by Richard I "the Lionheart". For most of the 13th century,

Muslims, Akko was the Crusaders' principal stronghold. As the Christian armies steadily lost ground, it was the last bastion to fall. Akko's fortunes were revived under a series of Ottoman governors, one of whom, Ahmed Pasha el-Jazzar, successfully defended the city against an invasion by Napoleon in 1799.

with Jerusalem in the hands of the



The harbour at Akko in continuous use since Canaanite times

Exploring Akko

Crusader Akko was destroyed by the victorious Arab armies in 1291 and what can be seen today is largely an 18thcentury Turkish town built on the site of the old. The heavy defensive walls are rebuildings of the original Crusader walls, fragments of which are still discernible. The tight, warrenlike street pattern within the walls is interrupted by three great khans, or merchants' inns: the Khan el-Umdan (Khan of the Columns) with its distinctive clocktower: the Khan el-Farani (Khan of the Franks or Foreigners): and the Khan el-Shohada (Khan of the Martyrs). While the khans date from the Ottoman era they echo the fact that in Crusader times Akko had autonomous quarters given over to the merchants of Italy and Provence. Such was the rivalry between these colonies that at one point open warfare erupted between the Venetians and Genoese, who

fought a sea battle off Akko in 1256. The khans are no longer in commercial use but Akko does have a lively **souk**, selling fruit and vegetables and household items – no tourist knick-knacks here. You'll also find plenty of fresh fish, which you can see being brought ashore at the town's picturesque harbour early each morning.

Mosque of El-Jazzar


FI-lazzar St. **Tel** (04) 991 3039 daily. a during prayers. Akko lav semi-derelict for more than 400 years after its destruction in 1291. Its rebirth came with the rule of the emir Dahr el-Amr and his successor. Ahmed Pasha el-Jazzar ("the Butcher"), both of whom governed the city for the Ottomans in the second half of the 18th century. El-Jazzar, in particular, was a prolific builder. Among his legacy is the attractive Turkish-style mosque (built 1781) that bears his name and continues to dominate the old town skyline. Its courtyard contains recycled columns from the Roman ruins of Caesarea and, at the centre, a small, elegant fountain used for ritual ablutions. Inside the mosque are the sarcophagi of El-Jazzar and his son, while underneath (and accessed from the courtvard cloisters) are the remains of a Crusader church that El-Jazzar had transformed into a cistern to collect rainwater.

Crusader City

El-Jazzar St. **Tel** (04) 995 6706. 8:30am-4pm Sun-Thu, 8:30am-2pm Fir. 820 When the Ottoman governors rebuilt Akko they did so on top of the ruins of the Crusader city. The Crusaderera street level lies some 8 m (25 ft) below that of today. Part of it has been excavated revealing a subterranean wealth of well-preserved examples of 12th- and 13th-century streets and buildings.



Akko's dominant landmark, the Turkish-style Mosque of el-Jazzar



Gothic-arched halls of the former Crusader city in Akko

There are some amazingly grand Gothic knights' halls, each belonging to one of the nations represented in the crusading Order of the Knights Hospitallers: Auvergne, England, France, Germany, Provence and Spain From the halls a narrow passage leads to a large refectory with huge columns: in two corners you can still see carved lilies that may indicate building work done in the period of Louis VII of France, who arrived at Akko in 1148. One of Akko's other well-known visitors was Marco Polo and it is quite possible that he dined in this very room. Below the refectory is a network of underground passageways that lead to an area known as El-Bosta (from the Arabic for "post office", which is what the Turks used this space for); divided by columns into six sections, it was probably the Crusaders' infirmary.

fft Citadel

Off Ha-Hagannah St. **Tel** (04) 995 6707. Sun-Fri (Fri: am only). Akko's Citadel was built by the Turks in the 18th century on top of Crusader foundations. During the British Mandate it served as a prison for Jewish activists and political prisoners some of whom were executed in the gallows room. These events are commemorated in the Citadel's Museum of **Underground Prisoners**

VISITORS' CHECKLIST

Road map B2. A 46.000. Ha-Arbaa St. 🖪 David Remez St (04) 856 4444 FI-lazzar St (04) 995 6706 A daily Fringe Theatre Festival (Sep-Oct). www akko org il

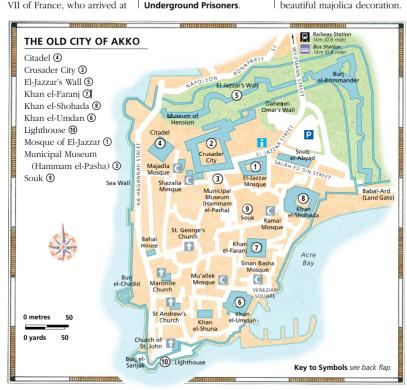
T Municipal Museum

Off Fl-lazzar St **Tel** (04) 995 1088 daily (Fri: am only). This is not a museum as such but a Turkish bathhouse dating to 1780 and the rule of El-Jazzar (hence the alternative name of Hammam el-Pasha. meaning "Bathhouse of the Governor"). It was in use until as recently as the

> 1940s and remains in an excellent state of repair. The floors and walls are composed of panels of different coloured marble and the fountain in the "cold room" (where patrons



Hammam el-Pasha





Aerial view of the ruined hilltop city of Megiddo

Megiddo 6

Road map B2. Route 66, 35 km (22 miles) SE of Haifa. *Tel* (04) 659 0316. from Haifa & Tiberias. 8am-4pm (winter: 3pm) daily.

This ancient town at the head of the Jezreel valley was the scene of so many battles that the Book of Revelation in the New Testament says that it is where the final battle between Good and Evil will take place at the end of the world. The biblical name of "Armageddon" derives from "Har Megedon", or mountain of Megiddo.

The settlement controlled the main communication routes between the East and the Mediterranean, and in the 3rd millennium BC it was already a fortified city. In 1468 BC its Canaanite fortress was destroyed by the troops of the Egyptian pharaoh Thutmose III, and became an Egyptian stronghold. Megiddo was subsequently conquered and again fortified, possibly by Solomon, and in the 8th century BC came under Assyrian rule, after which it fell slowly into decline.

Extensive excavation of the spectacular mound (or "tel") has, over the years, revealed 20 successive settlements, each built over the other. The visible remains include defensive walls, a temple, an enormous grain silo and the foundations of many buildings. On the eastern side of the "tel"

is an old reservoir, at the base of which a tunnel leads to a spring that lies outside the city walls. Visitors can go through the tunnel at the end of their tour of the site.

In 2005, the remains of what is thought to be a 3rd-century church and a large, well-preserved mosaic were found in the grounds of a military prison. Also in this year, the site joined UNESCO's World Heritage list.

Nazareth 6

Road map B2. (A) 60,000. (E) (1) Casa Nova St. (04) 601 1072.

Lying on the rise between the Jordan Valley and the Jezreel plain, Nazareth consists of two parts. The old town is inhabited by Christian and



Mosaic of Joseph, Basilica of the Annunciation, Nazareth

Muslim Palestinians, and contains all of the major sights. To the north is Nazareth Illit, a large Jewish district founded in 1957 by colonists as part of the plan to settle all Galilee.

Famous as the site of the Annunciation and the childhood of Iesus, Nazareth has had a colourful history. The village suffered at the hands of the Romans during the Iewish Revolt of AD 66 (see p43), then flourished under the Byzantines, and later became an important Christian site with the Crusader conquest of the Holy Land in 1099. After the resurgence of Muslim power in the 12th and 13th centuries. Christians found it increasingly dangerous to visit. Improving relations by the 18th century allowed the Franciscans to acquire the Basilica, and they have maintained a Christian presence here ever since. Today the town is a pilgrimage site, with its many Christian churches attracting large numbers of visitors. Recent restoration projects and modern hotel developments have helped Nazareth to cope with the crowds. Unfortunately though, such high levels of tourism have done little to preserve the city's magical atmosphere. The old town is still fascinating however, with much of its traditional architecture remaining. The souk, the heart of local life, is a maze

of narrow alleys where you can find a wide range of unusual goods.

Built in 1969 over the ruins of the original Byzantine church, and the successive Crusader one, the Basilica of the Annunciation is the major focal point in Nazareth, A bold, modern church, its large dome towers over the town. The crypt includes the Cave of the Annunciation. where the angel Gabriel is said to have appeared to Mary A peaceful garden leads to St Joseph's, a small church. rebuilt in 1914 on what is thought to be the site of Ioseph's home and workshop.

Environs

The main attraction of the ruined fortified town of Tsipori (Sepphoris), northwest of Nazareth, is its splendid 3rd-century AD mosaics. The hilltop site includes a Roman theatre that seated 5,000, the remains of a Crusader citadel and sections of the ancient water supply. Tsipori is also famous as being the supposed birthplace of the Virgin Mary.

On **Mount Tabor**, 10 km (6 miles) east of Nazareth, is a beautiful basilica, built here in 1924 to commemorate the Transfiguration (Mark 9: 9–13). It lies within the ruins of a 12th-century Muslim fortress.

Tsipori

Route 79, 3 km (2 miles) NW of Nazareth. **Tel** (04) 656 8272. 8am–3pm (summer:4pm) daily. 16

Safed •

Road map C2. A 26,000.

The highest town in Israel. Safed is also one of the four holy cities of the Talmud together with Jerusalem. Hebron and Tiberias. In the Middle Ages Safed became a popular meeting place for many groups of Sephardic Iews who had been driven out of Spain in the course of the Christian Reconquest. Religious schools were founded and many interpreters of the Kabbalah lived in the town. To this day Safed has remained an important centre of Jewish religious studies.

Safed covers a number of small hilltons with its attractive old town centre located around the slopes of Gan ha-Metusda once the site of a Crusader citadel. The old quarters of the town centre are best explored on foot, via their narrow streets and steep stairways. The Synagogue Ouarter has many interesting Kabbalist synagogues including those of Itzhak Luria, Itzhak Abuhay and Joseph Caro, The former Arab Quarter (which became Iewish in 1948) is now home to a large colony of artists and is known as the Artists' Ouarter. In the narrow streets and allevs between the area's picturesque houses, artists display their paintings and sculptures. Many also use their own homes as galleries.



Banias Falls, Golan Heights

Golan Heights 6

Road map C2. ato Katsrin. (04) 685 1010. www.tour.golan.org.il

This region of long-running historical conflict has nevertheless got much to recommend it. A high fertile plateau, dominated by Mount Hermon, it borders Israel, Syria, Jordan and Lebanon. This unique geography, aside from making it strategically important, also makes it a spectacular place to visit, with incredible vistas all around.

A major source of the Iordan River, one of the most popular places to visit is Banias, 15 km (9 miles) east of Kirvat Shmona. Here a large spring cascades downstream to the attractive Banias Falls nearby. Nimrud Castle, a short way to the northeast, originates from biblical times, though it owes its present shape to the rule of the Mameluke sultan Baybars I (1260–77). Nine of the defensive towers remain, along with much of the outer wall, a keep, and the moat.

In the south of the Golan is the administrative capital of **Katsrin**. Founded as an Israeli settlement in 1974, the town itself is unremarkable, but is a good base for exploring the beautiful countryside around. This is ideal hiking country, and the spectacular **Yehudiya Reserve** to the south of Katsrin is well worth a visit.

Nimrud Castle

26 km (16 miles) E of Kiryat hmona. **Tel** (04) 694 9277. daily.



Old guarter of Nazareth, dominated by the Basilica of the Annunciation

Sea of Galilee o

Israel's chief source of water, the Sea of Galilee (Lake Tiberias/Kinneret) lies 212 metres (696 feet) below sea level and is fed and drained by the Iordan River. It is 21 km (13 miles) long, and 9 km (6 miles) wide, and

historical and religious sites, and a varied selection

of hotels and outdoor activities

Peter, Tiberias

KEY

Ferry Excursion boat

■ Beach

Major road

Minor road

Water sports

▲ Camping site

since biblical times has been famous for its abundance of fish. Many of Statue of Saint Jesus's disciples were fishermen here, and he did much of his preaching by its shores. Today, this beautiful area is one of Israel's most popular tourist centres, with a mix of fascinating



To Safed

Tabkha

TIBERIAS

Kibbutz Kinneret

HAR MENORIM

Poriva

Kibbutz

one of many water sports available Mount of the Reatitudes


(see p184)

Church of the

Primacy of St Peter (see p184)

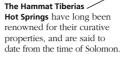
Migdal





Tiberias

The largest town on the Sea of Galilee, Tiberias is a popular resort with many botels, bars and restaurants. The busy lakeside offers beaches and water sports.




Kibbutz Kinneret's cemetery, with great views of the sea, is resting place



to many spiritual leaders of the Zionist movement. Yardenet Baptism Site

The Jordan River has always been an imbortant Christian site since Christ was supposedly baptized bere. At Yardenet, large crowds of pilgrims gather to be baptized in the river themselves.

For hotels and restaurants in this region see pp258-9 and pp275-8



Capernaum **o**

Road map C2. Route 87, 12 km (7.5 miles) N of Tiberias. From Tiberias. Tel (04) 672 1059. daily.

Capernaum, on the northern shoreline of the Sea of Galilee, was an important Roman town and one of the focal points of Christ's teachings in Galilee. It was also home to a number of his Disciples, including Simon Peter. In Capernaum's fascinating archaeological precinct there are surviving

houses from the period, as well as a church, built over the ruins of what is said to have been **Simon Peter's house**. There are also the remains of a synagogue that has been dated to the 4th century AD.

Nearby to the east, on the lakeside, is the Church of the Primacy of Peter. A black basalt Franciscan chapel, it is built on the site where Jesus Christ is said to have appeared to the Apostles after his Resurrection. The area has various other ruins, including a 4th-century chapel.

On top of the hill behind, known as the Mount of the Beatitudes, is the modern **Church of the Beatitudes**. The hill is so called, because it is thought that here, over looking the lake, Christ gave his

Sermon on the Mount. This famously began with his blessings or "beatitudes".

Road map C2. A 29,000. Archaeological Garden, Rehov

ha-Banim, (04) 672 5666.



of the Multiplication

Tabkha 0

Road map C2. Route 87, 10 km (6 miles) N of Tiberias. from Tiberias to junction of routes 90 and 87.

Just to the southwest of Capernaum, Tabkha (Ein Sheva) is one of the most important sites of Christ's ministry in Galilee, where he did much of his preaching. Heading from the bus-stop, a short way along Route 87 you will come to the Church of the Multiplication of the Loaves and the Fishes Built in the 1980s, it boasts the remains of a 5th-century Byzantine basilica and fragments of splendid mosaics. This original church was built over the supposed spot

from which Christ

fed 5.000 followers

with five loaves

and two fish.

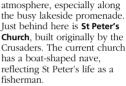
The busy town of Tiberias (Tverya) is the largest on the shores of the Sea of Galilee. It was founded during Roman times by He Antipas, who dedicated it the Emperor Tiberius and

Tiberias A

during Roman times by Herod Antipas, who dedicated it to the Emperor Tiberius and moved the regional capital here from Tsipori. The town has been home to many notable scholars and rabbis, and became one of Israel's holy cities, along with Jerusalem, Hebron and Safed. The **Tomb of Maimonides**, the great medieval Jewish philosopher, can be found on Ben Zakai Street.


Today, Tiberias is a popular tourist centre, with an attractive lakeside setting and in an ideal location for exploring Galilee. The town

for exploring Galilee. The tov has a lively



Tiberias is also known for its curative hot springs, of which there are several to visit in the town. There are also some public beaches to the north of town, and the popular **Gai Beach Water Park** is 1 km (half a mile) to the south of Tiberias.

Gai Beach Water Park
Sederot Eliezer Kaplan. Tel (04) 670
0700. daily. Nov-Mar.



Ruined arches at Belvoir Castle

Road map C2. Off Route 90, 27 km (17 miles) S of Tiberias. to Beth Shean, then taxi. Tel (04) 658 1766. 8am-4pm (winter: 3pm) daily.

The ruined Crusader fortress of Belvoir, in the Kokhav ha-Yarden nature reserve, offers incomparable views of the Jordan Valley. The impressive fortress is surrounded by two huge walls, the outer one pentagonal and the inner one square. Built by the Knights Hospitallers in 1168, Belvoir was besieged many times by Saladin. It capitulated only in 1189 after a siege of more than a year, with the Muslim leader sparing both the

fortress and its defenders' lives, in recognition of their great courage. Belvoir was finally destroyed by troops from Damascus in the 13th century. The area around the fortress is dotted with modern sculpture.





Detail from 6th-century mosaic at Beth Alpha, showing signs of the zodiac

Beth Alpha @

Road map C2. Off Route 71, 11 km (7 miles) W of Beth Shean. Tel (04) 653 2004. 8 8m-4pm (winter: 3pm) daily. 8 8

The remnants of this 6thcentury synagogue were found by chance in 1928 by colonists from the nearby Hefzi-Bah kibbutz. The ruined walls give an idea of the original basilicashaped building, but the main interest is the magnificent mosaic floor, which has survived largely intact. The upper part of the floor depicts the Ark of the Covenant, with cherubs, lions and religious symbols. The large central patterns represent the zodiac and symbols of the seasons. These show the continuing importance of pagan beliefs at the time, and the need for Judaism to try to accommodate them. The lower part relates the story of Abraham and the sacrifice of his son Isaac.

Beth Shean @

Road map C2. A 18,000. From Tiberias.

The best-preserved Roman-Byzantine town in Israel, Beth Shean lay on the old trade routes between Mesopotamia and the Mediterranean. First inhabited 5,000 years ago during the Canaanite era, it later became the main city in the region during the period of Egyptian occupation (see p41). Falling to the Philistines in the 11th century BC, it then

became part of Solomon's kingdom. After the conquest of Alexander the Great it was renamed Scythopolis, and became a flourishing Hellenistic city. The Roman conquest in the 1st century BC saw Scythopolis further prosper as one of the ten city states of the Decapolis. It later retained its economic importance under the Byzantines, also becoming a major centre of Christianity. An economic collapse, then an earthquake in AD 749, eventually left only a small remaining Jewish community.

The archaeological sites at Beth Shean are in two areas. The main site comprises the Roman-Byzantine city, and the archaeological mound or 'tel'. These are both within the Beth Shean National Park 1 km (half a mile) north of the town. The jewel of this site is the Roman theatre, one of the best preserved in Israel, and once capable of seating 7,000. The old Byzantine baths have surviving mosaic and marble decoration, and tall columns from the ruined temples are equally impressive. The tel offers a good overview of the site, and consists of 16 or more superimposed towns. It is difficult however to understand the details of its complex archaeology.

The other site focuses on the ruined Roman amphitheatre, a short way to the south. Used for gladiatorial contests, it was connected to the main town by a paved street. Some of this street survives today, paved with huge blocks of basalt.

↑ Beth Shean National Park Tel (04) 658 7189. ☐ daily.



Ruined colonnade along an old Byzantine street, Beth Shean



THE DEAD SEA AND THE NEGEV DESERT

In this the most arid and inhospitable region of the Holy Land, even the waters of its great lake are incapable of supporting life, hence the "Dead Sea". But in times past, the harsh remoteness of the hills and desert was prized by reclusive communities and rebels, and so the area is dotted with ancient ruins charged with biblical significance.

Today, the Dead Sea is no longer so remote – just a 20-minute ride from Ierusalem on an air-conditioned bus. Tourists flock to its shores to test its incredibly buoyant waters. The lowest body of water in the world, it has such a high salt content it is impossible to sink. Its mineralrich mud is also claimed to have therapeutic qualities and a string of lakeside spas do good business out of the black, sticky silt. Away from the water, high up on the rocky hillsides are the caves in which the Dead Sea Scrolls were discovered, while on a mountain top to the south is Herod the Great's fortress of Masada, one of the most stunning attractions in all Israel.

Where the Dead Sea ends, the Negev Desert begins. Here, the only signs of life, apart from the odd convoy of tourists exploring canyons and craters, are a few groups of Bedouin (see p249) tenaciously clinging to traditional nomadic ways.

Over the centuries, there have been many attempts to cultivate the desert. More than 2,000 years ago, the Negev was the final stage for caravans on the spice and incense route from India and southern Arabia to the Mediterranean; the Nabataeans who controlled the route perfected irrigation and cultivation techniques and established flourishing cities, such as Ovdat (see p202). More recently, Israel has initiated programmes for the economic development of the region in the form of desert kibbutzim.

In spite of this desire to tame the desert, more and more people these days come in search of all that remains wild and undeveloped. In this respect, the Negev still has much to offer.



The secluded retreat of St George's Monastery, hidden in a desert canyon near Jericho

Exploring the Dead Sea and the Negev Desert

All the sites as far south as Masada can be visited in a series of day trips from Jerusalem. Heading south beyond Masada or Beersheva and into the Negev Desert is more of an undertaking. There are only two main routes through this vast wedge of sun-baked wilderness: along the border with Jordan on Route 90; or straight down the centre of the country via Ein Ovdat and Mitspe Ramon. This latter route is by far the more interesting.



The mountain-top fortress of Masada, conveniently visited as a day trip from Jerusalem

SIGHTS AT A GLANCE

Beersheva 6

Bethlehem pp193–5 6

The Dead Sea 9

Eilat 📵

Ein Gedi 🔞

Ein Ovdat 12 Hebron 14

Herodion 6

nerodion **e**

Jericho 2

Khai Bar Biblical Wildlife

Reserve **①**

Makhtesh Ramon (16) Mar Saba Monastery (4)

Masada pp200–1 10

Nebi Musa 3

Ovdat 13

Qumran 7

Sodom 1

St George's Monastery **1** Timna National Park **8**

0 kilometres 25

0 miles 20



provide respite from the heat and dust

Tel Aviv 1

Rekhovot

Bat Yam A

EIN OVDAT 13

Mitspe

Nitsanim





Bethlehem and surrounding hills, viewed over the roof of the Church of the Nativity

GETTING AROUND

The easiest way of getting from Jerusalem to Jericho, Bethlehem and Hebron is a shared taxi from Damascus Gate (see p310). From Bethlehem you can take a taxi on to the Herodion or Mar Saba. For longer trips, the Israeli bus company Egged serves all Dead Sea and Negev locations (see pp312–13). For those who only want to visit the Negev Desert, there are direct flights to Eilat with Arkia (see pp.308-9).



The volcano-like mound of the Herodion, a 1st-century BC hilltop fortress

KFY

- Motorway
- Motorway under construction
- Major road
- Minor road
- Scenic route
- Railway
- International border Disputed border/Cease-fire line

SEE ALSO

- Where to Stay pp261–2
- Restaurants, Cafés and Bars p278-9



The waters of the Dead Sea, the most saline on earth and at their saltiest at the southern end, where crystalline pools are formed



Ne'ot Smadar (Shizafon)

KHAI BAR BIBLICAL
WILDLIFE RESERVE

Sapir

Reter Menukha

Thofar

esert

no Timna NATIONAL PARK


D EILAT

St George's Monastery **1**

One of the finest hikes in the region is rewarded by the spectacle of St George's Monastery, an ancient retreat hollowed out of the sheer rock wall of a deep and narrow gorge. The monastery was founded in AD 480 around a cluster of caves where, according to tradition, St Joachim learned from an angel that Anne, his sterile wife and mother-to-be of the Virgin Mary, had conceived.

In AD 614 invading Persians massacred the monks and destroyed the monastery. It was partially reoccupied by the Crusaders in the Middle Ages but only fully restored at the end of the 19th century. Some attractive 6th-century mosaics remain, and there is a Crusader-era church with a shrine containing the skulls of the martyred monks.

The monastery can be reached in 20 minutes on foot via a signposted track off the old Jerusalem–Jericho road. From a starting point on the modern road hikers can take a more scenic path to the monastery along the full length of the Wadi Qelt gorge.



St George's Monastery, built into the cliff face of Wadi Qelt



Jericho, regarded as perhaps the world's oldest city

Jericho 2

Road map C3. A 17,000. a or taxi from Jerusalem. daily. Jericho Festival (Feb).

It is best to check with the authorities first before visiting the city to make sure it is safe for tourists as unrest has returned to the region.

Claimed to be the world's oldest city and with rich biblical associations, Jericho lies just a few miles

lies just a few miles north of the Dead Sea, 258 m (846 ft) below sea level, in the middle of the Judaean desert. It owes its existence to the Ain es-Sultan spring (the biblical Elisha's Spring), the same

one that, 10,000 years ago in the late Mesolithic period, attracted a semi-nomadic population of huntergatherers to first settle here.

According to the Bible, Jericho was the first town captured by the Israelites under the leadership of Joshua. The Book of Joshua tells how, in order to possess the land promised to them by God, the Israelites brought down the city walls with a tremendous shout and a trumpet blast (Joshua 6). During Roman times Mark Antony made a gift of the oasis town to Cleopatra of Egypt, who, in turn, leased the place to Herod the Great. Being at a lower altitude than Jerusalem, Jericho is notably

warmer, and Herod wintered

in a palace here, as had the Hasmonean rulers before him.

The Bible's New Testament mentions several visits to Jericho by Jesus, who healed two blind men and lodged at the home of the tax collector Zacchaeus (Luke 19: 1-10). Near the centre of town there is still the centuriesold sycamore tree up which Zacchaeus was said to have climbed in order to see Jesus.

Repeated Bedouin raids led to the decline of

12th century, and it wasn't until the 1920s that the town's former irrigation network was restored and the area was brought to bloom again. In 1948, the town

Iericho around the

Islamic-era mosaic from Hisham's Palace to bloom again. In 1948, the towr ago period, dic camps have since gone, and lericho is now administered

by the the Palestinian

National Authority.

Other attractions include **Tel Jericho** (also known as Tell es-Sultan), the sunbaked earthen mound that represents something like 10,000 years of continuous settlement. Most striking of all is a large stone tower with great thick walls that dates back as far as 7.000 BC.

A cable car service connects Tell es-Sultan with the Greek Orthodox Monastery of the Temptation 2 km (1 mile) to the north. Like St George's in Wadi Qelt, this holy retreat has a spectacular location, perched high up on a cliff

face. The views from its terraces are breathtaking. The monastery dates back to the 12th century and is supposedly built around the grotto where the Devil appeared to tempt Jesus away from his 40-day fast (Matthew 4: 1–11).

Hisham's Palace (Qasr Hisham) is an early Islamic hunting lodge built in AD 724 for the Omayyad caliph Hisham. It lies in ruins, destroyed centuries ago by an earthquake, but it is worth a visit if only for a gorgeous floor mosaic depicting a lion hunting gazelles grazing under a broad leafy tree.

Tel Jericho

daily.

Tel (02) 232 2827. Mon-Sat.

Hisham's Palace
Tel (02) 232 2522. daily.

Nebi Musa 9

Road map C4. Route 1, 10 km (6 miles) S of Jericho. to Jericho, then taxi

Although the claim is heavily disputed, Muslims revere the desert monastery of Nebi Musa as the burial place of Moses. There has been a mosque on the site since 1269, built under the patronage of the Mameluke emir Baybars. In 1470–80 a two-storey hospice was added to accommodate visiting pilgrims. However, the attractive whitewashed



Nebi Musa, regarded by Muslims as the burial place of Moses

structures of the present day date from around 1820 and the days of Ottoman rule. The disputed cenotaph of Moses, covered with a traditional Islamic green drape, occupies the spartan, domed tomb chamber of the mosque.

Although the five-day festival of feasting and prayer that used to occur here each year now no longer happens, many Muslims still desire to be laid to rest in the large cemetery that covers the hills around the complex.

Mar Saba Monastery **4**

Road map C4. Off Route 398, 17 km (11 miles) E of Bethlehem. Tel (02) 277 3135. Bethlehem, then taxi. 8am-5pm daily. Ring bell. No women allowed.

Located out in the wilds of the Judaean desert, Mar Saba is one of the dozens of retreats built in this area from

the 5th century on by hermits seeking an austere life of solitude and prayer. This particular monastery was founded in AD 482 by St Saba, a monk born in Cappadocia, Turkey, whose preachings were said to have impressed the Byzantine emperor Justinian. Despite a massacre of the monks by the Persians in the 7th century (the skulls are preserved in a chapel), the monastery survived to bloom in the 8th and 9th centuries, when its thick defensive walls housed up to 200 devotees.

Although only around 20 monks now live in Mar Saba, it remains a functioning desert monastery. As seen today, topped by bright blue domes, the complex largely dates to 1834, when it was rebuilt following a major earthquake.

An ornate canopy in the monastery's main church supposedly shelters the remains of St Saba, which were returned to the Holy

Land only in 1965 having being carried off by the Crusaders and kept in Venice for seven centuries. The church walls are hung with icons and a lurid fresco depicting Judgment Day.

Unfortunately, women are not allowed to enter the monastery, but the views of Mar Saba from a neighbouring tower (which women are permitted to climb) are alone worth the trouble of a visit.



The distinctive blue domes of the gorge-top monastery of Mar Saba



The hilltop Herodion with sweeping views of the landscape

Herodion 6

Road map B4. Route 356, 12 km (7 miles) SE of Bethlehem. Tel (050) 505 007. Esthlehem, then taxi. 8am-4pm (Fri: 3pm) daily.

Dominating the desert landscape south of Bethlehem is the volcano-like mound of the Herodion, named for Herod the Great. He had this circular fortified palace built in 24–15 BC for entertaining, and to mark the defeat of his rival, Antigonus. It was long thought this might also have been his mausoleum, but despite extensive excavations no tomb has been found.

During the Second Revolt in AD 132–5 the Herodion became the headquarters of the Jewish leader Bar-Kokhba. In expectation of a Roman attack, the rebels turned its cisterns into a network of escape tunnels.

Around the 5th century, the site became a monastery with cells and a chapel, where you can still see carved Christian symbols. Also identifiable are a massive round tower and three semicircular ones, ruins of the palace baths, the *triclinium* (dining room) and fragments of mosaics, all dating from Herod's time.

At the foot of the mound are the remains of the Lower Herodion, with the dry imprint of a large pool that, in Herod's day, served as a reservoir and centrepiece for ornamental gardens.

Bethlehem 6

Perched on a hill at the edge of the Judaean desert, Bethlehem is in biblical tradition the childhood home of David, who was named king here as he tended his father's sheep. It is also the birthplace of Jesus Christ and a major site of pilgrimage since the construction of the Church of the Nativity in the 4th century AD. The town flourished until Crusader times, but the following centuries witnessed a great reduction in population, reversed only after the 1948 war with the arrival of thousands of Palestinian refugees.

Exploring Bethlehem

Since 1995 Bethlehem has been under the control of the Palestinian National Authority, which has initiated a programme of economic recovery and tourism. Despite the huge number of pilgrims and chaotic urban growth, Bethlehem has retained a certain amount of fascination, especially in the central area around Manger Square and in the souk just to the west. The souvenir shops are filled with

kitsch religious objects but also sell the fine carved olive-wood crib scenes that local craftsmen have produced for centuries. No visitor should miss the **Church of the Nativity** (see pp194–5) on Manger Square, built in the fourth century over the supposed spot

where Jesus Christ was born and, as such, one of the most holy of Christian sites.

Several of the town's other main attractions also deserve attention. The most interesting parts of Bethlehem lie west of Manger Square, on the streets that run up the hill, behind the prominent **Mosque** of **Omar**. Built in 1860, this is the only Islamic place of worship in the town centre, despite the fact that Muslim residents now outnumber Christians in Bethlehem.

♠ St Catherine's Church

Manger Square. *Tel* (02) 274 2425.

daily.
Connected to the Church of the Nativity. St Catherine's faces a

heavily-restored, Crusader-period cloister (see p174). The church was built by Franciscans in the 1880s on the site of a 12th-century Augustinian monastery, which had replaced a 5th-century monastery associated with St Jerome. On the right side of the nave, stairs



The 19th-century St Catherine's Church

grottoes of the Holy Innocents, St Joseph and St Jerome, which connect to the Grotto of the Nativity. These were used as burial places by Christians as early as the 1st century AD and contain the tombs of St Jerome and St Paula.

descend to the



The church spires and towers of Bethlehem, birthplace of Jesus Christ



The Virgin Mary and Child, a relationship celebrated at the Milk Grotto

♠ The Milk Grotto

Milk Grotto Street. **Tel** (02) 274 2425. daily.

This grotto, only a few minutes' walk from Manger Square, is considered sacred because tradition has it that the Holy Family took refuge here during the Massacre of the Innocents, before their flight into Egypt. While Mary was suckling Iesus, so the story goes, a drop of milk fell to the ground, turning it white. Both Christians and Muslims believe scrapings from the stones in the grotto boost the quantity of a mother's milk and enhance fertility.

The present, rather gaudy, building was put up by the

Franciscans in 1872 on the site of a 4th-century church.

① Old Bethlehem Folklore Museum

Paul VI Street. Mon-Sat (Thu: am only). 🥳 In an old Palestinian house on the town's main street the Arab Women's Union has created this small but interesting museum. One room is given over to the embroidery typical of Palestinian women's dress and to silver jewellery. which normally represented a family's fortune. The diwan (living room) is furnished with rugs, musical instruments and oil lamps. The kitchen contains old copper utensils and an

VISITORS' CHECKLIST

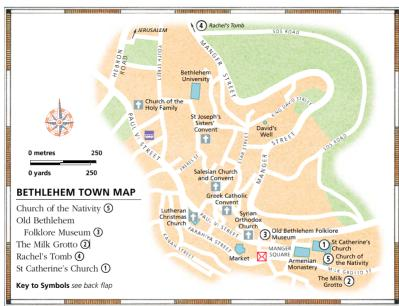
Road map B3... 40,000
Hebron Road. 1 Manger
Square, (02) 274 1581. 2 daily.
Almond Blossom Festival
(Feb), Olive Harvest (Oct),
Midnight Mass (24 Dec).

oven. Examples of traditional handstitched embroidery are usually available to buy.

Rachel's Tomb

Hebron Road.

On the road to Jerusalem, just before the border checkpoint between Israel and Palestinian territory, is the tomb of Rachel, wife of Jacob and the mother of two of his twelve sons. It is the third most holy site in Judaism, and is also sacred to Muslims. The actual "tomb" consists of a rock covered by a velvet drape with eleven stones on it, one for each of the eleven sons of Iacob who were alive when Rachel died in childbirth. The structure around the tomb was built around 1620 by the Ottomans and restructured in 1860 by Moses Montefiore (see p51). The site is visited by Jewish women who come to prav that they will conceive.



Church of the Nativity



The first evidence of a cave here being venerated as Christ's birthplace is in the writings of St Justin Martyr around AD 160. In 326, the Roman emperor Constantine ordered a church to be built and in about 530 it was rebuilt by Justinian. The Crusaders later redecorated the interior. but much of the marble was looted in

> Stairs to main church

of Mary Ottoman times. In 1852 shared custody of the church was granted to the Roman Catholic, Armenian and Greek Orthodox churches, the Greeks caring for the Grotto of the Nativity.



Plaza in front of the Church of the Nativity. with the plain façade in the distance



★ Grotto of the Nativity

The grotto is the church's focal point. A silver star is set in the floor over the spot where Christ is said to have been born

Church (see p193)

Altar of the Adoration of the Magi (Manger Altar)





The wide nave survives intact from Justinian's time, although the roof is 15th-century, with 19th-century restorations. Fragments of highquality mosaics decorate the walls.



Statue of St Jerome

Cloister of St Catherine's Church

Incorporating columns and capitals from the 12th-century Augustinian monastery that previously stood here, this attractive, peaceful cloister was rebuilt in Crusader style in 1948.



Painted Columns

Thirty of the nave's 44 columns carry Crusader paintings of saints, and the Virgin and Child, although age and lighting conditions make them hard to see. The columns are of polished, pink limestone, most of them reused from the original 4th-century basilica.

VISITORS' CHECKLIST

Manger Square, Bethlehem.

Tel (02) 274 2440. ☐ summer:
6:30am-noon & 2-7:30pm
daily; winter: 5:30am-noon
& 2-5pm daily. Grottoes closed
Sun am




★ Mosaic Floor Trap doors in the present floor, here and to the left of the altar, reveal sections of mosaic floor surviving from the 4th-

. century basilica.

Wall mosaics, made in the 1160s, once decorated the entire church.

The narthex was originally a single, long porch with three large doors leading into the church and three onto the street.



Born at Stribo (not far from Venice), St Jerome (c. 342–420) was one of the most learned scholars of the early Christian Church. He travelled widely and, in 384, settled in Bethlehem, where he founded a monastery. Here, he completed a new ver-



St Jerome Writing (c.1604) by Caravaggio

sion of the Bible (see p24), inspired by the pope's suggestion that a single book should replace the many differing texts in circulation. His great work later became known as the Vulgate. Tradition places the saint's study and tomb next to the Grotto of the Nativity.

★ Door of Humility

The Crusader doorway, marked by a pointed arch, was reduced to the present tiny size in the Ottoman period to prevent carts being driven in by looters. A massive lintel above the arch indicates the door's even larger original size.

STAR FEATURES

- ★ Grotto of the Nativity
- ★ Mosaic Floor
- ★ Door of Humility



Caves at Qumran, where the hot, dry, desert climate helped to preserve the Dead Sea Scrolls

Qumran 0

Road map C4. Route 90, 20 km (12 miles) S of Jericho. *Tel* (02) 994 2235. from Jerusalem. 8am–5pm (winter: 4pm) daily.

Oumran is known chiefly as the place where the Dead Sea Scrolls were discovered. From 150 BC to AD 68 this remote site was the home of a radically ascetic and reclusive community, often identified with the Essenes, According to their school of thought, the arrival of the Iewish Messiah was imminent, and they prepared for this event with fasting and purification through ritual ablutions. These activities were rudely brought to a halt through conflict with the Romans.

The Essenes largely vanished from history until 1947 when a Bedouin shepherd boy looking for a lost goat happened upon a cave full of jars. These jars were found to contain a precious hoard of 190 linen-wrapped scrolls that had been preserved for 2,000 years. Following much study by academics some of the scrolls are now on view in a purpose-built hall at the Israel Museum (see pp.136–7).

Visitors to Qumran watch a short film on the Essenes and view a small exhibition on the community before being directed to the archaeological site at the foot of the cliffs. Signs indicate the probable uses of different areas of the vaguely defined remains.

From the site you can see the caves above where the scrolls were found. You can scramble up to the caves for a fine view, but you need to allow about two hours and carry a substantial supply of water.

Ein Gedi 🛭

Road map C4. Route 90, 56 km (35 miles) S of Jericho. From Jerusalem.

Ein Gedi is famous as a lush oasis in an otherwise barren landscape. Several springs provide plentiful water to support a luxuriant mix of tropical and desert vegetation. The site is mentioned in the Bible for its beauty (Song of Songs: 1–14) and as a refuge of David who was fleeing from King Saul (1 Samuel: 24).

Protected as **Ein Gedi National Park**, the oasis is a haven for desert wildlife such as ibexes and rock hyraxes, which look like large

rodents, while the more remote areas are the abode of the desert leopard. Two gorges, belonging to the Nakhal David and Nakhal Armoot rivers, are at the core of the park: these are crossed by a network of paths. The shortest walking tour takes about an hour and ends at the spectacular Shulamit Falls. A short way from the park entrance are the ruins of a 5th-century BC synagogue with mosaics and inscriptions in Hebrew and Aramaic.

Ein Gedi is also a popular spot with Dead Sea bathers (see p197). For a more luxurious experience, the Ein Gedi Health Spa, a further 3 km (2 miles) to the south, has hot sulphur baths and private access to the Dead Sea.

★ Ein Gedi National Park Highway 90, Dead Sea *Tel* (08) 658 4285. ☐ daily. [⑤]

Ein Gedi Health Spa
Highway 90, Dead Sea
Tel (08) 659 4726. daily.



Trail sign for one of the gorges in the Ein Gedi National Park

The Dead Sea o

The Dead Sea (which is actually a lake, not a sea) lies half in Israel, half in Jordan. It is 76 km (47 miles) from north to south and less than 16 km (10 miles) across. At 411 m (1,348 ft) below sea level, it is also the lowest point on earth. The water is so mineral-laden that it is around 26% solid. The therapeutic qualities of the water and its mud have been touted since ancient times, and spas are dotted along its shores. However, the Dead Sea is endangered. Its water level has gone down 12 m (40 ft) since the beginning of the 20th century because its main source, the Jordan River, has been over-exploited for irrigation purposes.

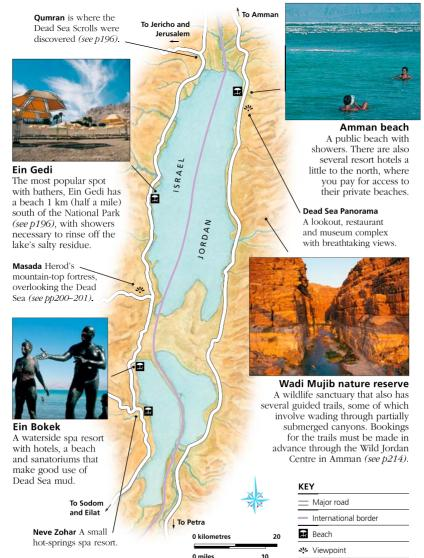
VISITORS' CHECKLIST

30 km (18 miles) E of Jerusalem.

if from Jerusalem for Qumran,
Ein Gedi, Masada and Neve
Zohar; from Amman for Amman
Beach, Dead Sea Panorama and
Wadi Mujib Nature Reserve.

Dead Sea Panorama Tel
(03) 231 3059. 7:30am—
4:30pm daily. Wadi Mujib
Nature Reserve Tel (03) 231
3059. ∞ compulsory.

www.rscn.org.io







Upper


terrace

Masada o

This isolated mountain-top fortress about 440 m (1.300 ft) above the banks of the Dead Sea was fortified as early as the 1st or 2nd century BC and then enlarged and reinforced by Herod the Great. who added two luxurious palace complexes. On Herod's death the fortress passed into Roman hands but it was captured in AD 66 during the First Revolt by Iews of the Zealot sect. After the Romans had crushed the rebels in Jerusalem, Masada remained the last Jewish stronghold. Held by less than 1.000 defenders, it was under Roman siege for over two vears before the walls were breached in AD 73.



The cable car operates daily between 8am and 4pm: otherwise it is a strenuous 45-60-minute climb up the twisting Snake Path.



Part of the large Northern Palace complex, the Hanging Palace was Herod's private residence. It was built on three levels: the middle terrace had a circular hall used

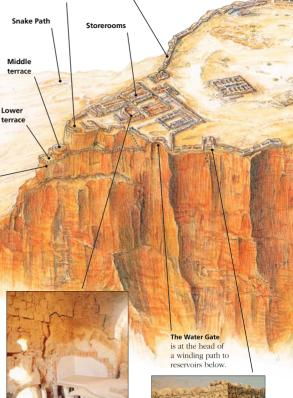
for entertaining, the lower had a bathhouse.

Calidarium

Masada's bot baths are one of the best preserved parts of the fortress. The columns remain on which the original floor was raised to allow hot air to circulate underneath and beat the room.

STAR FEATURES

- ★ Hanging Palace
- ★ Western Palace



Synagogue

Possibly built by Herod, this synagogue is thought to be the oldest in the world. The stone seats were added by the Zealots.



Cistern

At the foot of the mountain Herod huilt dams and canals that collected the seasonal rainwater to fill cisterns on the northeast side of the fortress. This water was then carried by donkey to the cisterns on top of the rock, such as this one in the southern part of the plateau.

> Southern Citadel

VISITORS' CHECKLIST

Road man C4 Off Route 90 18 km (11 miles) S of Fin Gedi from Jerusalem or Filat Tel (08) 658 4207 38am-4pm (winter: 3pm) Sat-Thu: 8am-3pm (winter: 2pm) Fri. [6] Sound and Light Show: Mar-Oct. Tel (08) 995 9333 for reservations.

Columbarium

This is a small building with niches for funerary urns; it is thought the urns held the ashes of non-Jewish members of Herod's court.

★ Western Palace

Used for receptions and the accommodation of Herod's guests, the Western Palace was richly decorated with mosaic floors and frescoes adorning the walls. entrance to the site

THE ROMAN SIEGE OF MASADA (AD 70-73)

According to a 1st-century account by historian Flavius Josephus, the Roman legions laying siege to Masada numbered about 10,000 men. To prevent the Jewish rebels from escaping, the Romans surrounded the mountain with a ring of eight camps, linked by walls; an arrangement that can still be seen today. To make their attack, the

Romans built a huge earthen ramp up the mountainside. Once this was finished, a tower was constructed against the

Wall

The Roman ramp is now the western

walls. From the shelter of this tower the Romans set to work with a batter-ing ram. The defenders hastily erected an inner defensive wall, but this proved little obstacle and Masada fell when it was breached. Rather than submit to the Romans the Jews inside chose to commit mass suicide. Josephus relates how each man was responsible for killing his own family. "Masada shall not fall again" is a swearing-in oath of the modern Israeli army.

Roman catapult missiles



Remains of one of the Roman base camps viewed from the fortress top

Sodom @

Road map C4. Route 90, 50 km (31 miles) S of Ein Gedi. from Jerusalem.

Biblical tradition holds that the city of Sodom lay on the southern shore of the Dead Sea (Genesis 19). Its sinful inhabitants, along with those of neighbouring Gomorrah, angered God, and he destroyed the cities with "brimstone and fire". Archaeologists now favour Bab ed-Dhra in Iordan as the likely site, but the name Sodom remains attached to a spot on the Israeli side of the Dead Sea. There is nothing to visit but nearby are the two spas of Fin Bokek and Neve Zohar famous for their therapeutic centres, and a public beach with fresh-water showers (see p197).

Inland and 9 km (6 miles) south of Neve Zohar is Mount Sodom, a mountain composed largely of rock salt. A well-marked path goes up to the top, from where you can enjoy incomparable views of the Dead Sea and the Moab mountains in Iordan. You can also go up by car: take the dirt road that heads west off route 90 just north of the unattractive Dead Sea Works plant. Another signposted scenic hiking route leads to what is known as the Flour Cave. The cave gets its name from the white crumbly chalk coating that covers the interior and the clothing of all who visit.



A typically barren Dead Sea landscape near Sodom



Spring-fed pool at Ein Ovdat in the shade of canyon walls

Ein Ovdat **@**

Road map B5. Route 40, 52 km (32 miles) S of Beersheva. *Tel* (08) 655 5684. Eng from Jerusalem.

summer: 8am-4pm (3pm Fri & hol eves); winter: 8am-3pm (2pm Fri & hol eves) daily. English summer: 8am-3pm (2pm Fri & hol eves) daily. English summer: 8am-3pm (2pm Fri & hol eves) daily.

At Ein Ovdat a white-walled gorge gouged 200 m (656 ft) deep into the desert floor shades two icy-cold pools. The larger of the pools is fed by a waterfall with its source in the rock face high above. Archaeologists have found traces of human presence in this area that date back perhaps 35,000 years, suggesting that the springs were known in antiquity.

A well-marked trail through the gorge begins at a roadside viewpoint 2 km (1 mile) south of the turn-off for Kibbutz Sde Boker. The trail ends with a set of rough rock-cut steps ascending the cliffs; the views from these back down the gorge are spectacular. From the clifftop a path leads to a roadside car park 7 km (4 miles) south of the viewpoint.

Ovdat

Road map B5. Route 40, 60 km (37 miles) S of Beersheva. Tel (08) 655 1511. Tel from Jerusalem.

summer: 8am–4pm (3pm Fri & hol eves); winter: 8am–3pm (2pm Fri & hol eves) daily.

Located on a flat hilltop, the ancient town of Ovdat was built by the Nabataeans in the 2nd century BC as a

stopover on the trade route between Egypt and Asia Minor. It continued to prosper under the Byzantines, and most of what you see today dates from the 4th or 5th century, including the remains of houses, baths and two churches. The smaller of these has its original apse and bishop's throne: a white line divides the original and reconstructed parts. The views across the desert are excellent. Below the hill you can make out evidence of the network of dams built by the Nabataeans to channel rainwater towards the dry land, enabling them to plant vinevards and fruit orchards. Ovdat was abandoned after the Persian invasion of 620 The Visitors' Centre has an exhibition of archaeological finds from the ancient site



Partially reconstructed Byzantineera ruins at Ovdat


Hebron @

Road map B4. A. 120,000.

Nestled among hills 40 km (25 miles) south of Jerusalem, Hebron is one of the most densely populated towns in the West Bank. Its fame rests on its glassmaking, which began in the Middle Ages and has always been managed by one single family.

This coloured glassware can be found for sale in another of Hebron's major attractions, its medieval Arab souk, which contains some imposing Crusader-era vaulted passageways.

However, Hebron is a town undermined by troublesome political tensions. It is divided



The Tomb of the Patriarchs, mosque and burial site of Sarah, Isaac and Jacob

into two zones: the greater area is governed by the Palestinian Authority, but the town centre is occupied by Iewish settlers. Large numbers of Israeli soldiers maintain a constant peace-keeping presence. Friction between the two communities dates back to a 1929 pogrom in which the Arabs massacred Hebron's centuries-old Iewish community. After the Six Day War of 1967 the centre of town was resettled by militant Jewish colonists. Tension continues to erupt into occasional violence. For your personal safety, ask about the situation before making a trip to Hebron.

Hebron is regarded as a sacred place by the Jewish, Christian and Muslim religions alike; it was here they believe that Abraham buried his wife Sarah, in the Cave of Machpelah, purchased from the Hittite Ephron. The cave then became his own tomb and later that of his descendants Isaac and Jacob.

Around 20 BC Herod the Great sealed the cave and built a great hall over it. Under Byzantine rule the structure was turned into a church and then, after the Arab conquest of 638, a mosque. The invading

Crusaders attempted to reclaim the site for Christianity and built much of the present-day construction, but it was completed by Saladin as a mosque. In the 13th century the Mameluke ruler Baybars forbade non-Muslims from entering the building.

After the 1967 war the mosque remained Muslim, but access was granted to Jews as well. Today, the complex, known as the Tomb of the Patriarchs (Haram al-Khalil in Arabic), is divided into a Jewish synagogue and a Muslim mosque, each with its own entrance. It remains a bone of contention between

the faiths; in 1994 Jewish colonist Baruch Goldstein entered the mosque and killed 29 Muslim worshippers.

Tel (02) 960 602. 8am-4pm Sun-Thu except during prayer

Beersheva 6

Road map B4. 🚮 200,000. 🚃 1 Hebron Rd, Beer Abraham, (08) 623 4613. 🖱 Bedouin market Thu.

The so-called capital of the Negev is a city that has grown rapidly and chaotically. In the Old Testament it is famous as the place where Abraham made a pact with Abimelech for the use of a well for his animals (Genesis 21: 25–33). Beersheva means "well of the covenant". For centuries it remained little more than a Bedouin well until the Turks transformed the site into an administrative centre (which was the object of a valiant cavalry charge by the Australians in World War D.

Australians in world war 1).
Since the Israelis captured
Beersheva in 1948, it has
attracted many immigrants to
become the country's fourth
largest city.

There is an attractive grouping of an Ottoman-era mosque and Governor's House in the town centre. but the most interesting thing about Beersheva is the Bedouin market. This is held. on the edge of town every Thursday from dawn and attracts hundreds of nomads. Besides the livestock and everyday objects bought by the locals, visitors can also buy traditional Bedouin handicrafts such as iewellery and copperwork.

Just outside town is **Tel Beersheva**, a city founded at the end of the 11th century BC and fortified around the time of Solomon. It was destroyed in the 9th century by the Egyptians but was rebuilt, remaining a bulwark of the southern frontier of Judaea until it was razed to the ground by the Assyrians. Remains include a 10th-century BC city gate and a Roman fortress. There is also a museum of Bedouin life.

♠ Tel Beersheva

6 km (4 miles) NE of Beersheva. **Tel** (08) 646 7286. daily.



Bedouin selling sheep at Beersheva's Thursday market

Makhtesh Ramon **@**

Road map B5. Route 40, 80 km (50 miles) S of Beersheva. from Beersheba. Visitors' Centre Tel (08) 658 8691. 38m-5pm Sun-Thu, 8am-4pm Fri (closes 1 hr earlier in winter).

Makhtesh Ramon is Israel's most spectacular natural phenomenon: a crater some 40 km (25 miles) long, 9 km (5 miles) wide, with a depth of 300 m (1,300 ft). It is the largest of three craters in the Negev Desert, which scientists believe were formed more than half a million years ago by a combination of tectonic movement and erosion.

Traffic between Beersheva and Eilat has to cross Makhtesh Ramon, negotiating switchback roads that wind down to the crater floor and back up again. Nabataean caravans also travelled this way between Petra and Ovdat, and the ruins of an ancient caravanseral stand at the centrel of the depression.

of Mitspe
Ramon, the main
base for exploring
this part of the
desert. The town's
Visitors' Centre has
exhibits on the geology of the
great crater and its flora and
fauna. It also has hiking maps
– but make sure to take plenty
of water if you go trekking
here. In Mitspe Ramon you

A caracal, one of the
biblical species at Khai Bar

Xafari-park
km (15-sq
the Arava
the Arava
the Arava
the made occumpany of
Native spe

can also arrange to tour the

crater by camel or jeep.

On the crater's

rim is the town



Spectacular geological scenery at Timna National Park

Khai Bar Biblical Wildlife Reserve **©**

Road map B6. Route 90, 35 km (22 miles) N of Eilat. Tel (08) 637 6018. Sam-5pm (Fri & Sat: 4pm) Mon-Sat. Obligatory with departures every hour.

Khai Bar was
founded with
the aim of
reintroducing
some of the
creatures named in
the Bible, which
have since
vanished from
the Negev. Most
of the animals
roam freely,

safari-park style, in a 40-sq km (15-sq mile) territory in the Arava Valley. Visits can be made only by jeep in the company of a ranger guide. Native species in the reserve (not all of which receive biblical mention) include

scimitar-horned oryxes, wild Somali donkeys, ostriches and the addax antelope with their curved horns. A Predator Centre houses wildcats, caracals (desert lynxes), foxes, leopards and hyenas in spacious enclosures.

Timna National Park 69

Ancient remains indicate working mines at Timna as far back as 3000 BC, and the Egyptians were mining copper here around 1500 BC. They left two temples dedicated to the goddess Hathor, protectress of mines. A hieroglyphic inscription mentions pharaoh Rameses III offering a sacrifice to Hathor. The mines continued to be worked under the Nabataeans and Romans before being abandoned. With the added attraction of some curious mushroom-shaped rock formations created by wind erosion, the area has been preserved as a national park. An underground passage gives access to the ancient mines, and you can see Egyptian graffiti representing ibexes and hunters armed with bows and arrows.



Modern sculptures set in the natural splendour of Makhtesh Ramon

Filat @

Road map B7. 1 50,000. 1 8 8 Beit ha-Gesher Street. 8 8am-6pm Sun-Thu. (08) 630 9111.

Lying at the end of the Gulf of Agaba, on a stretch of Israel's 12 km (7 mile) long southern coast. Eilat is the only Israeli town on the Red Sea The town is filled with hotels and tourist villages, and is a centre for diving and trips into the desert. Eilat is similar in many ways to Agaba, which faces it from 6 km (4 miles) away on the other side of the Gulf. Along with an equally stunning location. Eilat also shares a similar history to Agaba, due to their close proximity. Now separated by political boundaries however. it is Eilat that has prospered the most With the United Nations partition of Palestine in 1947. Israel was ceded this small stretch of coastline, and Eilat has since developed rapidly, both as a port and as a popular holiday resort, with excellent tourist facilities

The bottom of the Red Sea is the main attraction here. If you don't want to dive to admire this multicoloured



Coral Island, south of Eilat in the Gulf of Agaba

ecosystem, there are glassbottomed boats as well as the "Yellow Submarine". This large 23 m (75 ft) long submersible leaves from Coral World, and cruises out over the reef, descending to a depth of around 60 m (200 ft).

The large Coral World Underwater Observatory is an oceanographic complex where you can get a close-up view of the marvellous marine life here. It contains 25 tanks with more than 500 species of fish, sponges, corals and invertebrates. The most interesting displays are those with the larger creatures such as sharks and sea turtles. The main spectacle though is

at the underwater observatory itself, which is 6 m (20 ft) underwater and gives a spectacular live view of the local marine life through its large glass windows.

Divers and expert swimmers will be delighted at **Dolphin Reef**, where small groups led by an instructor can actually swim with the dolphins and observe their behaviour as they play, swim and hunt.

The salt marshes just north

of Eilat are the feeding grounds

of many species of migratory birds travelling between Africa and Eurasia every spring and autumn. The International Birdwatching Centre, at Kibbutz Eilot, has an interpretation centre, and organizes guided birdwatching tours. In season, the skies are filled with thousands of flamingos, storks and herons, as well as eagles, hawks and buzzards.

By boat you can go to the fabulous reefs off **Coral Island** (or Pharaoh's Island), which lies just across the Egyptian border. Regular trips are run for divers, but those wishing to land and visit the 12th-century Crusader fortress that dominates the island will need to find a tour that can arrange a group visa.

★ Coral World Underwater Observatory

Coral Beach. **Tel** (08) 636 4200. 8:30am-4pm daily. 6 & www.coralworld.com/eilat

X Dolphin Reef

Southern Beach. *Tel* (08) 637 1846. daily. www.dolphinreef.co.il


International Birdwatching Centre

Kibbutz Eilot, 2 km (1 mile) N of Eilat.

Tel (08) 633 5339. Oct- Jun:
Sun-Thu (am only).



Swimming in the perfectly clear waters off the beach at Eilat



WESTERN JORDAN

hile most visitors to Jordan come for the sole purpose of seeing the magnificent rock-cut city of Petra, many depart with their most treasured experiences being encounters with the gracious and hospitable locals. Beside these two attractions, the western part of the country has a great many fascinating archaeological sites from prehistoric, Roman, Byzantine and Crusader times.

Only partitioned off from Palestine in 1923 and made fully independent in 1946, the nation of Jordan has a maturity that belies its youth. That the kingdom is viewed as an anchor in the often turbulent sea of Middle Eastern politics is due, in large part, to the efforts of the late King Hussein (1953-99) who worked solidly to establish and maintain peace in the region. The extreme warmth and friendliness of the population is an expression of the stability Hussein secured for his country. Dayto-day patterns of life in Jordan are also shaped by a relaxed and tolerant interpretation of Islam. Tourists who have just visited neighbouring Israel may well appreciate the laissez-faire nature of the Jordanian people.

Although Jordan has an area of about 92,000 sq km (36,000 sq miles),


around nine-tenths of this is desert. Consequently, the population of approximately 5.5 million is concentrated in the northwest on a plateau above the Jordan Valley. Watered by the Jordan River and surrounded by mountains, this little pocket enjoys a lush greenhouse-like climate and is entirely devoted to agriculture. But south of Amman the fertile plains abruptly end and give way to the vast stony desert that extends all the way down to the Red Sea. Largely shunned by the local populace, this is the region that visitors come to see. This is where you find the craggy sandstone landscapes out of which Petra was carved. Further south is Wadi Rum with its great cinemascope sandy oceans that provided a dramatic backdrop for the exploits of Lawrence of Arabia.



Perfectly suited to the Jordanian terrain, the camel, pictured here at Mount Nebo

Exploring Western Jordan

Though possessing few sites itself. Jordan's modern capital. Amman, makes a very comfortable base from which to explore the northwest of the country. The Arab fortress at Ailun, the Roman ruins at Jerash, the Byzantine mosaics of Madaba, and further mosaics along with splendid views at Mount Nebo, are all within an hour's drive. If you can spare the time and secure the use of a car (self-drive or a taxi hired by the day), then Amman is certainly worth a couple of days. The Crusader castles of Kerak and Shobak are perhaps best visited while heading south, en route to the site that truly epitomizes the magic of the region, Petra. While it is possible to see the major attractions in just one day, Petra more than repays repeated visits: multiple-day passes are available. Accommodation is easy to find in the neighbouring town of Wadi Musa. Be sure also to leave enough time for the surreal rockscapes of Wadi Rum, full of hidden oases and evidence of prehistoric civilizations.



The impressive stone sweep of the colonnaded Oval Plaza at Jerash

SIGHTS AT A GLANCE

Ajlun 2

Amman 4

Aqaba 🛈

Jerash 🗿

Kerak **7** *Madaba pp216–17* **6**

Mount Nebo 5

Petra pp220-31 9

Shobak 8

Umm Qais 1

Wadi Rum pp232-3 10

GETTING AROUND

Most major tourist destinations can be reached by good, modern roads. There are two main routes south – take the King's Highway (Route 49) for Mount Nebo, Madaba, Kerak and Shobak, and the Desert Highway (Routes 15 and 53) to head directly to Petra and Wadi Rum. It is possible to fly between Amman and Aqaba and an inexpensive bus service connects all areas of the country. For many people, however, coach tours are the most comfortable way to get about.

SEE ALSO


- Where to Stay pp262-3
- Restaurants, Cafés and Bars pp279-80



Wadi Rum, where sandstone mountains rise sheer from the desert floor

AQABA





The Roman theatre in the shadow of modern central Amman

KEY

Motorway

Major road

Minor road

- Four-wheel-drive track

Scenic route

- Railway

International border



The Royal Tombs at Petra, a site that ranks with the Pyramids as a surviving wonder of the ancient world

Umm Qais •

Road map C2.100 km (62 miles) NW of Amman. 7am-sunset daily.

Umm Qais is the site of the ancient Graeco-Roman city of Gadara. The ruins lie in lush hill country overlooking the Golan Heights and the Sea of Galilee. The city is well known from the Bible for Jesus's miracle of the Gadarene Swine, when he cast out demons into pigs (Matthew 8: 28–34). Since 1974, archaeologists have uncovered many impressive Roman remains, including a colonnaded street, a theatre and a mausoleum.

Ajlun 🛭

Road map C3. 50 km (31 miles) W of Amman. (02) 642 0115.
Fortress 8am-5pm daily.


The market town of Ajlun is dominated by the fortress of **Qalat ar-Rabad**, a superb example of Arab military engineering. Built in 1184–5, partly in response to Crusader incursions in the region, it was later used by the Ottomans up until the 18th century. At a height of more than 1,200 m (4,000 ft), it offers fantastic views over the Jordan Valley.

Environs

About 30 km (19 miles) northwest of Ajlun is **Pella**. Water, fertile land and, later, its location on two major trade routes were drawing settlers here well before 3000 BC. Its Roman-Byzantine ruins are today's attraction, particularly the colonnaded atrium.



The Arab fortress at Ajlun, built to stem the Crusaders' advance



View of Jerash's Cardo, Agora (market place) and unusual Oval Plaza

Jerash 🛭

Road map C3. 50 km (31 miles) N of Amman.
Tel (02) 635 1272.
Oct-Apr: 8am-4pm; May-Sep: 8am-7pm daily.
Sam-4pm; May-Sep: 8am-7pm daily.
Sam-4pm; May-Sep: 8am-7pm daily.
Sam-10:30pm daily.
Arts Festival (late Jul-early Aug).
Tel (06) 567
5199.
www.jerashfestival.com.jo

Excavations of Jerash, known as Gerasa in Classical times, began in the 1920s, bringing to light one of the best preserved and most original Roman cities in the Middle East. It was during the Hellenistic period of the 3rd century BC that Jerash became an urban centre and a member of the leose federation.

urban centre and a member of the loose federation of Greek cities known as the Decapolis (see p42). From the 1st century BC Jerash drew considerable prestige from the semi-independent status it was given within the Roman province of Syria. It prospered greatly from its position on the incense and spice trade route from the Arabian Peninsula to Syria and the Mediterranean. Jerash lost its autonomy under Trajan, but his annexation of the Nabataean capital Petra

(see pp220–31) in AD 106 brought the city even more wealth. By AD 130 ancient Gerasa was at its zenith. Having become a favourite city of Hadrian (see p43), it flourished both economically and socially. After a period of decline in the 3rd century, it enjoyed a renaissance as a Christian city under the Byzantines, notably in the reign of

Justinian (AD 527-65).

The Muslims took over the city in 635, and it was badly damaged by a series of earthquakes in the 8th century. The final blow to the city was dealt by

Baldwin II of

Detail of floor mosaic Jerusalem in 1112
in St George's Church during the Crusades
(see pp48–9).

The city is reached through Hadrian's Arch, built in honour of the Roman emperor. Alongside is the Hippodrome, where Gerasa's chariot races and other sporting events took place, and a little way down the track is the South Gate, part of the 4th-century AD city wall. To its left, and on a prominent rise is first the Temple of Zeus, and then the South Theatre, which nowadays is used as a venue for the Jerash Festival (see p37). The



Agora ①
Cardo ⑥
Cathedral ⑨
Hadrian's Arch ①
Hippodrome ②
North Tetrapylon ⑥
North Theatre ⑪
Nymphaeum ⑫
Omavyad Mosque Թ

Oval Plaza ③
Propylaeum Church ③
SS Cosmas and Damian, St John the Baptist and St George ⑥
South Decumanus ③
South Theatre ④
Temple of Artemis ⑪
Temple of Zeus ④

West Baths (15)



Temple of Zeus (2nd century AD)

Decumanus, which runs east–west. Further along on the left side of the Cardo is the 2nd-century **Nymphaeum**, a lavish public fountain. One of its basins has a design of four fish kissing. Nearby is the impressive **Temple of Artemis**, the patron goddess of the city in Greek and Roman times.

Close to the Temple are the remains of several Byzantine churches. The largest is usually referred to as the Cathedral. There is also a complex of three churches, dedicated to SS Cosmas and Damian, St John the Baptist and St George. which dates back to AD 526-33 and has fine mosaic floors. Further along the Cardo, to the right, is the Propylaeum Church with the remains of an ornate plaza in front, while next to it are the ruins of an Omavvad Mosque. Bevond lie the unexcavated West Baths. which preserve a splendid domed ceiling. At the North Tetrapylon, once marked by a dome resting on four arches, the road to the left leads to the small North Theatre.

Allow at least half a day to see the ruins, and finish off with the **Museum**, displaying sarcophagi, statuary and coins.



The reconstructed South Gate, the 4th-century AD entrance to Jerash


Amman 4

Like Jordan itself. Amman is a modern creation. but one whose roots run deep into history. The hills of Downtown hosted the biblical capital of the Ammonites and the Roman city of Philadelphia before the Omavvad Arabs built a palace on the same well-defended hill-top. In the modern age, Amman only began to prosper in the early 1920s when Emir Abdullah made it the capital of Trans-Jordan, Today, it is a bustling, modern and forward-looking Arab city of over two million people.

Exploring Central Amman

Amman's most interesting district for the visitor is the recently renovated Downtown, with its bustling markets and fascinating

Roman ruins. More than anything, Amman is a town of hills (iehels) and of these the most historically important is Jebel el-Oalaa. which rises north of Downtown. This is the site of the Citadel. a Roman temple and the main city museum.



Downtown

The backstreet souks (markets) around El-Malek Faisal, El-Hashemi and Ouravsh streets form the commercial hub of Amman. Shops here stock everything from marinated olives to gold jewellery, while pastry stalls, falafel stands, and aromatic coffee and spice grinders also compete for the attention of passers-by. There are also several interesting souvenir stalls on El-Hashemi Street.


The central King Hussein Mosque, built in 1924 on the site of a mosque erected in AD 640 by the caliph Omar, is the best attended in the city. Also nearby is the

> Roman Nymphaeum, built in AD 191 as a complex of pool and fountain, and dedicated to the nymphs. Jordan's Department of Antiquities is currently excavating the Nymphaeum, and the site should have been restored to something like its original condition by 2010. A new National

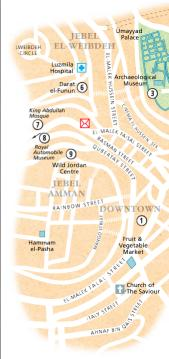
Museum is also due to open in Downtown in 2008.

M Citadel

Jebel el-Oalaa, Tel (06) 463 8795. winter: 8am-4pm Sat-Thu. 10am–4pm Fri; summer: 8am–7pm Sat-Thu, 10am-4pm Fri. For thousands of years Jebel el-Qalaa has served as the fortified heart of Amman. The Ammonite capital of Rabbath Ammon was situated here but most of the remains visible



site of a 7th-century mosque






Ruins of the Temple of Hercules at the Citadel

today are part of what was an Omayyad Palace, completed around AD 750 and destined to last for only 30 years. The large complex includes an impressive audience hall, a colonnaded street, Byzantine basilica, large cistern and the residence of Amman's local governor. The southern Roman Temple of Hercules, with its towering columns and ornately carved stonework, was built at the same time as the city's Roman Theatre (see p213) and offers fine views over the city.

SIGHTS AT A GLANCE

Archaeological Museum (3) Citadel (2) Darat el-Funun 6 Downtown (1) Folklore Museum & Museum of Popular Traditions (5) King Abdullah Mosque (7) Roman Theatre (4) Royal Automobile Museum (8) Wild Iordan Centre (9)



JORDAN STREET

(2) Citadel

Roman

emple of Hercules

King Hussein Mosque

HUSSEIN STREES

TERET

STREET

HASHMIYYEH COLLABE

5 Folklore Museum & Museum of Popula

Traditions

EL-OALAA

HASHEMI

Odeon

(4)

Theatre

TEBEI.

EL-IOFEH

M Archaeological Museum

Jebel el-Oalaa, Tel. (06) 463 8795.

10am-4pm Fri; winter: 8am-4pm

summer: 8am-7pm Sat-Thu,



Chequered keffivehs - traditional Jordanian men's headwear



Kev to Symbols see back flap

Roman Theatre

El-Hashemi Street. Summer: 8:30am-7pm daily; winter: 8am-4pm Sat-Thu, 10am-4pm Fri, [6] Amman's most obvious remnant from the past is its impressive Roman Theatre. dating from around AD 170 and with a seating capacity of around 6,000. It's a fine place


VISITORS' CHECKLIST

Road Map C3. A 2.125.000. Ministry of Tourism. El-Mutanahhi Street Jehel Amman (Third Circle) (06) 464 2311

to sit, meet the locals and take in the city. The back rows of the theatre were added later and carved out of an existing necropolis. At the foot of the theatre are a Corinthian colonnade and the old Odeon (a small theatre or meeting hall). The nearby Hashemite Square is a popular hangout for local Iordanian families.

fft Folklore Museum & Museum of Popular Traditions

Fl-Hashemi Street **Tel** (06) 465 1742 summer: 9am-7pm Sat-Thu. 10am-4nm Fri: winter: 9am-5nm Sat=Thu 10am=4nm Fri The vaults below the Roman Theatre house these two modest but interesting museums. The Folklore Museum has some traditional costumes, a Bedouin tent. fine examples of the rababa (a one-stringed musical instrument) and traditional coffee grinders. The second museum displays Circassian and Armenian silver jewellery. traditionally given to the bride on her wedding day, plus amulets made from Turkish coins and symbols representing the hands of Fatima. There are some fine mosaics from Jerash (see p210-11) and the baptism site of Wadi el-Kharrar.



doorway transported here from the Arab castle of Qasr el-Tuba in the Eastern Desert. Local finds include the graceful statue of Athena, from the nearby Roman Theatre, and the



head of Tyche, the town god. | The Roman Theatre, built during the reign of Emperor Marcus Aurelius

Exploring Amman

Although the majority of Amman's places of interest are concentrated in the neighbouring Downtown and Jebel el-Qalaa districts, it is well worth exploring further afield. Just west of the centre, Jebel Amman is the city's main hill, and is home to the Wild Jordan Centre and the landmark King Abdullah Mosque. West again, the upscale districts of Abdoun and, stretching to the north, Shmeisani boast the majority of Amman's shops and restaurants. The city is quite spread out, so taxi is the best way to get around.



The hilly landscape of the modern city of Amman

Darat el-Funun

Nimer hin Adwan Street Jehel el-Webdeh, Tel (06) 464 3251. 10am-7pm Sat-Wed, 10am-8pm Thu. www.daratalfunun.org. This art gallery, pleasant café and small garden dotted with archaeological remains, offer a tranguil escape from the nearby Downtown bustle. The rotating exhibits of contemporary art, regular lectures and occasional music concerts make this the best place to tap into Amman's thriving arts scene. The main gallery is housed in a 1920s villa, next to the charming remains of a 6th-century Byzantine church, itself built on the site of a Roman temple. Above the church is the house in which TE Lawrence is said to have written sections of The Seven Pillars of Wisdom.

King Abdullah Mosque

Suleyman el-Nabulsi Street, Jebel el-Webdeh. Sam-11am & 12:30-2pm Sat-Thu, 9am-10am Fri. Amman's most impressive Islamic monument is the King (El-Malek) Abdullah Mosque, completed in 1990 and dedicated by King Hussein to his grandfather. The soaring central blue dome covers the largest religious space in the city – the prayer hall can hold up to 7,000 worshippers. The cavernous, octagonal interior is decorated with fine Quranic calligraphy and several huge

chandeliers. Remove your shoes when you enter the mosque. Women should wear a headscarf (provided). The attached small Islamic museum contains coins and examples of Islamic decorative arts.

Royal Automobile Museum

King Hussein Park. *Tel* (06) 541 1392. 10am-7pm Wed, Thu, Sat-Mon, 10am-9pm Fri. 10am-9pm Fri. 10am-9pm Fri. 10am-9pm Kri. 10am

motorcycles from his own personal collection. These range from a 1916 Cadillac to an array of more modern Lotus, Ferrari and Porsche sporting models, all driven by the King. Also on display is the Mercedes-Benz jeep that carried the casket in the funeral procession of King Hussein in 1999

Wild Jordan Centre

Othman bin Aafarn Street, Jebel Amman. **Tel** (06) 463 3589.

www.rscn.org.io Iordan's innovative Royal Society for the Conservation of Nature (RSCN) runs this cutting-edge centre, which focuses on Iordan's natural heritage. The Wild Nature shop stocks products made in ecotourism initiatives throughout Jordan, including organic soaps and worked silver from Dana Bedouinmade candles from the Dead Sea and hand-painted ostrich eggs from the Eastern Desert. The excellent café is one of the best places in town for a healthy lunch, and the terrace. in particular, affords fantastic views over Downtown.

This is also the place for information on ecotourism excursions to Jordan's many national parks; possibilities include hiking and canyoning in Wadi Mujib (see p197), and the chance to see Arabian oryx in the wild at the Shaumari Nature Reserve.



The distinctive blue dome that caps the striking King Abdullah Mosque



Detail of a mosaic from the Memorial Church of Moses on Mount Nebo

Mount Nebo 6

Road map C3. 10 km (6 miles) NW of Madaba. from Madaba then a 4-km (2.5-mile) walk, or taxi. 7am-7pm daily (Oct-Apr: 5pm).

This mountain rises at the end of the long chain skirting the Dead Sea, and offers spectacular views of the Jordan River and Dead Sea 1,000 m (3,300 ft) below. It was from here that Moses saw the Promised Land just before he died (Deuteronomy 34: 1–5).

In the early 4th century a sanctuary, mentioned by the pilgrim nun Egeria (see p32), was built on Mount Nebo (Fasaliyyeh in Arabic) to honour Moses, probably over the remains of a more ancient construction. During the Byzantine period, the church was transformed into a fine basilica with a sacristy and new baptistry. Monastic buildings were added later.

Since 1933, reconstruction work has been carried out on the church, now known as the Memorial Church of Moses. Mosaics inside include a remarkable example in the Old Baptistry depicting farmers, hunters and an assortment of animals surrounded by geometric decoration. A Greek inscription dates it to AD 531. Next to the New Baptistry, a mosaic cross from the original church stands on a modern altar. Outside, the foundations of the monastery can be seen.

Madaba 6

Kerak •

Road map C4. 19,000. = 1 El-Mujamma Street, (03) 235 1150.

The town of Kerak, on top of a hill with a sheer drop on three sides, is dominated by a magnificent Crusader citadel. Kerak was an important city (and for a time the capital) of the Biblical kingdom of Moab. For this reason, the **castle** is also sometimes known as Krak des Moabites.

It was built in 1142 by the Frankish lord of Oultrejourdain, Payen le Bouteiller, to whom the territory had been ceded by King Baldwin II of Jerusalem in 1126. It was the pearl in the chain of fortifications that ran between Jerusalem and Aqaba, and replaced Shobak as the centre of Oultrejourdain. Under Reynald de Châtillon it resisted assaults by Saladin's troops in 1183 and 1184, but finally fell after a siege in 1188.

Arab repairs and additions in white limestone contrast

with the Crusader parts built in dark, volcanic tufa. The upper courtyard, containing a muchdamaged Crusader chapel, provides an exceptional viewpoint. Steps lead down to vast, dimly-lit, vaulted rooms and corridors below ground. The lower courtyard gives access to a small Archaeological Museum displaying locally excavated artifacts.

↑ Castle El-Mujamma St. ☐ daily. ↑ Archaeological Museum Tel (03) 235 1216. ☐ 9am-5pm


Shobak 8

dailv.

Road map C5. 60 km (37 miles) S of Tafila. *Tel* (03) 215 6020. to Shobak village, then taxi. daily.

Shobak, isolated on a rocky, conical hill in rough, barren surroundings at 1,300 m (4,265 ft) above sea level, is perhaps the most impressively sited castle in Jordan. It was called Krak de Montréal, or Mons Regalis, and was the first outpost (1115) built beyond the Jordan River by King Baldwin I of Jerusalem to guard the road from Egypt to Damascus. It resisted many sieges until 1189, when it fell to Saladin's troops.

The towers and walls are well preserved and decorated with carved inscriptions dating from 14th-century Mameluke renovations, but the inside is ruinous. Near the gatehouse, a well with over 350 dangerously slippery, spiral, rock-cut steps descends to a spring.



The impressive and well-preserved Crusader fortress at Kerak

Madaba 6

Road map C4. A 75,000. From Amman. Hussein bin Ali St, (05) 324 3376.

According to the Old Testament the Moabite city of Madaba was one of those conquered by the tribes of Israel, After changing hands several times it flourished under Roman dominion and by the 4th century AD it had become an important centre of Christianity with its own bishop. The town weathered invasions by the Persians and Muslims but declined under the Mamelukes and was completely abandoned during the 16th century. It was not reoccupied until the late 19th century.

The main attraction is the fabulous mosaic map housed in St George's Church in the town centre, but there is also an Archaeological Park encompassing the remains of several more 6th-century churches. all with impressive mosaics, including one depicting scenes from the legend of Adonis and Aphrodite. The Church of the Apostles on the southern edge of town has a mosaic depicting the sea goddess Thetis surrounded by fish and sea monsters.

St George's Church
8:30am (10:30am Fri &
Sun)–6pm daily.

Archaeological Park



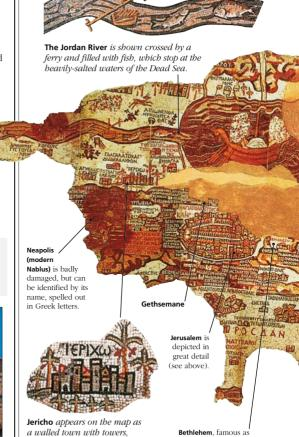
St George's Church, also known as the Church of the Map

The Madaba Mosaic Map

Mosaic gazelle from the man

In the late 19th century clashes with the Muslim community led to a group of Christians from Kerak voluntarily moving to the longuninhabited site of ancient Madaba. They were permitted to build new churches only on the

sites of old ones. In 1884, while clearing such a site, the mosaic map was uncovered. It was incorporated into the new St George's Church but was badly damaged in the process. It wasn't until ten years later that scholars recognized the great historic value of the mosaic, which was probably made during the reign of the Emperor Justinian (AD 527–65).



the birthplace of Jesus, is

shown as a small village

dominated by the Church of the Nativity.

agreeing with the evidence

found at the site of Tel Jericho.



The Madaba map, visited by up

to a thousand visitors a day

Karak sits on top of a high mountain HTOMAPCEAH

KAJACHARTITICAIMN

The Dead Sea is shown with two boats carrying salt and grain. The sailors have been hacked out, probably by iconoclasts who objected

to the representation of living beings in art.

> Beersheva, although / existing only in part, can be identified by

the text - and by its

accurate location in the

western Negev Desert.

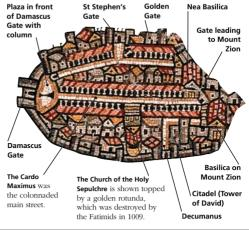


WHAT THE MAP SHOWS

The map is oriented east-west rather than north-south, with Palestine on the left and Egypt's Nile Delta on the extreme right. The cities and villages are located remarkably accurately for the time, and they are represented in plan form, corresponding to a large degree to modern cartography.

IERLISALEM AS DEPICTED ON THE MAP

In the 6th century, Jerusalem was still essentially the Roman city of Aelia Capitolina with its walls and gates, and the main streets of the Cardo Maximus and the Decumanus Identifiable landmarks include Damascus Gate and the Church of the Holy Sepulchre, as well as the long-vanished Nea Basilica (see p82) and Damascus Gate column.



Mamshit was a Nabataean city in the Negev Desert.

north from the Nile Delta.

> Pelusium was an important Byzantine-era city; it has long since disappeared.

The Nile is depicted as flowing east-west rather than the reality. which is from south to north.

The Mountains of Sinai

senarate the desert to the

Gaza was a major port


in ancient times with trade links to Egypt and Africa and, by its comparatively large size, the map accords it great importance.





Petra o

Petra is one of the world's most impressive and atmospheric archaeological sites. Its marvellously preserved rock-hewn tombs and temples once encircled a thriving metropolis. There has been human settlement here since prehistoric times, but before the Nabataeans (see b227) came. Petra was just another desert watering hole. Between the 3rd century BC and the 1st century AD, they built a superb city and made it the centre of a vast trading empire. In AD 106 Petra was annexed by Rome. Christianity arrived in the 4th century, the Muslims in the 7th and the Crusaders briefly in the 12th. Thereafter Petra lay forgotten until 1812 when rediscovered by IL Burckhardt (see p223).



The city's main street leads to the Temenos Gate, entrance to the sacred precinct of Oasr el-Bint Petra's most important temple (see pp228-9).

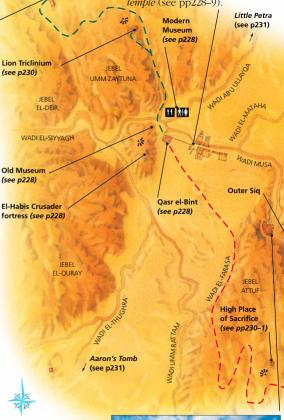


★ The Monastery

The imposing facade of the Monastery, or El-Deir, is 47 m (154 ft) wide and 40 m (131 ft) high. This magnificent Nabataean temble may later have served as a church (see pp230-1).

VISITING PETRA

- It is worth spending more than a day here. There are passes for 1-4 days.
- · Cars allowed up to ticket gate but not beyond.
- · Horses may be hired to take you the 900 m (half a mile) to Sig entrance.
- · Two-seater horse-drawn carts go from the ticket office to the Treasury. From there Petra can be covered on foot or camel.
- · Basic food and drinking water available in Petra.
- · Wear sunhat and highfactor sunscreen.
- · Avoid wandering off main walk routes without guide and water supply.
- A new visitors' centre is being built near the Siq.




The Theatre

Carved into the mountainside by the Nabataeans, probably in the 1st century AD, this theatre follows the standard Roman design of the time. It was large enough to seat up to 7,000 people (see p225).



PETRA 221



★ The Royal Tombs

These monumental façades sculpted into the mountain at the eastern end of the Petra basin create an awe-inspiring panorama when viewed from a distance (see pp226–7).

VISITORS' CHECKLIST

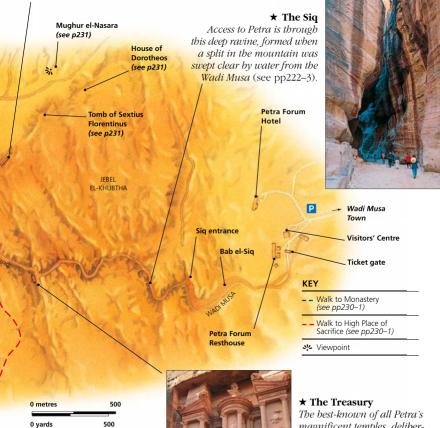
Road map C5. Wadi Musa,
260 km (160 miles) S of Amman.

■ to Wadi Musa from Amman,
Aqaba.
☐ 6:30am—sunset daily.

Ø passes sold for 1, 2, 3 or 4

days.
☐ 4sk at the Visitors'
Centre.
☐ Petra Visitors' Centre,
(03) 215 6020 (6:30am—5pm
daily). Do not photograph
Bedouin without their
permission. Museum
☐

9am—4pm daily.
☐ ☐




STAR SIGHTS

- ★ The Siq
- ★ The Treasury
- ★ The Royal Tombs
- ★ The Monastery

The best-known of all Petra's magnificent temples, deliberately positioned at the end of the Siq for maximum impact, the 1st-century BC Treasury takes its name from Bedouin folklore. They believed that the Khasneh el-Faroun (Treasury of the Pharaoh) was the magical creation of a great vizard who had deposited treasure in its urn (see p224).


The Siq: the Ancient Entrance to Petra

To reach the Siq, the narrow Gorge that leads into Petra, you must first walk 900 m (half a mile) along the wide valley known as the Bab el-Siq. This prelude to Petra has many tantalizing examples of the Nabataeans' appetite for sculpting monuments out of mountainsides. The entrance to the Siq is marked by the remains of a monumental arch. It is the start of a gallery of intriguing insights into the Nabataeans' past. These include water channels cut into the rock, Nabataean graffiti, carved niches with worn outlines of ancient deities, Nabataean paving stones, and eerie flights of steps leading nowhere. As the Siq descends, it closes in and at its deepest, darkest point unexpectedly opens out on Petra's most thrilling monument – the Treasury (see pp224–5).



Djinn Blocks


In Arab folklore these carved blocks, of which Petra has 26, house djinn (spirits). They may have been tower tombs.

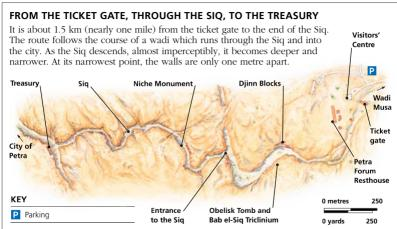


Obelisk Tomb and Bab el-Siq Triclinium


Two rock-cut tombs on the way to the Siq stand one above the other. They seem to be one complex but are, in fact, separate. The upper, probably earlier, Obelisk Tomb shows Egyptian inspiration. The lower structure, known as the Bab el-Siq Triclinium (funerary dining chamber), is a superb illustration of the Nabataean Classical style (see p225).

A votive niche, to one side of the remains of the monumental arch supports, was reached by steps.





PFTRA 223



Nabataean Pavements

The Sig was probably bayed by the Nahataeans in the 1st century AD. Substantial stretches of this paving can still be seen. Next to the most extensive stretch is the Niche Monument (see below)




Water Channels

The water channels were part of a sophisticated system of water conservation and flood prevention devised by the Nabataeans.



Entrance to the Siq

In ancient times, the Sig was entered via a monumental arch. It fell in 1896, leaving only traces of its supporting structures.



View of the Treasury

The first breathtaking glimpse of the Treasury is when its pink-bued, finely chiselled façade suddenly appears through a chink in the dark, narrow walls of the Sig. It is a moment filled with powerful contrasts.

The Niche Monument

Carved into a freestanding rock, a auarter of the way along the Sia. is a small Classical shrine Within the niche are two Diinn blocks, one of which has eyes and a nose.

The remains of the supports of the monu mental arch consist of a carved niche flanked by pilasters.



JOHANN LUDWIG BURCKHARDT

In 1812, after lying

Burckhardt in the disquise he assumed to enter Petra

hidden for more than 500 years to all except local Arabs. Petra was rediscovered by an explorer called Johann Ludwig Burckhardt.

The son of a Swiss colonel in the French army, he was an outstanding student with a thirst for adventure. In 1809 he was contracted by

a London-based association to explore the "interior parts of Africa". Three years later, after intense study of Islam and Arabic, he disguised himself as a Muslim scholar, took the name Ibrahim ibn Abdullah and set out for Egypt. On his way through Jordan, however, he was lured by tales of a lost city in the mountains. To get there, he had to persuade a guide to take him. Using the pretence that he wanted to offer a sacrifice to the Prophet Aaron, he became the first modern Westerner to enter Petra.


From the Treasury to the Theatre

Set deep in the rock and protected by the valley walls. the magnificent 1st-century BC Treasury creates a formidable first impression of Petra. As its design had no precedent in the city, it is thought that architects from the Hellenistic Near East were brought in to create it. From the Treasury the path leads into the Outer Sig, lined on both sides with tombs of all sizes, some half buried by risen. ground levels. At the end of the Outer Sig, in the midst of this great necropolis, is the Classical Theatre. Started by the Nabataeans and possibly added to by the Romans, it was a project requiring advanced engineering skills.



Treasury Tholos

The central figure may be the Petran fertility goddess El-Uzza. Bullet marks in the tholos and urn have been made over the years by Bedouin attempting to release hidden treasure.



From the Treasury to the Theatre tombs display a range of intermediate design styles. One, freestanding, uniquely combines Classical features with a crowstep . used as a battlement.

Eagle, Nabataean male deity symbol "Attic" burial chambers

were a device to protect


the dead from animals and tomb robbers.

The vertical footbolds may have been to aid the sculptors.

Mounted figures of Castor and Pollux, sons of Zeus, flank the portico.

THE OUTER SIQ

The artwork above shows some of the major constructions on the left-hand side of the Outer Sig as vou walk from the Treasury to the Theatre. In reality, of course, the route bends and twists and on both the left and right sides are a great number of other tombs and features of architectural interest that could not be included.



The single-divide crowstep was a design devised by the Nabataeans to complement the Classical cornice.

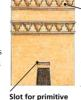
Treasury Interior

A colossal doorway dominates the outer court (left) and leads to an inner chamber of 12 sq m (14 sq yards). At the back of the chamber is a sanctuary with an ablution basin, suggesting that the Treasury was in fact a temple.

PFTRA 225

THE ARCHITECTURE OF PETRA

The Nabataeans were adventurous architects inspired by other cultures but always creating a distinctive look. The multiple crowstep can be seen as a design of the first settlers whereas complex Nabataean Classical buildings reflect a later, cosmopolitan Petra. However, the dating of facades is very difficult, as many examples of the simple "early" style appear to have been built during the Classical period or even later.



Multiple crowstep

This early design, seen in the Streets of Facades, was probably Assyrian-inspired. Fragments of the once brightly painted plaster pediments have been found.

Nabataean concave "horned" capitals

Sinale-divide crowsten lendina heiaht plaster pediment

Stacked look

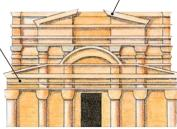
favoured by Nabataeans

Hellenistic broken pediment

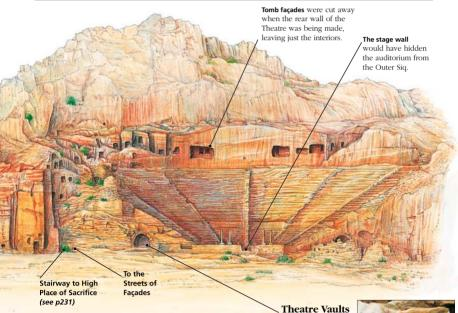



This intermediate style.

seen frequently in Petra. replaced multiple crowsteps with a huge single-divide crowstep, adding Classical cornices and pillars and Hellenistic doorways This style continued well into the 1st century AD.



Nabataean Classical designs, such as the Bah el-Sia Triclinium (above), are complex, possibly experimental fusions of Classical and native styles.





For access there were tunnels either side of the stage. Inside (right) these were dressed with painted plaster or marble.


Streets of Facades

Carved on four levels, these tightly packed tombs may include some of Petra's oldest facades. Most are crowned with multiple crowsteps.



The Royal Tombs

Carved into the base of El-Khubtha mountain, a short detour to the right at the point where the Outer Siq opens out on to Petra's central plain, are the Urn, Corinthian and Palace Tombs. They are collectively known as the Royal Tombs, their monumental size suggesting they were built for wealthy or important people, possibly Petran kings or queens. These tombs and their neighbours are also remarkable for the vivid striations of colour rippling through their sandstone walls, an effect heightened in the warm glow of the late afternoon sun. Particularly striking are the Silk Tomb and the ceiling inside the Urn Tomb.



Panoramic view of the Royal Tombs from the direction of the ruined city

The Ton whi was had

Palace Tomb

The largest of all the Royal Tombs, the Palace Tomb had a grandiose façade on five levels which was taller than the rock into which it was carved. The upper levels, since collapsed, had to be built up using large blocks of stone.




Corinthian Tomb There is no doubt that this was an important tomb in its day, but its design has baffled archaeologists because of its lack of symmetry. The doorways, each in a different style, are a clear illustration of this.

THE ROYAL TOMBS

First in the sequence of Royal Tombs is the towering Urn Tomb (far right), reached by a stairway. Its name refers to a relatively tiny urn on top. Further along is the badly eroded Corinthian Tomb, which seems to be modelled largely on the Treasury, and beyond that the Palace Tomb, thought to be based on Nero's Golden House in Rome.





THE NABATAEANS

The Nabataeans were a people whose original homeland lay in northeastern Arabia and who migrated westward in the 6th century BC, settling eventually in Petra. As merchants and entrepreneurs, they grasped the lucrative potential of Petra's position on the spice and

incense trade routes from East Asia and Arabia to the Mediterranean. By the 1st century BC they had made Petra the centre of a rich and powerful kingdom extending from Damascus in the north to Leuke Kome in the south and had built a city large enough to support 20–30,000 people. Key


ge enough to support 20–50,000 people. Rey to their success was their ability to control and conserve water. Conduits and the remains of terracotta piping can be seen along the walls of the Outer Siq – part of an elaborate system for



channelling water around the city. The Romans felt threatened by their achievements and took over the city in AD 106. Although the Nabataeans ceased to be an identifiable political group, Petra continued to thrive culturally for a time. In the end the transfer of trade from land to sea and two devastating earthquakes in the 4th and 8th centuries AD brought about the city's demise.



Greek (left) and Nabataean pottery vessels found at Petra



Urn Tomb Interior

In AD 447 the Urn Tomb was turned into a church and two of the four recesses in the back wall were combined to make an apse. A Greek inscription records the consecration.

Urn Tomb Arches

Two levels of arches support the large terrace in front of the Urn Tomb. Their appearance earned them a place in Bedouin folklore as sinister dungeons underneath a law court.



The Monastery (see p230)

The City of Petra

Just past the theatre, the Outer Sig opens out into a wide plain. The ruins of the city of Petra are in the middle of this vast basin and the path alongside the Wadi Musa leads down to the site. Today, fragmented remains of the main street and a few nearby buildings are almost all that is left of the great city that once filled the valley. The grand Roman-style Cardo would have been Petra's main artery, fringed with markets and leading to the city's most sacred temple, the Oasr el-Bint. This building, like all the important buildings around the Cardo, would have been lavishly decorated. Traces of ornate plasterwork and marble veneer can still be seen on its walls and steps.



from a point just past the Theatre

Little Petra (see p231)

temple

Aaron's Tomb

(see p231)



Modern Museum

Among the exhibits are a marble basin with lioness handles found in Petra . Church and a small carved plague of the Nabataean goddess al-Uzza (left) found in the Great Temple.

> The Old Museum is in a rock-cut tomb, built, unusually for Petra, with windows. It houses a collection of statuary.



Oasr el-Bint el-Faroun

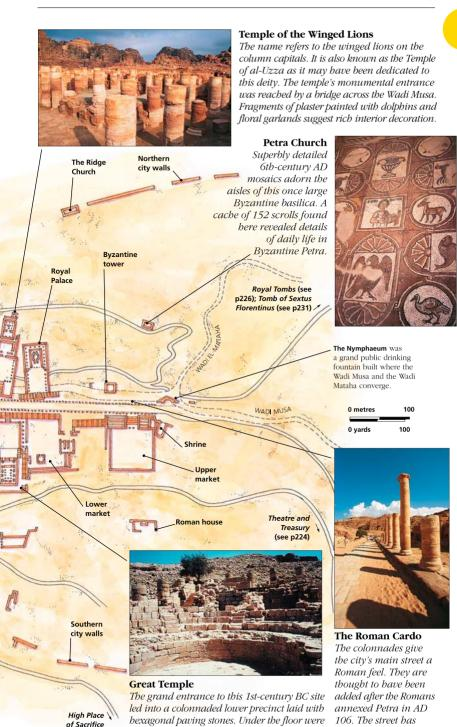
The name "Palace of the Pharaoh's Daughter" was a colourful invention of Bedouin mythology. The 1st-century BC building was probably Petra's main temple, the huge slab of stone at the foot of the steps being an altar to the sun god Dushara, chief deity of the Nabataean pantheon.



Temenos Gate

The imposing entrance to the sacred precinct of Qasr el-Bint had freestanding columns in front of its three massive, possibly metal-clad wooden doors. It probably dates from after the Roman annexation. The carvings of animal deities on its capitals are a Nabataean slant on an otherwise Classical design.

PETRA 229



extensive water ducts. Great stairways swept

function. The decor was red and white stucco.

up to a 600-seat auditorium, of uncertain

(see p230)


been partly restored by

Jordan's Department

of Antiquities.

Other Sites Around Petra

Many of Petra's most famous sights can be visited in half a day. However, having come so far, it would be a pity not to explore more of this unique capital of a vanished civilization. A full day is enough to do the basic route from the ticket gate to the ancient city (see p228), taking in the Royal Tombs (see p226), and to include a walk to either the Monastery or the High Place of Sacrifice. Two days will enable you to do the basic route, both excursions and leave you with time to explore the area around the Tomb of Sextius Florentinus. Of the more distant sights, Little Petra can be visited in a day, while two days should be allowed for Aaron's Tomb.




Façade of the Lion Triclinium

Walk to the Monastery


Just beyond the Qasr el-Bint (see p228) a path crosses the Wadi Musa. It leads past the Forum Restaurant to the start of an arduous but thoroughly worthwhile climb to one of Petra's most awe-inspiring and best-preserved monuments – the Monastery. The path, which cuts through the wadi, is paved in parts and features more than 800 rock-cut steps. The afternoon, when the sun is not directly in front, is the best time to do this walk.

A short detour off the main route, indicated by a Department of Antiquities signpost, leads to the Lion Triclinium This monument, with the peculiar keyhole effect in the façade, caused by erosion, has blurred leonine representations of the goddess al-Uzza guarding its entrance. Its largely Classical facade has unusually ornate Nabataean features, such as "horned" capitals with floral scrollwork. After this, the path to the Monastery rises steeply. There are occasional flights of steps through the winding and narrowing gorge,

and several interesting carved monuments along the way. Finally, the path slips between two boulders, and drops on to a wide, once-colonnaded. rock-cut terrace. Immediately to the right is the Monastery. Petra's most colossal temple. dedicated to the deified king Obodas 1, who died in 86 BC. Although it resembles the Treasury (see p224), it was never as ornate, even when statues adorned its niches. Its simple, powerful architecture. thought to date from the 1st century AD, is seen by many as the quintessential Nabataean Classical design (see p225). The interior has one large chamber with an arch-topped niche where the altar stood. It came to be known as the Monastery because of the many Christian crosses carved on its walls.



The Monastery's massive tholos crowned with an urn resting on Nabataean "horned" capitals



altar with the main altar behind

Walk to the High Place of Sacrifice


Midway between the Treasury and the Theatre, a rock-cut stairway, marked at the start by several diinn blocks (see b222), leads to the top of Jebel Attuf mountain. It is here. at 1.035 m (3.000 ft), that one of the best preserved of Petra's many places of sacrifice is located. The ascent, while gradual, requires stamina and a good head for heights, and is best attempted in the early morning. The first part of the summit is a large terrace with two 6-m (20-ft) stone obelisks. possibly fertility symbols. The second, reached by a northwards scramble past the ruins of a small Nabataean building. is another plateau.

Here, just beyond a rock-cut cistern, is the High Place of Sacrifice. In the centre of a large courtyard is a low offering table. Steps at the far end lead up to the main altar, which has a rectangular indentation in the top. The adjacent round altar has a basin with a carved channel, quite possibly for draining the blood of animal and human sacrifices. The nearby cisterns may have been used for ritual ablutions.

The path winding down the other side of Jebel Attuf into the Wadi Farasa PFTRA 231

valley is a spectacular stepped descent, sometimes with sheer drops. The first thing you see, carved into the rock face, is the Lion Monument representing the goddess al-Uzza. It was originally a fountain, perhaps for pilgrims to the High Place. with water pouring from the lion's mouth. Water channels and the shape of the lion's head and legs can still be seen.

Thereafter, the path becomes a series of steps leading to the delightfully secluded Garden Triclinium. The tomb takes its name from the surrounding greenery. On top of the tomb is a large cistern. Further along, to the left, is the Tomb of the Roman Soldier, so called because of the remains



Reautifully carved interior of the Triclinium, unusual for Petra

in one of the facade niches of a figure wearing the uniform of a high-ranking Roman officer, Although Classical, the facade has Nabataean "horned" capitals on top of the pillars. Opposite is the facadeless Triclinium, thought have been part of the Roman Soldier Tomb complex. It has the only carved interior in Petra and its niches, fluted half columns and cornice are spectacularly enhanced by the amazing bands of colour running through the walls and ceiling.

Further down the track is the relatively plain Broken Pediment Tomb. named after its most striking feature. Nearby is the elegant Renaissance Tomb. with the three urns above its arched entrance. Similar in style to the Tomb of Sextius Florentinus, it may date from the same period. Past this point the Wadi Farasa widens and the descent ends in the main valley, not far from the Qasr el-Bint (see p228).

Aaron's Tomb

This site is venerated by Muslims, Christians and Iews as the place where Moses's brother Aaron was buried. The white dome of the shrine can be seen from the High Place of Sacrifice, which may be a close enough viewing for most people. The iourney there involves Tomb, Petra's holiest place a three-hour ride on horseback and a hard threehour climb to the top of Petra's highest peak - Jebel Haroun. For those determined to go, a guide and adequate

Tomb of Sextius Florentinus


supplies are essential.

Beyond the Palace Tomb (see b226), along a track skirting the cliff, stands the Tomb of Sextius Florentinus. Despite its badly eroded north-facing

facade the beautiful and unusual details of its design are clearly visible. Above its entrance is a Latin inscription listing the positions held by Florentinus up to his last post as Governor of Arabia in AD 127 Further north is the

Carmine Facade with its vivid stria-

tions of red, blue and grev. Continuing alongside the Wadi Mataha brings you to a rock-cut complex known as the House of Dorotheos because of two Greek inscriptions found here. On the other side of the wadi is a cluster of homes and tombs known as



Tomb of Sextius Florentinus, Roman governor of the province of Arabia



The lonely mountaintop shrine of Aaron's

Mughar el-Nasara, including the fine Tomb with Armour. Local Christians were probably responsible for the many crosses etched into the walls.

Little Detra

Detail from ceiling

of the Painted House

This northern suburb of Petra. Sig el-Berid, has come to be known as Little Petra because it is like a miniature version of the main city. Situated 8 km (5 miles) north of Wadi Musa

town it is most easily reached by taxi. The journey on foot, north along the Wadi Abu Ullayga, which starts just past the Oasr el-Bint, is hard, but rewarding. A guide is essential Little Petra seems to have been a largely residential

settlement, as rela-

tively few tombs

have been discovered here. It may well have been where Petra's wealthy merchants had their homes. Just outside its Sig-like entrance, which was once controlled by a gate, are a large cistern and a Classical temple. The gorge, shorter

than the one leading into Petra, contains a simple temple. As you emerge from the quiet of the gorge into the town, the incredible profusion of facades is overwhelming, with houses, temples and cisterns carved into every exposed rock face. Flights of steps shoot off in all directions, evoking images of a bustling urban centre. One of Little Petra's main attractions is the Painted House with its plaster ceiling and walls delightfully decorated with flowers, vines, bunches of grapes, Eros with his bow and Pan playing his pipes.

Wadi Rum o

The desert landscape of Wadi Rum is one of the most awe-inspiring sights in the entire Middle East. Huge ochre-coloured rock pinnacles, weathered into bulbous, outlandish shapes, rise up 600 m (2,000 ft) from the flat valley floors, like islands in a sea of red sand. Hundreds of hiking and climbing routes wind their way up and around the many peaks. This area was once on a major trade route, and evidence of settlement here includes

ruins of a temple built by the Nabataeans (see p227) and carvings and inscriptions left by the later Thamud people. Today the region is still inhabited by semi-nomadic Bedouin tribes.



★ Lawrence's Spring

Not far from Rum village, this tranquil spring was described by TE Lawrence as "a paradise just 5 feet square". A Nabataeanbuilt water channel can be seen nearby.



Rum Village

The main settlement is a rapidly growing Bedouin village. The Rest House on the outskirts offers spartan accommodation and simple meals.

Nabataean Temple

Abu Aina

JEBEL OATTAR


Aqaba

Khazali Canyon

This steep defile is dotted with Thamudic inscriptions. It is possible to scramble 200 m into the canyon, starting on a ledge on the right-hand side.

STAR SIGHTS

- ★ Lawrence's Spring
- ★ Jebel Umm Fruth Rock Bridge



0 kilometres 4 0 miles 2 Agaba 🔪

Petra

ISHRIN

UMM

IEREI

HIBEIRA

IEBEL

WADI LEYYAH

KEY

Road

- Walk

Hike/scramble

Four-wheel-drive/camel track

Rock Map at Jebel Amud

In a cave 20 km (12 miles) northeast of Rum is a rock marked with indentations and lines. It is thought by some to be Disch Jebel Amud a topographical map of the area, dating from around 3000 BC.

JUMM ANFUS

IFREI ARII

ΙΠΑΥΠΑ

BARRAH

JEBEL


IFREI

RASHRAASHA



VISITORS' CHECKLIST

Road man C7 30 km (19 miles) SE of the Desert Highway (Route 53) Turn off 45 km (28 miles) N of Agaba. 💋 🌠 advisable for visiting the desert, Jeeps, camels and quides available at the Rest House or in Rum village. Rest House Tel (03) 201 8867.

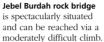


known as Jebel Makbras, is named after TE Lawrence's famous book, not, as is often suggested, vice versa, Wadi Sig Makbras, just to the south, provides hiking access to Wadi



Jebel Barrah

This large outcrop, seen here at its northern end, flanks beautiful Barrah Canyon, which is a stunning hike best negotiated from the south.






Lawrence of Arabia, the most famous British hero of World War I, earned his nickname for his exploits fighting alongside the Arab tribes that revolted against Turkish rule in 1915. Sent to Mecca in 1916 to liaise with leaders of the revolt. he then led many Arab guerrilla operations in the desert, including attacks on the Heiaz Railway, some launched from Wadi Rum. He also took part in the capture of Agaba and the advance on Damascus. The Seven Pillars of Wisdom, his account of the Arab Revolt, contains lyrical descriptions of the dramatic scenery around Wadi Rum.



★ Jebel Umm Fruth **Rock Bridge**

This dramatic natural phenomenon is one of several rock bridges in the area. It rises straight from the desert floor and can be climbed and crossed without difficulty.



JEBEL

BURDAH

Exploring Wadi Rum

There are essentially two main ways to explore the desert of Wadi Rum: through a combination of jeep and hiking, or by camel trekking. Jeeps allow you to travel further and faster, but the more traditional means of transport will bring you much closer to the stillness of the desert. Either way, make sure you carry lots of water and avoid travelling during the midday heat, especially in summer. For contact details of companies organising Wadi Rum expeditions, see page 309.



Jeeps, the best way to cover large distances quickly in Wadi Rum

Jeep Tours

A wide range of jeep tour options is posted at the main reception gate, 7 km (4.5 miles) before Rum village. If you have not pre-arranged a trip, you will be allocated a driver here. It is possible to join up with other travellers to share the cost of a jeep. There are two main areas to explore: the main southern section of Wadi Rum and the less-visited northern scenery closer to the village of Diseh.

The most popular destinations include the striking red sand dunes of Jebel Umm Ulaydiyya, the small oasis known as "Lawrence's Spring" and the narrow *siq* (gorge) of Khazali Canyon.

Other noteworthy attractions include the Nabataean inscriptions and petroglyphs of Anfaishiyya, the natural rock bridge of Jebel Umm Fruth and the various "sunset sites", which are all ideal places to witness the changing afternoon colours of the desert rocks.


Hiking

Many of the best trips offer a combination of jeep travel and hiking. The 5-km (3-mile) stroll through the towering walls of Barrah Canyon is a favourite option. Some hikes require a guide, such as the excellent hour-long scramble up to the Jebel Burdah rock bridge and the exciting halfday hike through labyrinthine Rakhabat Canyon.

Most trips require jeep transport to get you to the start of the hike. The only walk you can really do by yourself is from the visitor centre east to Makharas Canyon and back; take a guide if you are unsure of your route-finding skills.



Hikers taking a break with their Bedouin guides



Tourists on a camel-trek through the canyons of the Wadi

Adventure Activities

An excellent alternative to making arrangements on the spot is to arrange a more active itinerary in advance with one of Wadi Rum's excellent Bedouin guides. Most can arrange jeep and overnight trips but you'll need a specialist for climbing or canyoning. Overnight trips that combine a jeep excursion, camel ride and some rock

scrambling are very popular. Camel trekking is fun but the pace is slow and can be highly uncomfortable after a couple of hours. Still, it is undeniably the best way to get a feel for the desert in classic "Lawrence" fashion. The threeday ride from Wadi Rum south to Aqaba (see p235) is a challenging adventure.

Horse riding is possible on the periphery of the park, as is mountain biking over the desert flats.

It is well worth fitting in an overnight at a Bedouin camp during your visit. The larger fixed camps can be touristy but are fun nonetheless. The smaller ones shift location regularly and offer a more authentic, but also more basic, experience. The food is generally excellent; you may get to try mensaf (a Bedouin dish of lamb and rice) or, if you are lucky, a "Bedouin barbeque" - meat slowcooked in a desert oven called a zerb. Reclining by an open fire, gazing at the stars and sipping a mint tea in the stillness of the desert is perhaps the quintessential Wadi Rum experience.

Aqaba 🐠

The only Jordanian outlet to the sea, Aqaba is a very important commercial port town. The relentless stream of heavy trucks going to and coming from Amman along the Desert Highway is clear evidence of this

South of the town however. away from the busy port, the crystal clear waters are home to fabulous coral reefs. These are the main reason for Agaba's popularity with visitors, as they offer some of the best scuba diving in the world. Closer to the shore. many other types of water sports also help to provide escape from the extreme summer heat. Large sandy beaches stretch out along the coast, bounded by modern hotels, and the steep mountains behind form a spectacular natural backdrop.

Aqaba's long and glorious past also provides it with some notable archaeological sites to visit. It is thought to be close to the site of biblical Ezion-Geber, the large port which is said to have been built by King Solomon. Its existence has, however, yet to be proved.

The town's deep freshwater springs ensured that Aqaba became a popular caravan stop for merchants travelling between Egypt, the Mediterranean coast and Arabia. By the 2nd century BC, the now prosperous town had fallen



Ruins of the old fortified Islamic town of Ayla, in modern Agaba

(الحباء البد

Marine Aquarium

Sign to Aqaba Aquarium

under the control of the Nabataeans (see p227). Such prosperity saw it conquered by the Romans in AD 106, and later the Muslims in AD 630. Under Muslim control, Aqaba became an important stage on the pilgrimage to Mecca, and the Muslims built the fortified town of **Ayla**

nearby to the north. After suffering a major earthquake in 748, the town was rebuilt, and thrived with an increasing sea trade. Following

another earthquake in 1068 however, and then the Crusader conquests of the 12th century, the city was finally abandoned. You can visit the ruins at the Ayla digs, next to the coastal Corniche road. Much of the foundations of walls, towers and a series of buildings still remain. The Archaeological Museum,

next to the tourist office, features material from the digs, as well as illustrating the history of Aqaba.

The other main archaeological site in Aqaba is the Mameluke Fort, set between the palm trees on La Côte Verte. Built in the 16th century, its portal now bears the coat-

of-arms of the Hashemites, placed there after Lawrence of Arabia's troops conquered the port during World War I. The fort also served as

a caravanserai for hundreds of years, and some restored rooms pay testament to this more peaceful role.

By going west past the industrial port and just beyond the ferry passenger terminal you will come to the small Aqaba Marine Science Station Aquarium. This contains a collection of the most important species of the varied flora and fauna in the Gulf of Aqaba, including moray eels and deadly stonefish. It also displays information on the campaign to protect the Red Sea.



Sailing boats anchored in the Gulf of Agaba

X Aquarium

South Coast (near ferry terminal). **Tel** (03) 201 5145. 8am–5pm daily.



THE RED SEA AND SINAI

nce coveted by Egypt's pharaohs for its reserves of turquoise, copper and gold, Sinai is now equally prized by tourists for its white, palm-fringed sands and the limpid waters of the Red Sea, rich with marine life. Its close association with key episodes from the Old Testament also makes the Sinai's mountainous interior an area of deep religious significance for Jews. Muslims and Christians alike.

The Sinai Peninsula forms a triangle between the gulfs of Aqaba and Suez, two finger-like extremities of the Red Sea. Although the whole of Sinai is Egyptian territory, Israel and Jordan also have small stretches of Red Sea coast at Eilat and Aqaba, respectively.

The word "Sinai" probably derives from "Sin", the moon god worshipped in Egypt under the pharaohs. But the region is better known through the Bible as the "great and terrible wilderness" negotiated by Moses and his people in their epic 40-year journey from Egypt to the Promised Land. It's here that God supposedly first spoke to Moses through the medium of a burning bush and here, on Mount Sinai, that Moses received the Ten Commandments. The peninsula has been

crossed by countless armies, including most recently that of the Israelis, who held the region from 1967 to 1982 when it was returned to Egypt under the terms of the Camp David peace treaty. In the years since then tourism has boomed as southern Sinai and the peninsula's eastern coast have been developed with allinclusive resorts, such as Sharm el-Sheikh. But the wilderness is far from tamed Inland Sinai remains virtually uninhabited with barren mountains sheltering hidden oases such as Feiran, with its thousands of date palms. More dramatic still are the underwater landscapes of the Red Sea, where vast coral reefs provide a home for more than 1,000 species of marine life, making for one of the world's richest dive sites.



Divers filming at Eilat's Dolphin Reef

Exploring the Red Sea and Sinai

Most visitors head for where the mountains and desert meet the clear cool waters of the Red Sea; specifically, Eilat, Aqaba and, most picturesque of all, the Sinai peninsula's east coast. Its string of modern resorts, while uninteresting in themselves, are set against a backdrop of extraordinary natural beauty. Nuweiba, Dahab, Naama Bay and Sharm el-Sheikh are the largest and most well-developed tourism centres, but there are many smaller, more private beach retreats. St Catherine's Monastery can be visited as a day trip.

in traor-ma most many rine's

Aqaba, with a typical Red Sea scene of beach, palms and looming mountains

SIGHTS AT A GLANCE

Dahab **3** Feiran Oasis **8**

Mount Sinai

Nuweiba 2

Ras Muhammad National Park 6

St Catherine's

Monastery

Sharm el-

Sheikh **4** Taba **4**

Ras Sharatib Suez

FEIRAN OASIS 8

Gebel Serbal △
2073m △

Wadi Feiran

ST CATHERINE'S Desert
MONASTERY MOUNT SINAL
Gebel Katarina

Wadi el Sheis,

Gebel Giddat el 'Ila 2207m △

Wadi Mir

Ras

Ras Kanisa

FI Tur

Gibeil

Ras Abu

A Gebel Banat

St Catherine's Monastery, an ancient walled retreat in the Sinai Desert

GETTING AROUND

The coastal roads are good and the main resorts can be reached by car. Travelling in the Sinai interior is trickier, especially as foreigners are not permitted to stray off the main roads. Organized hikes or camel trips are perhaps the best options for those wanting to explore the desert. Buses serve coastal locations, as well as some places in the interior such as St Catherine's Monastery. Israeli and Jordanian visas and Sinai passes can be obtained at the borders (see p298).

Gebel el Thabt 2438m △ Gebel Sabbagb △

> Gebel Sahara 1459m △

Wadi Gharba

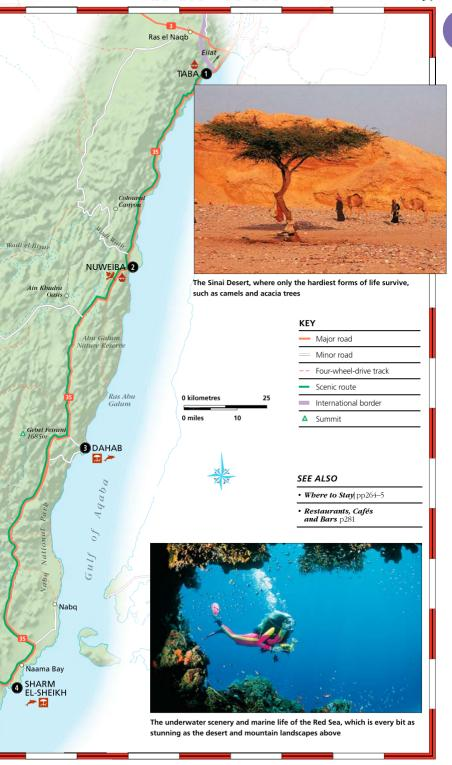
Gebel Umm Ri' A

Rlue

SINAI

RAS MUHAMMAD 5 NATIONAL PARK

Ras Muhammad



The Coral Reefs of the Red Sea

The Coral Reef is one of the richest ecosystems on earth. Visitors to the Red Sea cannot but marvel at the contrast between the barren, almost lifeless desert and the explosion of marine life on the coastal reefs. The waters are so clear that even from the surface you can appreciate the huge diversity of species inhabiting the reefs. Scuba divers can use the facilities of the many diving centres along the coast (see pp292–5). Remember that a reef is an extremely fragile and threatened environment and divers should look but not touch.



View of lagoon and the shallow waters covering the reef-top

The edge of the reef is the best place for snorkellers to appreciate its wealth of marine life.





The clown fish protects itself from the sea anemone's stinging tentacles with a layer of mucus, using its host as a refuge from predators and for laying its eggs.

Moray eel, emerging from its reefwall lair

> School of flag basslets, a very common species in the Red Sea



Manta rays are barmless plankton-eaters. Growing up to 6 m (20 ft) across, they are most common in open water or where there are strong currents.

Alcyonarians, brightly coloured soft corals

CORALS, THE ARCHITECTS OF THE REEF

Corals are animals, colonies of polyps, which require very precise conditions of water temperature and sunlight to grow. They take many forms – from hard rock-like corals, such as *Acropora* species, to the horny gorgonians which project from the reef into the current to feed on micro-organisms, to various soft corals. Most reefs are built over many thousands of years from the skeletons of hard corals.



Gorgonians filtering the water for plankton




An Acropora growing in still, shallow water



Feathery red plume of Klunzinger's soft coral

The sea fan is a horny coral, whose polyps emerge at nights to feed.

Jacks are usually seen in large schools in open water, but large solitary individuals will visit the reef





Carvings on the Haggar Maktub, in the desert near Nuweiba

Taba

Road map F5.

Since Israel returned ownership of the Sinai peninsula to Egypt in 1982, the small

coastal town of Taba has served as a border post between the two countries. A pleasing stretch of beach is overlooked by a five-star hotel Just under 20 km (12 miles) to the south is the new resort of Taba Heights



Saudi Arabian coastlines.

Between Taba and Taba Heights, just offshore is Pharaoh's Island (or Coral Island), which is dominated by an impressive Crusader fortress. Tickets for the boat across to the island are available from the Salah ed-Din Hotel on the coastal road.

Nuweiba 2

Road map F6. from Agaba (Jordan).

Nuweiba lies midway along the Gulf of Aqaba at the side of a promontory and consists of two distinct districts. To the south is the

luvuriant Nuweiba Muzeina oasis, which for centuries was a port for pilgrims going to Mecca. It now has many hotels and tourist villages To the north is Nuweiba el-Tarabin named after the

> . Bedouin tribe that lives here. You can visit the ruins of the large Tarabin fortress built in the 16th century by the Mamelijké sultan Ashraf el-Ghouri The Nuweiba area is rich in beaches. and diving and snorkelling sites.



Environs

Nuweiba makes a convenient starting point for trips to the Sinai interior. One of the most fascinating is to the Coloured Canyon, a narrow sculpted gorge created by water erosion. Its sandstone walls have taken on many hues of vellow, red and ochre due to the slow process of oxidation of the ferrous minerals in the rocks. The canyon opening can be reached by car from the Ain Furtaga oasis, about 15 km (9 miles) from Nuweiba on the road west, and thence by following the Wadi Nekheil track.

Another fascinating trip uses a jeep track from Ain Furtaga through the immense Wadi Ghazala to Wadi Khudra. Midway along the track you will come to the Ain Khudra

oasis, a lovely patch of palms and tamarisks seemingly wedged between the high. near vertical, red walls of the canvon. If you continue a little further along the trail you will come to the solitary . Haggar Maktub (Rock of Inscriptions). Since the Nabataean period, pilgrims going to Sinai have left graffiti carved on the rock.

Heading south from Nuweiba Muzeina along the coast leads to the Abu Galum Nature Reserve. A maze of narrow wadis penetrates the interior, with an abundance of plants and wildlife, such as foxes, ibexes and hyraxes. The beach at Ras Abu Galum is usually deserted except for a few Bedouin fishermen

Dahah

Road map F6.

In Arabic the word dahab means "gold", and the name derives from the sand on the beautiful beaches. The crown of palm trees, the beaches and the light blue sea make this one of the most popular localities in Sinai. It has grown up around the old Bedouin village of Assalah, which still survives today. The many camping sites, simple hotels and beachside restaurants attract an array of mainly independent travellers who lend a raffish air to the town.

Many also visit for the world-class diving sites around Dahab. Among the



Raccoon butterflyfish with diver, off the coast of Dahab in the Gulf of Agaba



Four Seasons Resort, one of numerous luxury hotels in Sharm el-Sheikh

most famous and dangerous are the "Canyon" and the "Blue Hole". Almost entirely surrounded by reef, the Blue Hole drops to a depth of 80 m (260 ft) only a few metres off the shore. Although many sites are for expert scuba divers only, there are still plenty of others suitable for beginners or snorkellers.

Sharm el-Sheikh 4

Road map E7. A page 1 Tourist
Office, Sharm el-Sheikh, (062) 601 900.

Until relatively recently, the most famous resort in Sinai was only a military airport. Situated on the western side of the Strait of Tiran, Sharm became famous when Egyptian president Nasser decided to block Israeli access to the Red Sea, thus provoking the 1967 war. Under Israeli occupation of Sinai, the first hotels were built and began to attract tourists, especially expert scuba divers. The Sharm el-Sheikh bay is still a military port, but the neighbouring Sharm el-Maiya bay has hotels, shops and small restaurants. Most of the tourist development, however, has focused on Naama Bay, a few kilometres to the north. This is the place that most people actually mean when they talk about Sharm el-Sheikh. It has a long beach with a host of luxury hotels and diving

as well as scuba divers out to the open sea. Here, in the Strait of Tiran, you can observe manta rays, sharks, dolphins and, occasionally, sea turtles. For those wanting to stay above water, tourists are taken in glass-bottomed boats to observe the coral reef from above. Other attractions include all manner of water sports, plus camel treks, quad biking and

excursions inland.

Another spectacular sight is the long reef under the cliffs to the west of the Ras Umm Sidd lighthouse.

Reachable from Gazelle at Ras Muhammad

land, here you

can admire a forest of gorgonians, huge Napoleon fish and, sometimes, barracuda.

Environs

A 29-km (18-mile) journey by jeep along the coast road north of Sharm el-Sheikh brings you to the 600-sq km (232-sq mile) Nabq National Park. This coastal park on the edge of the desert boasts crystal-clear lagoons and the most northerly mangrove forest in the world, which extends for 4 km (2.5 miles) along the shoreline. The hardy mangroves are able to live in salt water, making this is an extremely important environment, linking land to sea. It is used as a feeding ground by migratory birds, including storks, herons and many species of birds of prey.

Ras Muhammad National Park **9**

Road map E7. 20 km (12.5 miles) S of Sharm el-Sheikh. 🛧 🧫 to Sharm el-Sheikh, then taxi. 🔘 daily. 🍪 🎽

On the southern tip of the Sinai peninsula, where the waters of the Gulf of Suez and the Gulf of Aqaba converge, is a park instituted in 1983 to protect the incredibly varied coastal and marine

environment. It includes extensive coral reefs, a lagoon, mangroves and a rugged desert coastline, and there is a series of well-marked trails leading to the most interesting spots.

Id Among the most beautiful of these is the Ras Muhammad

headland, the southernmost point in Sinai. Formed from fossilized corals, the headland is surrounded by beautiful reefs. The diving sites are very varied, with both reefs and wrecks to explore. There are also long, sandy beaches and a clifftop "Shark Observatory".



National Park

centres. Boats take snorkellers | Entrance to Ras Muhammad National Park





St Catherine's Monastery 6

A community of Greek orthodox monks has lived here, in the shadow of Mount Sinai, almost uninterruptedly since the monastery was founded in AD 527 by Byzantine emperor Justinian. It replaced a chapel built in 337 by St Helena, mother of Emperor Constantine, at the place where tradition says that Moses saw the Burning Bush. The monastery was named after St Catherine only in the 9th or 10th century, after monks claimed to have found her body on nearby Mount Catherine.



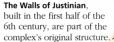
Library

The collection of priceless early Christian manuscripts is second only to that in the Vatican Library in Rome.



★ Icon Collection

Most of the monastery's 2,000 icons, such as this one of St Theodosia, are kept here, in the Icon Gallery.
A selection is always on public view in the Basilica



The Burning Bush

This spiny evergreen is said to be from the same stock as the bush from which Moses heard God's voice, instructing him to lead his people out of Egypt to the Promised Land.

Round Tower


The Chapel of the Burning Bush stands where it is claimed the miraculous bush seen by Moses originally grew.

STAR SIGHTS

- ★ Basilica of the Transfiguration
- ★ Icon Collection

★ Basilica of the Transfiguration

This magnificently decorated church owes its name to the 6th-century Mosaic of the Transfiguration in the apse. It can be glimpsed behind the gilded iconostasis that dates from the early 17th century.



Rell Tower

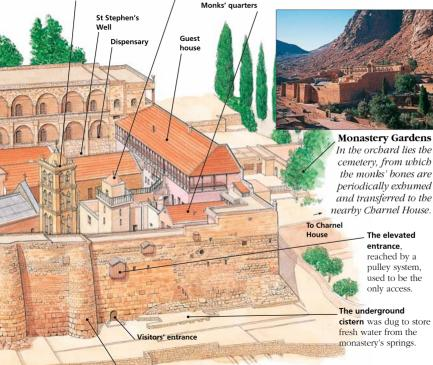
This was built in 1871 The nine hells were donated by Tsar Alexander II of Russia and are nowadays rung only on major religious festivals.

> The Mosque was created in 1106 by converting a chanel originally dedicated to St Basil.

VISITORS' CHECKLIST

Road map E6. Sinai, 90 km (56 miles) W of Dahab and Nuweiba. 10 km (6 miles) NE of monastery - from Taba Nuweiba or Dahab to St Catherine's Village (El-Milga), then taxi 3.5 km (2) miles). Petrol available at monastery. 9am-noon Mon-Thu, Sat. Greek Orthodox hols. Admission free, but offerings welcome

> The elevated entrance. reached by a pulley system, used to be the only access.



ST CATHERINE OF ALEXANDRIA

St Catherine is one of the most popular of early Christian female saints. Her legend, not recorded before the 10th century, recounts that she was a virgin of noble birth, martyred in Alexandria in the early 4th century. After being tortured on a spiked

wheel (hence the Catherine wheel), she was beheaded. Her body was then transported by angels to Sinai, where it was found, uncorrupted, some six centuries later by the local monks.




Detail from icon showing angels setting down the body of St Catherine in Sinai

Well of Moses

One of the monastery's main water sources, this is also known as the Well of Jethro, as Moses is said to have met his future wife, Jethro's daughter, here.

Exploring St Catherine's Monastery

Fortified by massive curtain walls, the monastery lies at the head of Wadi el-Deir (Valley of the Monastery), surrounded by high, red granite mountains. It is inhabited by about 20 Greek Orthodox monks, who follow the rule of St Basil, and the only buildings normally open to visitors are the Basilica and the Charnel House. Despite this and the constant crowds of pilgrims and tourists, the remote location in the heart of Sinai and spectacular, rugged scenery are awe-inspiring. For the reasonably fit, there are well-marked paths to the top of Mount Sinai and other nearby peaks.



Rock steps leading to the Gate of Confession on Mount Sinai near St Catherine's Monastery

Inside the monastery

Entry nowadays is through a small postern in the curtain wall, whose impressive thickness varies from 1.8–2.7 m (6–9 ft). Some sections of wall survive from the monastery's origins in the 6th century, but large-scale rebuilding took place in the 14th century, after an earthquake, and in 1800, on Napoleon's orders.

The monastery's Basilica was built in AD 527 with three aisles in typical Byzantine style. Eleventh-century, carved wooden doors open into the narthex (porch), where some of the monastery's splendid icons, all painted on wood, are displayed. The collection is exceptional for its size and quality, and because it contains the only examples of Byzantine

painting to have survived the Iconoclast era (726–843). Among them are a *St Peter* (5th–6th century), a *Christ in Majesty* (7th century), both in encaustic painting, and the *Ladder of Paradise* (7th century).

Carved cedar doors, made in the 6th century, lead into the central nave, which contains 12 columns topped by grey granite capitals and hung with icons showing the saints of the months of the year. The marble floor and coffered ceiling are 18th century. The iconostasis, dating from

1612, is by a Cretan monk, Jeremiah the Sinaite. The large figures represent Christ, the Virgin Mary and Saints Michael, Nicholas, Catherine and John the Behind it can be glimpsed the exceptionally beautiful 6th-



Coptic Cross in monastery wall

century Mosaic of the Transfiguration decorating the roof of the apse. It shows Christ surrounded by Elijah, Moses and the Disciples John, Peter and James. In the apse, (often closed), on the right, is a marble coffin containing the remains of St Catherine

The Chapel of the Burning Bush, behind the apse and also usually closed to the public, is the holiest part of the monastery. It was built on the site where God is thought to have appeared to Moses for the first time (Exodus 3: 2–4). Tradition says that the bush itself (see p246) was moved outside when the chapel was built.

The library has over 3,000 manuscripts in Greek, Coptic, Syriac, Arabic, Georgian, Armenian and Old Slavonic. The oldest is the 5th-century *Codex Syriacus*, one of the earliest existing copies of the Gospels.


St Catherine's has, uniquely for a Christian monastery, a mosque within its walls. It was built for the Bedouin who worked in the monastery and also as a way of avoiding attacks by the Muslims.

Outside the walls

In the gardens (see p247) are the monks' cemetery and the Chapel of St Triphonius. The latter's crypt holds the Charnel House containing the bones of deceased monks. The robed skeleton is that of Stephanos, a 6th-century guardian of the path to Mount



quality, and because it contains the only examples of Byzantine Moses receiving the tablets inscribed with the Ten Commandments from God, the only examples of Byzantine 6th-century wall painting, St Catherine's Monastery



Chapel of the Holy Trinity on the summit of Mount Sinai

Mount Sinai

Road map E6. Sinai, 90 km (56 miles) W of Dahab and Nuweiba.

According to tradition, Mount Sinai (Gebel Musa, the Mountain of Moses) is the Biblical Mount Horeb, where Moses spent 40 days and received the Ten Commandments (Exodus 24). Two paths climb to the 2,286-m (7,500-ft) summit from behind the monastery, both requiring three hours' walking. The route said to have been taken by Moses is the most tiring as it consists of 3,700 rock steps called the Steps of Repentance. There are several votive sites along the way.

A cypress-shaded plain, 700 steps below the summit, is the so-called Amphitheatre of the Seventy Elders of Israel, where those who accompanied Moses stopped, leaving him to go to the top alone. It is also called Elijah's Hollow, as Elijah is said to have heard the voice of God here. It contains St Stephen's Chapel and is where people spending the night on the mountain are asked to sleep. This is also where the second. longer but easier, path joins the first. Camels can be hired to this point, but the final 700 steps have to be done on foot.

On the summit is the small Chapel of the Holy Trinity (often closed). It was built in 1934 on the ruins of a 4th–5th-century church and is said to be where God spoke to Moses from a fiery cloud. Nearby is a small, 12th-century mosque and the cave where Moses spent the 40 days. The

summit offers grandiose views, but is often crowded. If you join the many who go up to see the sunrise or sunset, take a flashlight and warm clothes.

The mountain lies at the heart of the St Catherine Protectorate, a conservation area recognised as a Unesco World Heritage site. The area is ideal for trekking. One of the longer hikes is to the top of Mount Catherine (Gebel Katarina), Egypt's highest peak. Angels supposedly transported St Catherine of Alexandria's body here away from her torturers' wheel. Hikers can pick up informative booklets to trails in the area at the Protectorate Office in the village of El-Milga, 3.5 km from St Catherine's Monastery, All treks must be done with a Bedouin guide, which is also arranged through the office.

Feiran Oasis 🛭

Road map E6. Sinai, 60 km (37 miles) W of St Catherine's Monastery.

This is the largest and most fertile oasis in Sinai, verdant with date palms, tamarisks and cereal fields. Just south of the Bedouin village of adobe houses is a small, modern convent built with stone from the Byzantine bishop's palace which formerly stood here.

The oasis was the earliest Christian site in Sinai. Many chapels already existed here when, in 451, it became the seat of a bishopric. This governed St Catherine's Monastery until the 7th century, when Feiran's bishop was deposed for heresy and the city fell into ruin. Excavations have revealed its fortified walls, several churches and many other buildings. Feiran is said to be the place where Joshua defeated the Amalekites (Exodus 17).



Shaded gardens surrounding the convent in the Feiran Oasis

THE BEDOUIN OF THE SINAI PENINSULA

In Arabic the word *bedu* means "desert dwellers" and refers specifically to the nomadic tribes that live in Saudi Arabia, the Negev and Sinai. For centuries the Bedouin have lived in ____ close contact with nature, depending for their


livelihood on the breeding of sheep, goats and camels. Those in Sinai descend from the peoples who arrived from the Arabian Peninsula from the 14th to the 17th century. The last 20 years of the 20th century have seen a drastic change in their customs and traditions. Today,

their customs and traditions. Today, about 25,000 Bedouin live in Sinai. Many are still nomadic livestock breeders, while others live in permanent camps in wood and corrugatediron dwellings, making their living as guides, desert tour operators, or by working in large hotels on the coast.





TRAVELLERS' NEEDS



WHERE TO STAY 252–265
RESTAURANTS, CAFES AND BARS 266–281
SHOPS AND MARKETS 282–287
ENTERTAINMENT IN
THE HOLY LAND 288–291
SPORTING AND SPECIALIST HOLIDAYS


IN THE HOLY LAND 292-295



WHERE TO STAY

range of accommodation: from the luxury of the King David and the American Colony hotels. to the plain but welcoming hospices of the various Christian communities which cater for pilgrims and tourists alike. You will find even more varied accommodation in the rest of the Holy Land. Across Israel, kibbutz hotels offer moderately priced accommodation with good facilities and attractive country settings. Field schools are located near many of the

erusalem offers an impressive a country's nature reserves, and have cheaper, more basic rooms. By the Dead Sea there are many hotels and health resorts, while by the Red Sea and along the Sinai coast, large tourist. villages offer water sports and diving. Those who want to cater for themselves will also find many options at a range of prices, from rented Doorman at villas and apartments to the the King David many excellent youth hostels and camp sites. The listings on pages 256-65 give details on a selection of accommodation to suit every budget.



The towering Sheraton Hotel, Tel Aviv

GRADING AND FACILITIES

At least for the moment. there is no official hotel grading system in Israel, although hotels in Jordan do have their own rating system, with the best (4-5 stars) being comparable to a standard international hotel. Most of the Israeli hotels lie within the medium to high price range. with excellent levels of service and amenities. Rooms are normally equipped with airconditioning, televisions and minibars, with other facilities often including fitness centres, pools, and business suites. Most hotels also have bars and restaurants, as well as a dining area where a large buffet-style breakfast is served.

For disabled travellers, many hotels have wheelchair access, and bathrooms and other facilities which have been specially adapted. The largest hotels in the lewish areas are also equipped to satisfy the needs of practising Iews. These are classed as kosher hotels and they observe the main Jewish religious laws. especially those concerning the Shabbat and Kashrut. Many have synagogues and automatic lifts which can be used

during the Shabbat rest.

Larger hotels and tourist villages, such as those by the Red Sea, offer private beaches, scuba diving and a range of water sports; while the Dead Sea hotels, often more akin to health resorts, are ideal for those in need of pampering, with their therapeutic hot spas.

PRICES

Compared to Western standards, hotel prices in Israel and Jordan are usually rather high, although the same level of accommodation and service will cost you significantly less in Sinai. Hotel rates fluctuate widely, depending on the season and the various Christian, Muslim

and Jewish holidays, so make sure to verify the price before booking. The price of a room almost always includes breakfast, but not other extras. In Israel the room price also includes local taxes, although you can avoid the 17 per cent VAT by paving in foreign currency or on credit card. US dollars, especially, are taken almost everywhere, and all major credit cards are accepted.

Ín Iordan and Sinai the situation is slightly different. In the large hotels and tourist villages in Sinai all costs over and above the basic room price are subject to double taxation if paid together with the final bill, or on credit card. You can avoid this by paying in cash at the time. Also, listed room rates in Sinai and Jordan exclude tax, which can be as much as 23 per cent, so make sure that you know the final cost. Credit cards are accepted in both Sinai and Jordan, but when using cash, note, that while most major currency is taken in Sinai, you can only use dinars in Jordan.

BOOKING A HOTEL

During certain periods of the year, such as Christmas and Easter, or during Jewish holidavs - Passover, Rosh ha-Shanah, Yom Kippur, Sukkoth and Hannukah (see pp36-9) finding accommodation can be a real problem, especially in Jerusalem. In Israel as a whole, you may also have difficulty finding a room during the hottest months of



A reception room at the luxurious American Colony Hotel, Jerusalem

July and August, as this is the busiest time of year, with many Israelis also taking their own holidays.

It is, therefore, always wise to book well in advance and the Israel Hotel Association. the Kibbutz Hotel Chain field schools, youth hostels and some local bed-andbreakfast associations all have centralized booking services. which are often accessible via the internet and e-mail. The same also applies to many independent hotels and guest houses. If you do need to make arrangements yourself over the phone, most hotel staff can speak good English.

KIBBUTZ HOTELS

These hotels were first established as a source of supplementary income for the largely agricultural kibbutzim, and are completely separate from the very basic type of accommodation offered to those on kibbutz working

holidays (see p293). Located mostly in the country, they are ideally placed for visitors wanting a relaxing country break or a base near some of the region's archaeological attractions. Here again there is no grading system: accommodation ranges from very plain lodgings on working kibbutzim, offering bed and breakfast, to more comfortable (albeit

informal) hotel complexes with restaurants, swimming pools and other facilities. Most of the hotels are members of the Kibbutz Hotel Chain (KHC), the largest hotel group in Israel. As well as providing accommodation they also organize package tours adventure breaks, organized nature tours and fly-drive holidays. These can often be good options, as, owing to their often remote locations. many kibbutz hotels are not served by public transport, and may only be convenient if travelling by car.

Kibbutz hotels are very popular among the Israelis for their own vacations, especially during the Jewish holidays and in July and August. It is consequently difficult to find accommodation during these times, unless you book well in advance. Prices usually range between NIS 300–700 for a double room and breakfast, depending on the type of kibbutz and the season.

SELE-CATERING

In Jerusalem and throughout the rest of Israel you can find a wide selection of property to rent, from smart city apartments to luxury country homes. The cost can vary considerably, depending on the type of property you require, but if you are a large family or party, then it can often work out very reasonably when compared to the same length of stay in a hotel. One of the biggest agents dealing with rented holiday homes in Israel is Homtel

CHRISTIAN HOSPICES AND GUEST HOUSES

This type of accommodation. mainly in Jerusalem and near the holy sites, is a popular and inexpensive alternative to hotels. Clean and unashamedly basic, they are often centrally located. and for many are an ideal place to stay for a few nights. You don't have to be a practising Christian to lodge at the Christian hospices, but at times the house rules can be quite strict (you must leave the room early in the morning and the doors are locked at 10-11pm). For unmarried couples it may also be difficult to find a double room. Many guest houses have over the years become bona fide hotels, with their own special charm and character. In this case, prices are slightly higher, although they are still good value when compared to the large hotels.



Enjoying the view of Jerusalem's Old City from the terrace at the King David Hotel



Holiday-makers relaxing on one of the beautiful beaches at Eilat, on the Red Sea coast

YOUTH HOSTELS

For those on a tight budget youth hostels are ideal, and often the cheapest places to stay in Israel. They have no age limits either, so you will find a mixture of people staying at them, from young backpackers to many older travellers. There are plenty of hostels to choose from, with around 32 Israel Youth Hostel Association (IYHA) hostels, affiliated to Hostelling International, as well as a large number of independent ones.

Hostels in Israel are located in the major tourist areas -Ierusalem, Tel Aviv, Eilat and Galilee - and also throughout the rest of the country. Most offer single, double, and family rooms as well as the more usual dormitories, with prices starting between NIS 40 and NIS 120 per person. Israeli hostels are generally modern, with basic facilities and clean, simple accommodation. The price includes linen, and in the Israel Youth Hostel Association hostels it also includes breakfast. In the independent hostels you can pay for the room only, and be entirely self-catering

If you plan to stay at IYHA hostels for any length of time, you may want to pay for membership. While this is not compulsory, it does entitle you to preferential rates, and may be more cost-effective.

As well as providing basic accommodation, the IYHA also offers package tours. A range of different itineraries includes full dinner, bed-and-breakfast at a choice of hostels, and passes for public transport and national parks. They also organize fly-drive packages, which can be a cheap and easy way of seeing the country if you want to follow your own, more flexible, holiday schedule.

FIELD SCHOOLS

There are 24 Field Study Centres in Israel, run by the Society for the Protection of Nature in Israel (SPNI). These are located in the vicinity of some of Israel's major natural reserves, and were established as a way of promoting a better understanding of the country's natural environment and history through organized educational holidays, lecture programmes and summer schools. This is still their main focus, and their varied selection of organized holidays revolves around the region's diverse history, archaeology, geology, flora and fauna.

If you would prefer to visit

these areas on your own. these centres will also often offer accommodation at a daily rate. The rooms are simple but clean, and all include a private bathroom and air-conditioning. They mostly sleep between four and six people, although some double rooms are also available. If you are paying on a room-only basis, the cost is generally less than NIS 190 per person, although prices for the organized holidays can vary significantly depending on the type of itinerary. Booking in advance is obligatory, and the SPNI's centralized booking office can also reserve rooms at some of the kibbutz hotels located in the natural reserves and parks.



Sunbathing by the Dead Sea

CAMPING

There are campsites across Israel for those wanting to spend time under canvas and visit more remote places. Details can be obtained from the Society for the Protection of Nature in Israel (SPNI) or

of Nature in Israel (SPNI) or from tourist information offices. Prices start from NIS 12 per person, increasing at sites with better facilities. These may include launderettes, electricity points, shops, bars and swimming pools. Some places will also

hire out tents or trailer homes. Campsites in Jordan and Sinai are much less common, with fewer facilities. They are found only in some of the more popular national parks and at some Red Sea resorts.

In Israel, camping rough is also quite common, but choose a secluded public area and

leave the site tidy if you want to avoid problems. Places such as the West Bank and Gaza Strip are totally no-go areas, as are all military and border zones. If in doubt, check first. Also be very aware of your possessions and personal safety, especially if in a remote area and alone. Make sure that you have protection against mosquitoes, and check thoroughly for other unwanted guests, such as scorpions.

JORDAN AND SINAI

Parts of Sinai and Jordan offer the full spectrum of accommodation. Amman, in particular, has a full complement of international five-star chain hotels, including a Four Seasons, Grand Hyatt, Kempinski, Marriott, Le Meridien and Sheraton, plus a healthy budget scene in the

Downtown district. The choice is also broad at Wadi Musa (for Petra), although given the large number of visitors, it is wise to book well in advance, especially in March/April and September/October (peak times). Elsewhere in Jordan the choice is greatly diminished, although

the country is small enough that most sights can be visited from either Amman or Petra.

Major credit cards are accepted in all mid-range and top-end hotels in Jordan. A sales and service tax of up to 26 % is commonly added to bills.

Sinai resorts such as Dahab, Nuweiba and Sharm el-Sheikh offer many top-class resort hotels, many with prime beachfront locations, some boasting beautiful architecture and all offering a full range of facilities. from multiple bars and restaurants to dive and water sports centres. Such is the abundance of accommodation that a little internet research can sometimes throw up some bargain room rates. Peak seasons are during the Muslim feasts of Eid el-Fitr and Eid el-Adha (see p38), around Christmas and especially New Year, and during July and August: at such times you need to book ahead.

There are no proper hostels in Jordan or Sinai with an official national association, but there are many cheap hotels and dormitories that serve the same purpose. Dahab and other smaller Sinai resorts often have simple bambooconstructed huts for rent on the beach – these are especially popular with budget travellers.



Camping in the woods near the Sea of Galilee

DIRECTORY

CHRISTIAN

Christian

HOSPICES AND

GUEST HOUSES

Fax (03) 560 7710. khc_rsv@kibbutz.co.il

Israel Hotel Association SELF CATERING

29 Hamered Street,
PO Box 50066,
Jerusalem
Tel Aviv. Israel.
9 Coresh Stree

 Tel (03) 517 0131.
 Jerusalem,

 Fax (03) 510 0197.
 Israel 94144.

 Tel (02) 623 3459.

org.il Fax (02) 625 9330.

gigner@netvision.co.il www.accommodation.

Homtel

Jerusalem,

Jerusalem.

Israel 91074.

Tel (02) 645 2198

www.bnb.co.il

PO Box 7547.

Home Association of

KIBBUTZ HOTELS

Kibbutz Hotel Chain (KHC)

BOOKING

A HOTEL

41 Montefurie, Beit Nesuah, Tel Aviv, Israel 65201. **Tel** (03) 560 8118.

www.kibbutz.co.il

Good Morning Information Centre

 Jerusalem
 Jatta Gate

 9 Coresh Street,
 (opposite David Tower).

 Jerusalem,
 Tel (02) 627 2692.

 Israel 94144.
 Fax (02) 628 6417.

Tel (02) 623 3459. www.cicts.org

YOUTH HOSTELS

Israeli Youth Hostel Association (IYHA)

Jerusalem International Convention Centre, PO Box 6001, Jerusalem, Israel 91060. Fax (02) 655 8406. Fax (02) 655 8432/8431. www.youth-hostels.org.il

FIELD SCHOOLS

Society for the Protection of Nature in Israel (SPNI)

13 Heleni Hamalka St, Jerusalem, Israel.

Tel (02) 624 4605 (shop), (03) 638 8688 (rooms). **www**.teva.org.il

CAMPING

Society for the Protection of Nature in Israel (SPNI)

3 Hasfela St, Tel Aviv, Israel 66183. **Tel** (03) 638 8674. **www**.teva.org.il

Choosing a Hotel

The hotels in this guide have been selected across a wide price range for the excellence of their facilities. location or character. This section lists hotels in Ierusalem by area, with price ranges given in US dollars. For Jerusalem map references, see the Street Finder on pages 156–9; for further afield see back endpaper map.

PRICE CATEGORIES

Prices categories are per night for two people occupying a standard double room, with tax, breakfast and service included:

C Under \$65

\$ \$65-\$100 \$\$\$\$100-\$175 \$\$\$\$\$175-\$250 \$\$\$\$\$ Over \$250

THE MUSLIM OUARTER

Ecce Homo Convent

■ 11 E

41 Via Dolorosa, 97626 Tel (02) 627 7293 Fax (02) 628 2224 Rooms 120

Map 4 D2

Superbly situated on the Via Dolorosa, this hospice, built in 1856, is just a few minutes' stroll from Jerusalem's holiest sites. There are impressive Roman-era ruins underfoot and just outside the door, and a magnificent view of the Old City from the roof. The rooms are very modest but clean. www.eccehomoconvent.com

Austrian Hospice

#1 W Y

(8)

Via Dolorosa 37 Tel (02) 626 5800 Fax (02) 627 1472 Rooms 26

Map 3 C2

The historic Austrian Hospice of the Holy Family, inaugurated in 1863, serves as both a questhouse and a cultural centre. Just off the bustling Via Dolorosa, this island of calm has simple but attractively furnished rooms, a Viennese cafe, a garden and breathtaking views of the old city's roofscape. www.austrianhospice.com

THE CHRISTIAN AND ARMENIAN OUARTER

Casa Nova

國田園

(\$)

10 Casa Nova St. 97600 Tel (02) 627 1441 Fax (02) 626 4370 Rooms 89

Man 3 83

Just two blocks up the slope from the Holy Sepulchre, this simple Franciscan hospice, built in 1866, maintains a high quality of cleanliness and comfort. Its location and the good value it offers make it popular with pilgrimage groups so book well ahead. www.custodia.org/casanovaj

Maronite Monastery Hospice

彡 11 ■ &

25 Maronite Convent St, 97111 Tel (02) 628 2158 Fax (02) 627 2821 Rooms 27

Map 3 B4

Situated two blocks inside Jaffa Gate, this hospice, also known as Foyer Mar Maroun, is virtually across the street from the Citadel. Ensconced in a centuries-old building that is one of the most beautifully-kept in the Armenian Quarter, its rooms are spotless and well-maintained. www.maronitejerusalem.org

Christ Church Guest House

†1 **■** 24

SS

Omar Ibn el-Khattab Square, 97604 Tel (02) 627 7727 Fax (02) 628 2999 Rooms 24

Run by an evangelical Anglican organization founded in 1809, this hospice just inside Jaffa Gate was constructed in the 19th century on foundations that go back to Roman times. Rooms are small and plain but comfortable, and there's a good range of services. Very popular, especially during holiday periods. www.cmj-israel.org

THE MOUNT OF OLIVES AND MOUNT ZION

Mount of Olives

H Y

SS

53 Mount of Olives Rd Tel (02) 628 4877 Fax (02) 626 4427 Rooms 61

Map 2 F3

Set atop Jerusalem's highest hill, this welcoming, family-run hotel is just a short stroll from the Mount of Olives' many Christian, Jewish and Muslim sites, including the Mosque of the Ascension, which is next door. Eleven of the clean, quiet rooms have panoramic views of the Old City. www.mtolives.com

Seven Arches

HEY

(\$)(\$)

Ruba el-Adawiya St, Mount of Olives Plaza Tel (02) 626 7777 Fax (02) 627 1319 Rooms 196

Offering one of the most spectacular city panoramas in the world, this large, modern hotel, built in classic 1960s style, sits on top of the Mount of Olives. The rooms are comfortable and the service courteous. The Old City is a 15-minute walk down the hill, past half-a-dozen major Christian sites. www.7arches.com

MODERN IERUSALEM

Agron Guest House

■長

6 Agron St. 94265 Tel (02) 621 7555 Fax (02) 622 1124 Rooms 55

Man 1 Δ4

(2)

Sandwiched between the smart Rehavia neighbourhood and West Jerusalem's lively commercial heart, this hostel is a 10-minute walk from the Old City. The Conservative Jewish Movement has a religious and cultural centre next door. Rooms are institutional but comfortable. Reception is closed on the Sabbath. www.iyha.org.il

Δzzahra

H E Y

Man 2 D2

13 El-Zahra St. 97200 Tel (02) 628 2447 Fax (02) 628 3960 Rooms 15

6 Shama St. 94108 Tel (02) 620 3455 Fax (02) 620 3467 Rooms 51

SS

A small, family-run hotel on a quiet alleyway near East Jerusalem's commercial centre. Just a few blocks northeast of Damascus Gate, this place is known for its friendly atmosphere and service. Offers good value for money and has a well-regarded Middle Eastern restaurant www.azzahrahotel.com

Merkaz Shimshon-Beit Shmuel

₹1 **≣** &

99 **Map** 1 B4

Part of the Reform Jewish Movement's delightful Jerusalem campus, designed by Moshe Safdie, this place is deluxe by hostel standards. The views of the Old City and the Citadel are superb. King David St is around the corner and the centre of West Jerusalem is just a short stroll away, www.beitshmuel.com

Notre Dame

11 **■** & **Y**

SS

12 Ha-Tsanhanim St. 91204 Tel (02) 627 9111 Fax (02) 627 1995 Rooms 140

Map 1 B3

Built between 1885 and 1904 to house French Catholic pilgrims, this neo-Romanesque complex is now a Vatican-run ecumenical, cultural and pilgrimage centre. The guest rooms are comfortable and offer good value. It is situated across the street from the Old City's New Gate, which leads into the Christian Quarter. www.notredamecenter.org

Palatin

(\$)(\$) Map 1 A2

4 Agripas St, 94301 Tel (02) 623 1141 Fax (02) 625 9323 Rooms 28

On a pedestrianized street in the heart of West Jerusalem's commercial centre, around the corner from bustling King George St. this hotel has been run by the same family since it was built in 1936. It is close to Mahaneh Yehuda food market. The rooms are modest but modern, and one has a balcony, www.hotel-palatin.co.il

St Andrew's Scottish Guest House

71 E

(S)(S)

1 David Remez St 91086 Tel (02) 673 2401 Fax (02) 673 1711 Rooms 20

Map 1 85

This delightful hospice has large, simple bedrooms and a somewhat colonial atmosphere, which is not surprising since the all-stone building dates from the late 1920s. Situated a short walk from the cafés and restaurants of Emeq Refaim St. There is disabled access to one room. www.scotsguesthouse.com

Jerusalem

11 ■ 24 ▼

(\$)(\$)(\$)

Nablus Road, 97200 Tel (02) 628 3282 Fax (02) 628 3282 Rooms 14

Map 1 C2

Situated just north of Damascus Gate and housed in a 19th-century Arab house, this place has been run by the same family since 1960. It has spacious rooms with high ceilings, all elaborately furnished in traditional Oriental style. There's a delightful, vine-shaded garden terrace and the service is excellent. www.jrshotel.com

Novotel Jerusalem

H A W E & Y

(\$)(\$)(\$) Map 1 C1

Built in the early 21st century, this large hotel features ultra-modern facilities, an outdoor swimming pool, three restaurants, two bars and spacious, modern rooms. It is situated about 1 km (half a mile) north of the Old City so sites ranging from Mea Shearim to the Church of the Holy Sepulchre are just a short stroll away. www.accor.com

St George

11 & V = 24 Y

(\$)(\$)(\$)

8 Salah ed-Din St, 95908 Tel (02) 627 7232 Fax (02) 628 2575 Rooms 47

9 St George St, 97200 Tel (02) 532 0023 Fax (02) 532 0011 Rooms 397

Map 1 C1

Situated just two blocks north of Herod's Gate and the Muslim Quarter, this hotel is in the heart of East Jerusalem's commercial centre. It was opened by lordan's late King Hussein in 1965 and still has a 1960s feel, especially in the lobby. Rooms overlooking Salah ed-Din St can be noisy. www.hotelstgeorge-jer.com

YMCA Three Arches

H & V I Y

\$\$\$

26 King David St, 94101 Tel (02) 569 2692 Fax (02) 623 5192 Rooms 55

Map 1 A4

Housed in a richly decorated, landmark building dedicated in 1933, the YMCA is just across the street from the King David Hotel. It has a unique Mandate-era ambience and offers superb views of the city, especially from the belltower. Rooms are unexciting but comfortable. Has good sports facilities and offers excellent value. www.ymca3arch.co.il

Mount 7ion

11 🙈 🔻 🗏 & Y

\$\$\$\$ Map 1 B5

17 Hebron Rd, 93546 Tel (02) 568 9555 Fax (02) 673 1425 Rooms 134

Built in 1882 as a British-run hospice, this hotel has comfortable, well-furnished rooms with lots of character. Many afford fine views of Mount Zion, the Hinnom Valley, the Judean Desert and, on clear days, the hills of the Hashemite Kingdom of Jordan. Guests can stroll through the delightful gardens at the back of the hotel. www.mountzion.co.il

American Colony

23 Nablus Rd 97200 Tel (02) 627 9777 Fax (02) 627 9779 Rooms 84

This hotel was founded in 1902 by the American family that still own it. Long the preferred hang-out of journalists and diplomats, the fabled American Colony pampers visitors with classic Arabian architecture, a flowery Turkish courtyard, Jush gardens and plenty of Oriental charm, www.americancolony.com

King David

11 A V = 6 24 Y (\$(\$)\$(\$)\$

23 King David St, 94101 Tel (02) 620 8888 Fax (02) 620 8880 Rooms 237 A favourite with American Presidents, the historic King David, built of pink sandstone in 1931, is famed for its King Solomon-style lobby, grassy gardens and Mandate-era atmosphere. Rooms have classic styling; the pricier ones afford stunning views of the Old City. Amenities include a tennis court and two kosher restaurants, www.danhotels.com

FURTHER AFIELD

Yitzhak Rabin Youth Hostel & Guest House

■長

1 Nahman Avigad St. Givat Ram. 91390 Tel (02) 678 0101 Fax (02) 679 6566 Rooms 77

A striking and modern establishment whose facilities are positively deluxe by hostel standards, making it an excellent value option for families. Situated near the Israel Museum, the Givat Ram campus of the Hebrew University, the Valley of the Cross and the Knesset, it is served by buses 7 and 19 from the Central Bus Station. www.iyha.org.il

A Little House in Rakah

H E Y

(8)

(8)

1 Yehuda St. Bakah, 93627 Tel (02) 673 7944 Fax (02) 673 7955 Rooms 35

About 2 km (1 mile) due south of the King David Hotel, this welcoming place has an arched and colonnaded facade. modest rooms and a garden restaurant. The Sherover Promenade in Talpiyot and the Emed Refaim St restaurant zone are close by. www.o-niv.com/bakah

Neve Shalom/Wahat al-Salam Hotel

11 2 E X

(\$(\$)

Neve Shalom/Wahat al-Salam, 99761 Tel (02) 999 3030 Fax (02) 991 7412 Rooms 39

Located in a quiet, rural community in which Jews and Palestinians live together and work towards peaceful coexistence, this hotel's name means "oasis of peace". It has modest rooms in single-storey buildings and is situated about 30 km (19 miles) west of Jerusalem, south of Latrun, so guests need to have a car. www.nswas.com/hotel

Notre Dame de Sion Guest House

SS

23 Ha-Oren St. Ein Karem. 95744 Tel (02) 641 5738 Fax (02) 643 7739 Rooms 28

About 8 km (5 miles) west of the Old City in a delightful natural setting, this peaceful, stone-built B&B was built as a French convent in the mid-1800s. Still run by nuns, it has simple, spacious rooms, a cafeteria and a large, peaceful garden that lends itself to contemplation. Rooms have neither phone nor TV. www.sion-ein-karem.org

Amhassador

11 ₩ ■ 7

SSS

Nablus Rd, Sheikh Jarrah, 97200 Tel (02) 541 2222 Fax (02) 582 8202 Rooms 115

Situated in the attractive East Jerusalem neighbourhood of Sheikh Jarrah, with its many consulates, this comfortable hotel is about 2 km (1 mile) north of the Old City and about 1 km (half a mile) west of Mount Scopus. It has a vineshaded terrace and tasteful rooms. Limited disabled access, www.jerusalemambassador.com

Ramat Rachel

刊绘罗圖长了

SSS

Kibbutz Ramat Rachel, 90900 Tel (02) 670 2555 Fax (02) 673 3155 Rooms 164

On the southern outskirts of Jerusalem, this hotel is on the grounds of Kibbutz Ramat Rachel, which was founded in the 1920s. The large, grassy gardens and some of the rooms afford fine views of the Judean Desert. The hotel has a first-rate swimming, fitness and spa complex (additional fee to use fitness and spa facilities). www.ramatrachel.co.il

THE COAST AND GALILEE

BEIT ALFA (BETH ALFA) Beit Alfa Guest Rooms

≋ 🗏 હ

Kibbutz Beit Alfa, 10802 Tel (04) 653 3026 Fax (04) 653 3882 Rooms 39

Map (2

At the foot of Mount Gilboa, this kibbutz guesthouse is on the grounds of Kibbutz Beit Alfa, known for its ancient synagogue, Japanese garden, mini-zoo and herd of dairy cows. The modest rooms, in low-rise, kibbutz-style buildings, come with a microwave and a fridge. www.beit-alfa.com

BEIT SHEAN Beit Shean Guest House

11 & **E** & Y

(\$)

126 Menahem Begin Ave, 11741 Tel (04) 606 0760 Fax (04) 606 0766 Rooms 62

Map C2

Housed in an impressive, ultra-modern stone building and endowed with functional but comfortable facilities, this hostel is an excellent base for visits to the Beit Shean antiquities, the Beit Alfa synagogue and Belvoir Castle. A humourous wall mural with thousands of tiny figures illustrates daily life in ancient Beit Shean. www.iyha.org.il

CAFSARFA Dan Caesarea

Ⅱ 無 🗑 🗏 長 24 🔻 SSSS

Caesarea 30600 Tel (04) 626 9111 Fax (04) 626 9122 Rooms 114

Man B2

Surrounded by some of the most beautiful coastal scenery in Israel, this quiet hotel is next to Israel's only 18-hole golf course. The superb Roman ruins of Caesarea are a five-minute drive away. The hotel offers a wide variety of sports activities, including scuba diving and sailing. Some rooms have sea views, www.danhotels.com

CARMEL FOREST Carmel Forest Spa Resort

11 A V = 6 24 Y (\$(\$(\$(\$)\$)

Near Kibbutz Beit Oren, 31900 Tel (04) 830 7888 Fax (04) 830 7886 Rooms 126

Man R2

Overlooking the Mediterranean and amid the natural beauty of Mount Carmel, this luxury spa-hotel offers a wide variety of spa and health treatments, as well as cooking, wine and yoga courses. Amenities include a genuine Turkish hammam and two swimming pools. Guests must be 16. Cellphones can be used only in rooms. www.isrotel.co.il

GOLAN HEIGHTS Golan Field School

Katsrin 12900 Tel (04) 696 1234 Fax (04) 696 5033 Rooms 34

Man C2

On the edge of the Golan's largest town, this hostel is run by the Society for the Protection of Nature in Israel The base spartan rooms situated in a grassy campus, and is an ideal base for visiting the Golan countryside, including Yehudiva Nature Reserve, and the area's Roman-era lewish archaeological sites, www.aspni.org

GOLAN HEIGHTS Alaska Inn

æ I & Y

\$(\$)(\$)

Metulla, 10292 Tel (04) 699 7111 Fax (04) 699 7118 Rooms 60

Man C1

Overlooking Lebanon's Ayun Valley from a spot 20 km (12 miles) west of Banias Spring on the Golan Heights, the village of Metulla is "Israel's Switzerland". The hotel is an ideal base for exploring the northern Golan and the far north of Galilee. Local attractions include the Canada Centre ice-skating rink, www.alaskainn.co.il

HAIFA Dan Panorama

11 & V = 24 Y

SSS

107 HaNassi Ave. 34632 Tel (04) 835 2222 Fax (04) 835 2235 Rooms 266

Map B2

Occupying two high-rise towers perched high on top of Mount Carmel, this deluxe hotel offers breathtaking Mediterranean panoramas and affords easy access to the charms of Central Carmel. Pricier rooms look out on Haifa Bay. Situated very near the upper station of the Carmelit funicular railway and the zoo. www.danhotels.co.il

KFAR PEKI'IN Peki'in Youth Hostel & Family Guesthouse

(\$)

Kfar Peki'in, 24914 Tel (04) 957 4111 Fax (04) 957 4116 Rooms 50

Nahsholim, 30815 Tel (04) 639 9533 Fax (04) 639 7614 Rooms 128

Man C2

This modern, well-appointed hostel is situated in a Druze village in the Galilee hills, 7 km (4 miles) southeast of Maalot-Tarshiha, with views of Mount Meron. Walking tours and hosting by local families help guests get a sense of Druze life and culture. Served by Egged bus 44 from Nahariya and bus 271 from Haifa. www.iyha.org.il

NAHARIYA Carlton Nahariya

11 益 🗑 🗏 🕹 🛂

999

23 HaGaaton Blvd 22444 Tel (04) 900 5511 Fax (04) 982 3771 Rooms 200

Man R2

Situated 10 km (6 miles) north of Akko on the café-lined main street of the seaside resort of Nahariya, this hotel is just steps from the beach. The comfortable, airy rooms have a modern, Mediterranean ambience. Amenities include spa treatments, a sun terrace with sea views and free bicycles. www.carlton-hotel.co.il

NAHSHOLIM Nahsholim Seaside Resort

#1 **≣** &

≣ક

(\$)(\$)(\$) Map B2

Set on a bay along Israel's most gorgeous strip of Mediterranean coastline, this kibbutz-run tourist village is a short walk from the delightful Dor Nature Reserve and a string of fish ponds that attract flocks of migrating birds, making it a great location for bird watchers, if not the local fish farmers. www.nahsholim.co.il

NAZARETH Plaza Hotel

11 £ 7 = 6 Y

(\$)(\$)(\$) 2 Hermon St, Upper Nazareth, 17502 Tel (04) 602 8200 Fax (04) 602 8222 Rooms 184 Map B2

The Plaza is a modern, 10-storey hotel known for its convenient facilities, efficient service and central Lower Galilee location rather than its character. It makes a good base for car trips to Nazareth, Megiddo, Tsipori, the Jezreel Valley and Beit Alfa. Amenities include a sauna and a jacuzzi. www.israelhotels.org.il

ROSH PINA Auberge Shulamit

David Shuv St, Rosh Pina, 12000 Tel (04) 693 1494 Fax (04) 693 1495 Rooms 4

(\$)(\$)(\$) Map C2

In one of the oldest and most charming Jewish villages in Galilee, this old basalt house, built in the 1930s, is decorated with exquisite taste and attention to detail. The rooms have jacuzzi baths. The breakfasts are superb and the fine restaurant affords a breathtaking view. Weekends are booked up long in advance. www.shulamit.co.il

ROSH PINA Mizpe Hayamim

On Hwy 89 between Safed and Rosh Pina, 12000 Tel (04) 699 4555 Fax (04) 699 9555 Rooms 99

Map (2)

Midway between Rosh Pina and Safed, on a hillside perch overlooking the Sea of Galilee and Golan, this ultraluxurious resort is a great place to be pampered. Surrounded by orchards and gardens, its exquisitely designed rooms exude French style. The spa offers some uniquely Galilean treatments. www.mizpe-hayamim.com

SAFED Ruth Rimonim Inn

æ v ≣ v

\$\$\$\$

Tet-Zayin St, Safed, 13110 Tel (04) 699 4666 Fax (04) 692 0456 Rooms 81

Map (2)

In the heart of Safed, the ruins of a 17th-century inn have been transformed into one of Galilee's most attractive hostelries. The atmospheric rooms, built partly of stone, have a very local flavour, and most come with fine views of Mount Meron. There are also spa facilities. www.rimonim.com

SEA OF GALILEE YMCA Peniel-by-Galilee

≅ ■

S(**S**)

On Hww 90 north of Tiberias 14101 Tel (04) 672 0685 Fax (04) 672 5943 Rooms 13

In a superb lakefront location, this questhouse is ensconsed in a lovely stone building with lots of character and is awash in greenery. The ornate Middle Eastern-style lobby and the lovely chapel are a feast for the eyes. Rooms are simply furnished; the best ones come with great lake views. Lakewater swimming pool, www.ymca-galilee.co.il

SEA OF GALILEE Nof Ginosar

H A E A Y

999

Kibbutz Ginosar. 14980 Tel (04) 670 0300 Fax (04) 679 2170 Rooms 170

Man C2

On the lakeside, 7 km (4 miles) north of Tiberias, this sprawling, grassy place has a fine beach and is a superb choice for a stay by the Sea of Galilee, Rooms are simple, pleasant and comfortable, Kibbutz-style holiday bungalows with kitchenettes are also available, www.ginosar.co.il

SEA OF GALLIEF Scots Hotel

H A E Y

SSS

1 Gdud Barak St. Tiberias 14100 Tel (04) 671 0710 Fax (04) 671 0711 Rooms 69

Man C2

Full of character, this former hospital was founded in the late 1800s and is still owned by the Church of Scotland. Sitting on the lakefront and surrounded by a lovely garden, it is an oasis of tranquility in the town centre The modern and very attractive facilities include a spa and in summer a swimming pool www.scotshotels.co.il

SEA OF GALILEE Vered HaGalil Guest Farm

11 28 **E** X

(\$)(\$)(\$)

On Hwv 90 between Tiberias and Rosh Pina, 12385 Tel (04) 693 5785 Fax (04) 693 4964 Rooms 18 Map C2

This quiet, family-run ranch, which doubles as a horseback riding school, offers individual stone-and-wood cottages and cabins, each with lots of woody furnishings and a veranda. The rustic restaurant serves up American fare. The stables supply horses for riding tours of the area, www.veredhagalil.co.il

SEA OF GALILEE Rimonim Galei Kinneret

Right on the shore of the Sea of Galilee, this luxurious spa hotel offers classy, up-to-date facilities and a wide variety of health and beauty treatments. Rooms are decorated in a contemporary style and many come with delightful watery views. Activity options include water-skiing. www.rimonim.com

SHLOMI Shlomi Youth Hostel

≣હ

(\$)

Shlomi, 22832 Tel (04) 980 8975 Fax (04) 980 9163 Rooms 100

Man R2

Map (2

Clean and quiet, if a bit old-fashioned, this unpretentious hostel makes a good budget base for exploring the far northwest of Galilee, including Akko and the coast around Nahariya. Served by Egged buses 22 and 23 from Nahariya, www.ivha.org.il

TEL AVIV HaYarkon 48 Hostel

≣ & Y

(\$)

48 HaYarkon St. 63305 Tel (03) 516 8989 Fax (03) 510 3113 Rooms 18 & dormitories

1 Fliezer Kaplan St. Tiberias, 14209 Tel (04) 672 8888 Fax (04) 679 0260 Rooms 120

Man R3

Just two blocks from the city's broad, sandy beach and a five-minute walk from the Carmel Market. this bright vellow hostel is welcoming and cheery. Many of the private rooms come with balconies. Dorm beds are cheap. Amenities include bicycle parking and a pool table. www.hayarkon48.com

TEL AVIV Old Jaffa Hostel & Guest House

(S)(S)

13 Amiad St, 68139 Tel (03) 682 2370 Rooms 23

Map *B3*

Just around the corner from Jaffa's famous flea market and Clock Tower, this atmospheric hostel occupies an Ottoman-era residence with sky-high ceilings and a mellow rooftop lounge offering views of the Mediterranean. Dorm beds are cheap. Breakfast is not included but is available in nearby cafés. www.telaviv-hostel.com

TEL AVIV Dizengoff Square Apartments

Map B3

89 Dizengoff St & 4 Dizengoff Circle, 64396 Tel (03) 524 1151 Fax (03) 523 5614 Rooms 60

Occupying two Bauhaus-style buildings at Dizengoff Circle, the ever-lively focal point of central Tel Aviv, this place offers tastefully furnished apartments with kitchenettes. Larger suites come with sofas and a kitchen table. Excellent value for money in a great location. www.hotel-apt.com

TEL AVIV Dizengoff Suites Hotel

11 **3** 6 Y

(\$)(\$)

39 Gordon St, 63461 Tel (03) 523 4363 Fax (03) 527 3524 Rooms 20 Man R3

On the corner of lively Dizengoff St, midway between the beach and Rabin Square, this family-run place has suites with kitchenettes, fridges and, in most cases, balconies. Breakfast can be bought at the stylish, Italian-style caférestaurant on the ground floor. www.dizengoffsuites.co.il

TEL AVIV Alexander

11 ∀ ≣ & 24 Y

3 Habakuk St, 63505 Tel (03) 545 2222 Fax (03) 546 9346 Rooms 47

SSS Map *B3*

This all-suites hotel sits at the northern entrance to Metzitzim beach, just two blocks south of the Tel Aviv Port nightlife area and a few minutes on foot from HaYarkon Park and the Yarkon River Estuary. The spacious suites come with a kitchenette and a work area, and can accommodate up to seven people. www.alexander.co.il

TEL AVIV Cinema

≣ હ

\$\$\$ Map B3

1 Zamenhof St, 64373 Tel (03) 520 7100 Fax (03) 521 7101 Rooms 82

In a former cinema right on Dizengoff Circle, this stylish hotel has a film-themed lobby that is as evocative of 1930s elegance as its curvaceous, Bauhaus-style façade. Some rooms have balconies and/or kitchenettes. Amenities include a sun roof, sauna and jacuzzi. www.atlas.co.il

TEL AVIV Dan Panorama

11 A V = 6 24 Y

Charles Clore Park. 68012 Tel (03) 519 0190 Fax (03) 517 1777 Rooms 500

\$\$\$ **Man** 83

Overlooking a grassy, seafront park midway between Dizengoff Circle and Old Jaffa, this 18-storey hotel is across the street from a broad, sandy beach and just three blocks from the chic boutiques and cafes of Neve Tzedek. All trooms have sea views and balconies. Only one from has facilities for wheelchair users. www.danhotels.com

TEL AVIV Sheraton City Tower

11 ﷺ ૪ ≣ ₺ 24 Y

14 Shalom Zissman St. Ramat Gan. 52521 Tel (03) 754 4444 Fax (03) 754 4445 Rooms 166

\$\$\$\$ Man B3

At the gateway to Ramat Gan's skyscraper Diamond Exchange District, this business-oriented hotel, on floors nine to 17 of a 40-storey tower, is across the Ayalon Expressway from the Central Tel Aviv Train Station, linked by rail with Akko, Haifa, Beersheva and Jerusalem. Amenities include an outdoor jacuzzi and a spa. www.sheraton.co.il

TEL AVIV Sheraton Tel Aviv

11 22 Y (\$(\$)\$(\$)\$

115 HaYarkon St. 63573 Tel (03) 521 1111 Fax (03) 523 3322 Rooms 331

Map B3

One of the city's most luxurious hotels, this venerable, high-rise hotel overlooks the beachfront and is just steps from several beachside cafés. The public areas are an excellent example of modern Israeli interior design. All rooms are spacious and stylish, and have balconies with Mediterranean panoramas: www.sheraton-telaviv.co.il

TEL AVIV Tel Aviv Hilton

11 A V = 6 A Y (\$(\$(\$)\$)\$

Independence Park, 63405 Tel (03) 520 2222 Fax (03) 527 2711 Rooms 583

Man B3

The most luxurious and best equipped of the city's hotels, the Hilton sits on a cliff overlooking the Mediterranean. Rooms are spacious and come with marble bathrooms and wonderful sea view. Activity options include sailing, winds underful and cycling. The beach is a two-minute walk down the hill. www.hitcn.com

YEHIAM Teva be-Yehiam

⊯ ■

Kibbutz Yechiam, 25125 Tel (04) 985 6057 or (050) 444 4362 Fax (04) 952 4567 Rooms 60

\$\$\$Map B2

In the Galilee hills 23 km (14 miles) northeast of Akko, this kibbutz hotel is built next to the ruins of a Crusader castle. It is a very quiet spot, with lots of greenery and lawns, but the speciality here is arranging challenging outdoor activities for groups, such as kayaking, speedboating, jeep tours and cliff rapelling, www.rimoney-hagalil.com

DEAD SEA Tsell Harim Hotel

•••••

Ein Bokek, 86930 **Tel** (08) 668 8111 **Fax** (08) 668 8100 **Rooms** 160

THE DEAD SEA AND THE NEGEV DESERT

Map C4

This low-rise, beachfront complex, centred around an outdoor swimming pool, has modest but serviceable rooms. When it is too hot outside you can take refuge in the indoor pool, filled with Dead Sea water. Amenities include a Finnish sauna and a rooftop solarium; black mud baths are free. www.tsell-harim.co.il

DEAD SEA Magic Nirvana Club

£ ₹ E & 24 Y \$\$\$\$

Neve Zohar, 86910 Tel (08) 668 9444 Fax (08) 668 9400 Rooms 388

Map C4

On the shores of the Dead Sea, this 10-storey club hotel has indoor and outdoor pools, palm-dotted lawns, plenty of activities and rooms with views across the water to the Mountains of Edom in Jordan. Prices include meals and activities. www.fattal.co.il

EILAT Eilat Field School

≣હ

Coral Beach, 88000 Tel (08) 637 2021 Fax (08) 637 1771 Rooms 50

Map *B7*

(\$)

About 3 km (2 miles) south of town, this basic hostel offers bed and breakfast in low-rise buildings surrounded by lawns. It is opposite the Coral Reef Nature Reserve, which has the area's best snorkelling. Experienced guides offer hiking tours of nearby mountain areas. The Coral World Underwater Observatory is a short walk away. www.aspni.org

EILAT Eilat Youth Hostel & Guest House

≣હ

\$

7 Arava Road, 88101 **Tel** (08) 637 0088 **Fax** (08) 637 5835 **Rooms** 105

Map *B7*

Just a short walk from Eilat's seafront promenade, this hostel's creative architecture incorporates some cleverly shaded public spaces. Rooms are spartan, but clean and serviceable. The rooftop deck affords great views of the city, the deep blue Red Sea and the mountains of Aqaba. www.iyha.org.il

EILAT Ambassador

11 **益 ∀** ≣ ₺ Y

Coral Beach, 88103 Tel (08) 638 2222 Fax (08) 638 2220 Rooms 251

\$\$\$Map B7

Near a quiet strip of sandy coastline about 3 km (2 miles) south of Eilat, next to the Coral Reef Reserve, this hotel is centred around an expansive swimming pool. You are never far from grass and greenery, and shaded areas for relaxing. The diving club offers a wide range of approved scuba courses. **www.isrotel.co.il**

EILAT Orchid

T & T & Y

\$\$\$ Map *B7*

Southern Beach, 88000 **Tel** (08) 636 0360 **Fax** (08) 637 5323 **Rooms** 180

map by

Overlooking the Coral World Underwater Observatory from a landscaped hillside about 5 km (3 miles) south of town, this Thai-inspired village has wooden buildings, spacious rooms and a tropical feel. Amenities include free bicycles and snorkelling equipment. The beach is close by and free shuttles give lifts to the town centre. www.orchidhotel.co.il

FII AT Reef

HAWBY

SSS

Coral Beach, 88103, Tel (08) 636, 4444, Fax (08) 636, 4488, Rooms, 79

Man R7

Situated on the beach about 3 km (2 miles) south of the city centre, not far from the Coral World Underwater Observatory, this is one of Eilat's smaller, more accessibly-priced hotels. It has an outdoor jacuzzi, balcony-equipped rooms and lots of water sports options, including diving, snorkelling and windsurfing, www.reefhoteleilat.com

FILAT Filat Princess

Taba Beach, 88000 Tel (08) 636 5555 Fax (08) 637 6333 Rooms 420

Man R7

Situated 5 km (3 miles) south of Eilat near the Taba border crossing to Egypt, this opulent hotel affords fine views across the Red Sea to the mountains of Jordan and Saudi Arabia. Amenities include swimming pools, tennis courts. a spa, a heath centre and cuisine from around the world, www.eilatprincess.com

FIN GEDI Fin Gedi Youth Hostel

■長

(8)

Fin Gedi, 86980, Tel (08) 658 4165, Fax (08) 658 4445, Rooms 56

Man C4

Set around a guiet courtyard, the location is ideal for guests who want to combine hiking in the nearby oases with relaxing in the Dead Sea. It is situated next to the Nahal David Nature Reserve and served by Egged buses 486 and 486 from Jerusalem. Some rooms have balconies with sea views. www.ivha.org.il

EIN GEDI Ein Gedi Guesthouse

11 2 E X

(\$)(\$)(\$)

Kibbutz Ein Gedi, 86980 Tel (08) 659 4220 Fax (08) 658 4328 Rooms 150

Man C4

Overlooking the Dead Sea and the lush Ein Gedi oasis, this kibbutz guesthouse has comfortable, cheerful rooms with creative furnishings inspired by the local desert landscape. Superb hiking, a Dead Sea beach and the Ein Gedi Spa are nearby, www.ein-gedi.co.il

JERICHO Jericho Resort Village

T & V E & Y

(8)

Near Hisham Palace Tel (02) 232 1255 Fax (02) 232 2189 Rooms 104

Map C3

Set amid spacious, oasis-like grounds, this modern hotel-resort, on the northern outskirts of town on the road leading up the Jordan Valley, has attractive rooms and bungalows for up to six people. Amenities include swimming pools, restaurants and courts for tennis, basketball and sand volleyball. **www.jerichoresorts.com**

KHAI BAR BIBLICAL WILDLIFE RESERVE Kibbutz Lotan Guesthouse 🛚 🖽 🖹 🛣

Kibbutz Lotan, 88855 Tel (08) 635 6935 Fax (08) 635 6827 Rooms 20

(\$)(\$) **Map** B6

Surrounded by the mountains of the southern Arava Desert, this guesthouse is run by the environmentally conscious Kibbutz Lotan, affiliated with the Reform Jewish Movement, and is part of their Centre for Ecotourism and Birdwatching. It is situated 15 km (9 miles) north of the Khai Bar Nature Reserve and 50 km (31 miles) north of Eilat.

MASSADA Massada Youth Hostel

■ &

99

Massada, 86935 Tel (08) 995 3222 Fax (08) 658 4650 Rooms 88

Man C4

A deluxe option as far as youth hostels go, this appealing place, situated next to the cable car station, has spotless, modern rooms, most with bunk beds, and a lovely swimming pool. The cafeteria offers plentiful, adequate food The hostel is served by Egged buses 444 and 486 from Jerusalem. www.iyha.org.il

MITZPE RAMON Ramon Inn

SSS

1 Ein Akev St, 80600 Tel (08) 658 8822 Fax (08) 658 8151 Rooms 96

A great base for exploring the remote, highland reaches of the southern Negey, including spectacular Makhtesh Ramon, this attractive establishment is architecturally in harmony with the desert. Some apartments have space for up to five people. There is a covered swimming pool and two saunas. www.isrotel.co.il

WESTERN IORDAN

AJLOUN Al-Jabal Hotel

HY

Al Qala' St Tel (02) 642 0202 Fax (06) 463 0414 Rooms 20

Man C3

Set among pine trees on the road up from Ajloun town towards the Crusader-era hilltop castle, this clean, simple hotel offers courteous service, decent rooms (many with superb views) and a sense of isolation. It is quiet out-of-season, but often packed with families in summer so booking is advisable. www.aljabal-hotel.com

AMMAN Shepherd

f1 **■ 24 Y**

Zaid bin al-Harith St, Jabal Amman, 11181 Tel (06) 463 9197 Fax (06) 463 9197 Rooms 48

Map C3

(\$)

This decent lower-priced hotel is situated in a characterful location between the 1st and 2nd circles, within walking distance of the shops and cafés of Rainbow St and the restaurants and craft outlets around 2nd Circle. Rooms are pleasant - ask for one at the back to avoid street noise. Excellent value for money. www.shepherd-hotel.com

AMMAN Hisham

刊級 🗏 24 🝸

(\$)(\$)

Mithgal al-Fayez St, Jabal Amman, 11183 Tel (06) 464 4028/2720 Fax (06) 464 7540 Rooms 22

Map C3

Peaceful and discreet, this modest, family-run hotel is situated between the 3rd and 4th circles, on a leafy corner in the heart of the diplomatic quarter, just behind the French Embassy. It has a long history and a good deal of character. The rooms are comfortable, and service is outstanding: genial, attentive and accommodating.

AMMAN San Rock International

Sa'eed Abu Japer St. Jabal Amman, 11191 Tel (06) 551 3800 Fax (06) 551 3600 Rooms 105

SSS Man C3

Popular with Western tour groups, this is one of Amman's best mid-range hotels. It is situated near 6th Circle. in a part-residential, part-commercial district on the western edge of the city centre, which cuts down driving time to and from the airport. Decor is a little tired, but service is notably good, www.sanrock-hotel.com

AMMAN InterContinental

刊 念 岁 〓 长 24 ▼

SSSS

Between 2nd and 3rd circles, labal Amman, 11180, Tel (06) 464, 1361, Fax (06) 464, 5217, Rooms 475 Man C3

One of Amman's, and Jordan's, longest-established hotels has been entirely renovated to international luxury quality. A premier venue for top-level congresses, and a favoured venue for visiting journalists, it offers large, well-appointed rooms, good sports facilities and outstanding restaurants, www.intercontinental.com

AMMAN Marriott

刊品 甘 三 人 24 Y

SSS

Issam al-Ailouni St. Shmeisani, 11190, Tel. (06), 560, 7607, Fax. (06), 567, 0100, Rooms, 293

Man C3

This top-class chain hotel is regularly voted by journalists and business-people as one of the finest hotels in the Middle East. Located in a smart district, it features every luxury, from first-class restaurants and large, elegantly appointed froms to personal service and a full range of business facilities. www.marriott.com

AOABA Coral Bay

11 2 1 1 6 24 Y

(\$)(\$)(\$)

The Royal Diving Club, South Beach, 77110 Tel (03) 201 7035 Fax (03) 201 7097 Rooms 69

Man R7

A comfortable hotel attached to the Royal Diving Club, located on its own private, west-facing beach about 18 km (11 miles) south of Agaba town centre. Rooms are airy and pleasant, and you get access to pools, a restaurant, a beach bar and, of course, the exquisite coral reefs immediately offshore for snorkelling and diving, www.rdc.io

AQABA InterContinental

11 A V 🗏 & 24 Y

\$(\$)\$(\$)\$

King Hussein St. North Beach, 77110 Tel (03) 209 2222 Fax (03) 209 3318 Rooms 255

Map B7

This brand new first-class resort hotel faces south over Agaba's bay and is within easy walking distance of the town centre. The opulent decor includes acres of marble in the public areas and lavish gardens around the hotel's pools and sandy beaches. Rooms are large and modern, many with balconies. The restaurants are outstanding.

AOABA Mövenpick

11 & V = 6 24 Y King Hussein St, North Beach, 77110 Tel (03) 203 4020 Fax (03) 203 4040 Rooms 235

\$(\$)\$(\$) Man R7

A first-class luxury resort hotel, on a prime plot straddling the beach road alongside the town centre; one of the four swimming pools occupies an overbridge linking the main hotel building with its seafront villas and beaches. The hotel design has Arabic influences, and the dining options are lavish, www.movenpick.com

DANA Dana Guest House

戸

99

Dana Village Tel (03) 227 0497/0498 Fax (03) 227 0498 Rooms 9

Man C5

The Dana Guest House sits in idyllic countryside and is run superbly well by Jordan's Royal Society for the Conservation of Nature (RSCN). It looks out over a pristine, silent landscape of mountains and valleys - heaven for birdwatchers. Most rooms have a balcony and one is ensuite (the rest share bathrooms). Book rooms and meals well ahead.

DEAD SEA Kempinski Ishtar

11 🕾 🗑 🗏 & 24 Y

SSS

Dead Sea Rd, Sweimeh, 11180 Tel (05) 356 8888 Fax (05) 356 8800 Rooms 114

Sweimeh, Dead Sea Rd, 11180 Tel (05) 356 1111 Fax (05) 356 1122 Rooms 340

Map C4

This stylish resort hotel on the Dead Sea has world-class facilities, with chalet-style villa suites dotted around eight pools, including a magical infinity pool, a variety of restaurants, the largest spa in the Middle East and a great beach. Design is cool and contemporary and the service is memorably good. www.kempinski-deadsea.com

DEAD SEA Mövenpick Resort & Spa

11 26 V I 6 24 Y

SSS Map C4

One of Jordan's flagship Dead Sea resort hotels, boasting unusual taste and character. Design plays a central role, from the Damascene-style hard-carved wooden ceiling in the lobby bar, to the spacious guest rooms, which are housed in low-rise, two-storey villas of local stone and stucco. Pools, beach facilities, restaurants and a spa add to the attraction.

PETRA Petra Moon

(\$)

Wadi Musa, 71810 Tel (03) 215 6220 Fax (03) 215 6220 Rooms 17

Man C5

Excellent low-budget hotel located a short walk up the hill behind the Mövenpick Hotel, barely five minutes from the ticket gate into Petra. Rooms are well-kept (all ensuite), and service is pleasant and attentive. There is no air conditioning, but that is rarely an issue outside July and August. www.petramoonhotel.com

PETRA Petra Palace

11 🛠 🗏 24 Y

\$\$\$

Wadi Musa, 71810 Tel (03) 215 6723 Fax (03) 215 6724 Rooms 83

Map C5

This comfortable hotel benefits from a location on the "Tourist Road" strip of shops and restaurants, near the Petra ticket gate and is easy to reach after a hard day of walking. Rooms, which are bright and tidy, are therefore priced slightly high, but the atmosphere is pleasant and there is a good bar too. www.petrapalace.com.jo

PETRA Mövenpick

11 # V = 6 24 Y

SSS Map C5

Wadi Musa, 71810 Tel (03) 215 7111 Fax (03) 215 7112 Rooms 183

This is a spectacularly well-designed and well-appointed five-star hotel. The location is unbeatable, directly at the entrance to Petra, a few metres from the visitor centre and ticket gate. The interior is stunning, featuring intricate Arabesque designs and a soaring atrium. Rooms are very comfortable. www.movenpick.com

Choosing a Hotel in the Red Sea and Sinai

This section lists hotels in the Red Sea and Sinai area. The price ranges are given in Egyptian pounds. For key to symbols and map references, see back endpaper.

PRICE CATEGORIES

Prices categories are per night for two people occupying a standard double room, with tax, breakfast and service included:

(f) Under 150

(£) 150-250 (£) (£) 250-650 (£) (£) (£) (650-1,500

€€€€©€Over 1.500

THE RED SEA AND SINAL

DAHAB Bishbishi Camp

#1 と 24

Mashraba, Dahab Tel (069) 3640 727 Rooms 40

Man F6

The camp is ideal for young travellers keen for the experience of living close to nature rather than having luxurious surroundings and lots of modern conveniences. It comprises a series of beachside bamboo-style huts equipped with the essentials. Some have ceiling fans to help ease the heat of the day.

DAHAR Jasmine Pension

可マ

Mashraba, Dahab Tel (069) 3640 852/ (010) 4498 026 Fax (069) 3640 885 Rooms 17

Map F6

The Jasmine Pension is an attractive, inexpensive alternative to the many camps that can be found in Dahab. The rooms are basic but comfortable, and are equipped with their own bathrooms and fans. The complex's own restaurant may not be luxurious, but it serves good, hearty food. www.jasminepension.com

DAHAB Club Red

Mashraba, Dahab Tel (069) 3640 380 Fax (069) 3640 380 Rooms 134

(£)(£) Map F6

The Club Red is a no-frills hotel that attracts young people, especially divers, because of its close proximity to the sea and good dive facilities. Discounts are offered to divers. Some rooms can be shared to keep costs down, while others come complete with fans and adjoining bathrooms, www.club-red.com

DAHAB Blue Beach club

H AN Y

(£)(£)

Lighthouse, Dahab Tel (069) 3640 411 Fax (069) 3640 413 Rooms 22

Man F6

The attractive rooms that form the Blue Beach Club have great views of the surrounding neighbourhood of Asilah, Dahab, in one direction and the beach in the other. Room facilities include a fan and fridge. This quiet hotel is ideal for couples looking for a relaxing base from which to explore the area. www.bluebeachclub.com

DAHAR Nesima Hotel

11 益 甘 志 24 平

£££

Mashraba Asilah, Dahab Tel (069) 3640 320 Fax (069) 3640 321 Rooms 51

The Nesima Hotel has one of the most popular diving centres in the Asilah area, and is known for its good food served in a traditional-styled restaurant. Its rooms are well-presented, with many featuring domed ceilings and sea views. Its pool overlooks the sea. The hotel welcomes people with disabilities. www.nesima-resort.com

DAHAB Hilton Resort

f1 絵 🗑 🗏 も 24 Y

Dahab Bay, Dahab Tel (069) 3640 310 Fax (069) 3640 424 Rooms 163

(£)(£)(£)

The Hilton Resort is a landmark building in Dahab Bay. It is beautifully presented with lush gardens and whitewashed rooms that surround a lagoon-style swimming pool. It is situated on the beachside and offers some superb leisure amenities, including dive and windsurfing centres. www.hilton.com

NUMFIRA Rasata

₹1 &

(£)

Ras al-Burga, Nuweiba Tel (069) 3500 480/481 Rooms 26

An extremely popular hotel and camp, Basata lies around 23 km (14 miles) north of Nuweiba. Guests live in mud and bamboo huts, a crucial part of the owner's policy on eco-friendliness. Basata has its own kitchen and bakery, and is known for its good snorkelling. Scuba diving, however, is not allowed.

NUWEIBA Habiba Village

11 **≣** & Y

Nuweiba City, South Sinai Tel (069) 3500 770 Rooms 21

Map F5

Situated right on the beachside, this traditionally built hotel village has a beach restaurant to enjoy an evening under the stars, along with its Mataamak eaterie for more formal dining. Rooms are well presented, with most having air conditioning and a private bathroom. Wooden cabins have fans. www.sinai4you.com

NUWEIBA La Sirene

†1 24 Y

(£)(£)

Beach Road, Nuweiba Tel (069) 3500 701 Fax (069) 3500 702 Rooms 45

La Sirene Hotel is the centrepiece of a resort set right on the beach at Nuweiba, between the port and the city. It is a compact hotel that is pleasingly presented and well-located for local amenities. As such, it is extremely popular. The hotel's leisure amenities are few, but do include diving.

NUWFIRA Hilton Nuweiha Coral Resort

TIENTEL 24 Y EEEE

Nuweiha City South Sinai Tel (069) 3520 320 Rooms 200

Man F5

This large resort is located amidst quiet, beachside gardens and is known for its tranquility and beauty. It has lots of amenities, including diving, windsurfing, tennis and squash courts. Other activities, like kayaking, windsurfing, disco dancing and even swimming with dolphins, are all within walking distance, www.hilpn.com

SHARM EL-SHEIKH Shark's Bay UMBI Camp

11

Shark's Bay, Sharm el-Sheikh **Tel** (069) 3600 942 **Fax** (069) 3600 944 **Rooms** 96

€€ Map F7

One of the most frequently revisited camps in Sharm el-Sheikh and popular with local families, Shark's Bay Camp sits right on the beach in an isolated location, and has its own reef and dive centre. Rooms are either chalets with air conditioning, Sharip and player activities available www.sharksbay.net

SHARM EL-SHEIKH Amar Sina

11 念 🗑 🗏 🕹 🔻

ee Ee

Ras Um Sid, Sharm el-Sheikh Tel (069) 3662 222 Fax (069) 3662 233 Rooms 91

Man F7

The Amar Sina is designed and built to resemble a traditional whitewashed Egyptian village, with architectural features such as domes and arches. Facilities include a bar, shops, it sown fitness centre and restaurants radiating from a central square. Rooms are pleasant and air-conditioned.

SHARM EL-SHEIKH Camel Hotel

11 🕸 🗏 & Y

£££

Naama Bay, Sharm el-Sheikh **Tel** (069) 3600 700 **Fax** (069) 3600 601 **Rooms** 38

Map E7

Pretty and compact, the Camel Hotel has gained a reputation for not only providing top-class diving facilities but also offering great cuisine in its award-winning restaurants. The hotel, which is located in Naama Bay and minutes from Sharm el Sheikh, is known for its extensive facilities for disabled quests. www.cameldive.com

SHARM EL-SHEIKH Sanafir Hotel

11 🙈 🗏 Y

£££

Naama Bay, Sharm el-Sheikh **Tel** (069) 3600 197 **Fax** (069) 3600 196 **Rooms** 50

Map E7

The Sanafir Hotel is best known for being the venue for one of Naama Bay's most popular nightclubs – it comes alive after dark and is ideal for travellers looking for nightly entertainment. It has a good choice of bars and restaurants too. The hotel's air-conditioned rooms are well-presented. www.sanafirhotel.com

SHARM EL-SHEIKH Ritz-Carlton Resort

11 **≈ ∀** ≣ & 24 Y

€€€€Map E7

Oozing luxury, this top-class hotel sits in beautifully landscaped gardens where cascading waterfalls combine with subtly lit pools and shrubbery. Its rooms are equally well-presented, while on-site facilities include everything from fine international dining to superb oolf, watersports and family fun. www.ritzcarlton.com

SHARM EL-SHEIKH Sofitel Sharm el-Sheikh

11 🕸 🗑 🗏 & 24

£££

Naama Bay, Sharm el-Sheikh **Tel** (069) 3600 081 **Fax** (069) 3600 085 **Rooms** 298

Map E7

Perched high on the coastline next to the beach, this hotel offers a wonderful panoramic view of Naama Bay. Amenities are in abundance and include a Turkish bath complex, archery, ice cream parlour and numerous restaurants, while rooms are attractive and most have sea views. www.softel.com

ST CATHERINE St Catherine Guest House

£££

St Catherine's Monastery, St Catherine Tel (069) 3470 353 Fax (069) 3470 353 Rooms 40

Om El Seed Peninsula, Sharm el-Sheikh Tel (069) 3661 919 Fax (069) 3661 920 Rooms 321

Map F6

Although a little lacking in luxuries, the auberge at St Catherine more than makes up for it in atmosphere. Set against a backfrop of countryside at the foot of Mount Sinai and right next to St Catherine's Monastery, it remains a firm favourite with travellers looking for a relaxing, "away from it all" location.

ST CATHERINE Morgenland Village

11 & 24 Y

St Catherine City **Tel** (02) 7956 856/ (069) 3470 331 **Fax** (069) 3470 331 **Rooms** 200

££££ **Map** F6

Newly refurbished and upgraded, the Morgenland Village offers attractive rooms in the main building and a series of chalets in the grounds. Facilities include restaurants and a pool, plus a traditional-style shopping centre where one of the shops sells a selection of medicinal herbs from Sinai.

TABA Three Corners El Wekala Golf Resort

11 & **E** & Y

(£)(£)

Taba Heights, Taba **Tel** (069) 3580 150 **Fax** (069) 3580 156 **Rooms** 215

Map F5

This luxury resort hotel occupies a prime location in the Taba Heights Resort, offering excellent facilities in a beautiful setting. The complex includes restaurants, bars and pools, and there's a daily programme of organized activities, such as exercise classes, water games and dancing. A shuttle bus takes guests to a private beach. www.threecorners.com

TABA Tobya Boutique Hotel

11 🕸 🗏 24 Y

£££

Taba International Road, Taba Tel (069) 3530 274 Fax (069) 3530 269 Rooms 100

Map F5

Outstanding architecture, lush greenery and distinctive decor using stone, wood and handwoven rugs, combined with excellent service make the Tobya a relaxing, luxurious retreat. Most rooms have a terrace and many have a view of the Red Sea. www.tobyaboutiquehotel.com

TABA Marriott Taba Heights Beach Resort

11 **% ∀ ≣** & 24 Y

€€€€

Taba and Nuweiba Highway, Taba **Tel** (069) 3580 100 **Fax** (069) 3580 109 **Rooms** 394

map 15

This is one of many hotels on the extensive Taba Heights development. The luxury hotel's amenities are complemented by the resort's marina, 18-hole golf course, a casino, safari programme and top-class spas, while restaurants offer everything from Japanese sushi and Indian dishes to European meals. www.marriott.com

RESTAURANTS, CAFES AND BARS

Vendor selling

the iced drink

tamahindi

iddle Eastern food is often overshadowed by other more glamorous world cuisine, and as such, the Holy Land has been seen by many as a gastronomic desert. Often simple and unpretentious, the food is, however, usually tasty and substantial (see pp268–9). A constantly changing restaurant

culture reflects the huge interest in food in the Holy Land, and many restaurants are of a very high standard, offering a wide range of Middle Eastern food sure to excite even the most sceptical palate. Aside from the native cuisine, there are many other restaurants offering more international food, reflecting the broad ethnic mix of the Holy Land. You can find South American, Chinese, Indonesian, Italian and French food, along with the ever popular American fast food. There are also many busy and

informal cafés, which offer a cheaper, more limited menu. For a quick snack, street food revolves around the *shawarma* and *falafel* stalls, which can be found almost everywhere.



The restaurant in the Arabesque American Colony Hotel (see p273)

PRACTICALITIES

In most Israeli cities. especially Tel Aviv and in Ierusalem's Nakhalat Shiva neighbourhood, you will see people eating at all hours of the day, seated outside at cafés and restaurants or walking along the street with a pitta or boureka. In the evening, people tend to eat late, and spend a long time over their meals. Eating is a big social and family event, with children accepted in many restaurants. Dining, when possible, is alfresco. and restaurants often stay open until after midnight, especially during the summer. However, restaurants are not always open all week, especially the Jewish ones. These always close for Shabbat (sundown on Friday until after sundown on Saturday), as well as for Yom Kippur, Shavuot, and the first

and last day of Sukkoth and Passover. In addition, throughout Israel, all Jewishowned restaurants, whether kosher or not, are closed on Holocaust Day and Remembrance Day (see p36).

Service is not generally included on the bill, a fact often well highlighted, and you should expect to tip around 10–15 %, depending on the type of establishment. Throughout Israel credit cards are widely accepted, and most of the restaurants listed in this guide accept all the major types.

TYPES OF RESTAURANT

Food is a major part of Middle Eastern life, and there is a huge range of places to eat, from the trendy and expensive city restaurants of Jerusalem and Tel Aviv to the countless cheaper cafés and take-aways. With no fixed

cuisine of its own, Israeli food is a melting pot of flavours, reflecting the cultural mix of the nation and adopting influences from the Middle East the Mediterranean and Eastern Europe. The main Israeli food is that of the Iews. largely the Oriental (Middle Eastern) and Ashkenazi (eastern European) communities. Their food is as distinctly different as their origins. Oriental dishes revolve mainly around grilled meats and fish. stuffed vegetables, and a range of meze. The Ashkenazi specialities are spicy stews. such as goulash, fish balls and large, stuffed pancakes, known as blintzes.

Other major ethnic groups have also brought their own unique and unusual dishes. Armenian favourites include spicy meat stews and sausages, while the Yemenites are famous for their malawach –



Dining outside in the spectacular setting of Petra (see pp220–31)

large, flaky-pastry pancakes, stuffed with a variety of fillings.

Aside from Israeli fare you can also find restaurants serving more international food, including French and Italian (which tend to be very expensive) and Chinese Thai and Korean. There are also the usual fast-food chains. Such a selection of restaurants is far more limited if travelling in Iordan or Sinai, however, as most are found in the hotels Café culture in Israel is huge. and if you are after something cheaper and less substantial. then cafés offer salads, pizzas, club sandwiches and simple pasta dishes that will provide a tasty light meal. Cafés are also great places to sit and soak up the local atmosphere. and join in with Israeli life.



Bourj al-Haman Intercontinental restaurant, Jordan (see p280)

KOSHER RESTAURANTS

The Iewish dietary laws of Kashrut (literally, fitness), determine many of the eating habits in the Holy Land. To the outsider these can prove very confusing, especially as you will find that all types of restaurant can be kosher, not just the Jewish ones. This is especially true in Jerusalem, and the more Orthodox parts of the country. In the rest of Israel, however, more secular Iews do not always adhere to dietary laws, and it poses less of a problem to the visitor.

What these laws mean in practice is that meat considered impure (such as pork, rabbit and horse meat), as well as certain types of seafood (anything without scales and fins), cannot be eaten at all. Animals that are permitted for consumption have to be slaughtered according to Jewish religious practice and

cleansed of all traces of blood before cooking. Furthermore, during Passover a kosher restaurant cannot even serve any leavened food, such as bread or pastries.

The major complications of these laws revolve around the fact that meat and dairy produce can never be eaten together in the same meal. Dishes are consequently based on either one or the other, with many of the resulting problems deftly overcome through the use of a range of dairy substitutes.

VEGETARIAN FOOD

As a vegetarian visiting the Holy Land, your dining options are surprisingly varied. Kosher restaurants serve all types of dairy-only food, such as creamy pasta and yogurt-based dishes, as well as many potato dishes and salads.

Secular restaurants also have a large number of vegetarian options. Much of the cuisine is based around pulses, which are found in anything from houmous to hearty bean stews. Roasted and stuffed vegetables also feature widely, along with a variety of savoury pastries. For a quick vegetarian snack, the *falafel* is hard to beat.

JORDAN AND SINAI

Jordanian food is a mix of the Lebanese-Syrian-Egyptian fare common throughout the Middle East, mixed in with local Bedouin cuisine. Expect lots of good, fresh *meze*,



Sidewalk restaurants in Nachlat Shiva,

salads and grilled meats, plus traditional specialties such as *mansaf*: lamb on a bed of rice sprinkled with pine nuts. You may also be offered *maqlubbeh*, which is steamed rice pressed into a small bowl then turned out and topped with slices of grilled eggplant. Otherwise, places like Amman have plenty of international restaurants, cafés and takeaways.

Food in the Sinai resorts tends to cater to the tastes of package holidaymakers. Most restaurants are attached to hotels and favour Italian and other safe international cuisines. Genuine Egyptian cuisine is rare, although the fish and seafood can be excellent.



Elvis American Diner (see p274)

The Flavours of Jerusalem and the Holy Land

The cuisines of the Holy Land are as varied as its people. Over the centuries, the region has embraced rich culinary traditions from around the Mediterranean, Central and Eastern Europe, the Middle East, North Africa and South Asia. More recently, dishes brought by Jewish immigrants from Ethiopia have appeared, and a growth in travel to East Asia has resulted in the food from this region becoming hugely popular. The local dining scene has come a long way since the spartan communal dining halls of the early kibbutzim, and recently an increasingly sophisticated gastronomic culture has transformed the restaurant scene.





Fish seller's stall at Jerusalem's Mahane Vehuda market

STREET FOOD

Stalls and storefront eateries offer a varied array of cheap. nutritious and relatively healthy "fast food". Falafel is an excellent option for vegetarians, as are houmous and bourekas, a filo pastry from the Balkans filled with salty kashkaval cheese, potatoes, spinach or mushrooms. Somewhat less well known

is sabib, an Iraqi speciality that consists of potato chunks. fried aubergine (eggplant), a hard-boiled egg, salad, tahina (sesame paste), hot sauce and chopped parsley, served in a pitta. A carnivore favourite is shwarma, the local, often turkey-based. version of gyros or doner kebab. Griddled meats such as me'urav verushalmi (a mixed grill of chicken livers. hearts and other offal) are served in, or with, a pitta.

MEZE OR SALATIM

A meal typically begins with a large selection of starters (meze in Arabic, salatim in Hebrew) Middle Eastern restaurants serve meze either as a starter or as a full meal Dishes you are likely to encounter include houmous (chickpea/garbanzo paste with olive oil lemon and garlic), tabouleh (cracked wheat with masses of chopped mint and parsley.



Some of the small dishes that make up a meze or salatim

DISHES AND SPECIALITIES OF THE HOLY LAND

The edibles you'll run across in the Holy Land range from stuffed grape leaves and mansaf (rice and lamb with a sour yoghurt sauce), sometimes called the national dish of Jordan, to gefilte fish and chicken soup with matzo balls, favoured by Jews with roots in Eastern Europe, Popular Palestinian Arab specialities include meze salads and sumac-flavoured meat dishes such as mussakhan. About half of Israeli Jews

Selection of sweets

have family roots in Asia and Africa, which is why the menus of ethnic restaurants often feature Moroccan couscous, fiery fish dishes from Libya, doughy malawah (pan-fried bread) and jabnoun (a heavy, slow-baked bread roll) from Yemen, and kubbe (or kibbe) from Iraq also a Palestinian speciality.



Shashlik and kebab are, respectively, pieces of meat and spiced ground meat grilled on a skewer.



Market trader offers the superb fresh produce of the Holy Land

tomato, cucumber oil and lemon), babagbanoush (aubergine baked for a smoky flavour and then puréed), along with pickled vegetables and olives. Kibbe (cracked wheat and minced meat croquettes with onions and pine nuts) are among the few non-vegetarian dishes.

FRESH FRUIT

The Bible is filled with references to the produce of the land, and today the Holy Land grows not only ancient favourites such as grapes, pomegranates, figs and dates, but also citrus fruits, which have been exported to Europe under the Jaffa labels, since the 19th century. The largest type of citrus is the pomelo, a thick-skinned fruit that can grow to the size of a volley-ball and is a speciality of the

Jericho area. The fragrant Galia melon was developed in Israel. Watermelon is often eaten with chunks of salty Bulgarian cheese, similar to féta. Widely available exotic fruits include persimmon, kiwi and passionfruit.



Dried red peppers in the market at Shuk Levinsky, Tel Aviv

LOCAL PRODUCE

Israel has long been known for its excellent selection of cheeses but in recent years a growing number of socalled "boutique" dairies has been setting ever-higher standards with their goats' and sheep's milk products. These go extremely well with classic Mediterranean specialities such as olives and extra virgin olive oil. produced with great pride by both Iews and Arabs. In both the Galilee and the Negev. travellers will often come across family-run roadside eateries where local farmers sell their own produce, such as delicious honey.

ON THE MENU

Baklava Honey-soaked chopped nut and filo pastries.

Cholent Sabbath lunch stew of beef, potatoes, carrots, barley, onions and beans

Knafeh Palestinian pastry of cheese, crunchy wheat threads and very sweet syrup.

Kugel Egg noodle casserole, either sweet or savoury.

Labane Sharp, spreadable white "yoghurt" cheese, often preserved in olive oil

Za'atar Seasoning mix of hyssop, sesame seeds and salt.

Zchug fiery red or green Yemenite condiment.



Falafel are deep-fried balls of mashed chickpeas (garbanzos) served stuffed into a pitta bread with salad.



Tilapia, or St Peter's Fish, is popular around the Sea of Galilee, simply grilled and served with lemon slices.



Jerusalem salad is a meal in itself with olives, féta, and sometimes pomegranate and za'atar sprinkled over.

What to Drink in Jerusalem and the Holy Land



Tea with fresh mint leaves

Jews and Arabs alike adore coffee but have different ways of making it. It will be offered to you at any hour of the day or night. Teas of many kinds and herbal infusions are also popular. However, the hot, very dry climate makes water of the utmost importance. It is advisable to carry a bottle of it with you at all times and

drink some before you feel thirsty to avoid dehydration. Israel now produces a lot of wine of medium to high quality, but it tends to be expensive. Beer is available in all the areas covered in this guide, but neither the Israelis nor the Arabs consume large quantities, preferring to go to cafés or coffeeshops for socializing.



Enjoying outdoor café life on traffic-free Lunz Street in Jerusalem

WATER AND SOFT DRINKS

In gu

Bottled water

In the entire area described in this guide, bottled mineral water is readily available everywhere. Although tap water throughout Israel is safe to drink, it is more advisable to drink bottled water because it tastes better, especially in the Red Sea area, where tap water is so heavily chlorinated that it is unpalatable. Always make sure that the bottle is sealed when you buy water.

Bottled fruit juice is also popular, but remember that even juices that are sold as "natural" are really longlife juices produced on an industrial scale. Fruit juices freshly squeezed in

front of you, especially citrus and pomegranate, are very good. All non-alcoholic beverages except for freshly-squeezed juice are almost always served very cold and with a lot of ice (which may be made of heavily chlorinated water), so if you don't want your drinks this way, remember to say so when ordering.

BEERS AND SPIRITS

Many restaurants and cafés have draught beer, most of which is locally produced. The main Israeli beers are Maccabee, a slightly bitter, light lager, and Goldstar, which is reminiscent of British ale with a dash of malt. Taybeeh, similar to light, south German beer, is found in the Palestinian regions, East Jerusalem and some

Israeli bars. Carlsberg is produced in Israel and Heineken in Jordan, both under licence, while most other major European brands are imported, especially into Israel.

Spirits are less widely available, but are always sold in hotel bars throughout the region. The commonest is arak, the typical Mediterranean distillate of anise.



Arak

Goldstar beer

COFFEE AND TEA

In Jewish areas, coffee and tea are drunk in European- or American-style cafés. The most widely available type of coffee is filter coffee, which is always served for breakfast in hotels. Many places also offer espresso coffee, but it is almost always rather weak. For a real espresso, you must ask for a *katzar* (strong coffee). What is called cappuccino almost always has a huge amount of whipped cream added to it. Tea is almost invariably served in tea-bag form, and caffeine-free herbal tea (*zmachim*) is becoming increasingly popular.

Tea and coffee in Arab areas are drunk in coffee-houses (*qabwa*), which serve nothing else – except sometimes traditional water pipes (*nargileh*) to accompany the drink. Arabic coffee (also called *qabwa*) is

strong and aromatic because of the spices, in particular the cardamom, added to it. It is served in tiny cups holding only a few sips. If you do not specify little or no sugar, it always arrives heavily sweetened. To avoid a gritty texture,

avily sweetened. To avoid a gritty texture, allow the sediment to settle in the cup first.

Arabic tea (sbai) is more aromatic and stronger than Western-style tea and is also drunk without milk and with a lot of sugar. In restaurants it is often served

rants it is often served after a meal with fresh mint leaves (naana). In Arab coffeehouses,

In Arab coffeehouses, if you want Western-style tea, ask for *sbai-Libton*; in Arab or Jewish establishments, for Western-style coffee ask for *nes* (short for Nescafé).

Elaborate Arabic coffee set

WINE

Although the middle east was the home of grape cultivation and wine-making, the first two modern wineries in the Holy Land were founded in the mid-19th century. They belonged to Baron Rothschild (at Zikhron Yaakov, not far from Caesarea) and the Salesian fathers (at Cremisan, near Bethlehem). The Salesian estate is still operating. For years it was the only producer of good, dry white wine, but its standards were

later matched by the Latrun Trappist monks' winery, which has French vines and uses French wine-making techniques.

The number of vineyards then increased steadily and wine quality has improved dramatically since the early 1980s. The main wine areas are now: Golan and Upper Galilee at around 500 m (1,640 ft) above sea level, with ideal volcanic soil; Lower Galilee, the Jezreel Valley, the Mount Carmel region and Sharon, which are lower and more humid; Samson, the coastal plain south of Tel Aviv; and the hills of Judaea, which have poorer terrain and are very dry. A number of experimental vineyards in the Negev Desert are now in production.

The largest producers are the Carmel Winery, based in Zikhron Yaakov, whose Mizrachi "Private" series is especially good, and the Golan Heights Winery, based in Katsrin, whose main labels are Golan, Yarden, Gamla and Tishbi. Wines from small producers such as Kibbutz Tsora can be excellent.

Jordanian and Egyptian wines are very poor value for their price and, in both countries, imported wine is prohibitively expensive.

Israeli white wines, especially the Chardonnays and Sauvignon Blancs, are generally very enjoyableoften aromatic, sometimes fruity, smooth and fullbodied. Many of the reasonably-priced whites are produced by the Golan Heights Winery.



Israeli red wines are also good, but, with some notable exceptions, tend either to lack body or to be slightly heavy. The grapes most commonly used are Carignan, Cabernet Sauvignon and Merlot, with many wines being a blend of the last two. Among the wines now produced by a growing number of small-scale, specialist wine makers are the fine Cabernets produced by Castel, and the Margalit reds.





Choosing a Restaurant

The restaurants listed here have been selected for their good food, atmosphere and location within the Jerusalem area. The symbols cover some of the factors which may influence your choice (see back cover flap for key). For Jerusalem man references, see the Street Finder on pages 156–9: for restaurants further afield see back endpaper.

DDICE CATEGODIES

Prices are based on a three-course meal for one including coffee, tax and service

C Under \$15

\$\\$\\$15-\\$30 \$\\$\\$\\$30-\\$60 (\$\hat{S}(\hat{S}) (\hat{S}) (\hat{S}) (\hat{O}) (\hat{Ver \$60})

THE MUSLIM OUARTER

Abu Shukri

対しま デV

63 El-Wad St. cnr Via Dolorosa, 97500 Tel (02) 627 1538

Map 4 D2

This small, simple restaurant, on the main street leading from Damascus Gate into the Muslim Quarter, is renowned for its plates of houmous, topped with whole chickpeas and freshly chopped parsley. It also serves up tahini, freshly baked bread and lots of other dishes. Excellent quality and very reasonable prices.

Quarter Café

☆& 新 ≠ V T

(8) Map 4 D4

Known more for its view of the Temple Mount and the Mount of Olives than for its cuisine, this dairy place serves café fare and light snacks. The food is not particularly exciting, but this café is a good stopping-off point in the Jewish Quarter as it is situated just up the hill from the Western Wall.

MODERN IERUSALEM

Tiferet Yisrael St. 97500 Tel (02) 628 7770

Big Apple

A L A FIVY

13 Dorot Rishonim St. 94625 Tel (02) 625 6252

Man 1 A3

In the pedestrian zone just off Ben Yehuda St, this pizzeria serves New York-style thin-crust pizzas and is especially popular with Orthodox Jewish teenagers from New York who are in Jerusalem to take intensive religious studies courses. The restaurant is open until late and also offers a takeaway service.

Burgers Bar

☆& # # 7

(\$)

20 Emeg Refaim St, German Colony, 93105 Tel (02) 561 2333

Acclaimed by many Jerusalem old-timers as having the city's best hamburgers, this popular place also serves up other types of reasonably priced meat dishes. It is situated about 1 km (half a mile) south of the King David Hotel in the atmospheric German Colony, in the heart of a strip of popular cafés and restaurants.

Pinati

BALBFV!

(8)

13 King George St, 94229 Tel (02) 625 4540

Situated at the spot where Ben Hillel St meets King George St at an oblique angle (hence the name, which means "on the corner"), this popular eatery has long been regarded by many local connoisseurs as the source of the city's

Rahmo

most delicious houmous - creamy, delicately seasoned, never too heavy.

(\$)

5 Eshkol St, Mahane Yehuda, 94322 Tel (02) 623 4595

A Jerusalem institution, Rahmo serves Israeli and Aleppo-style cuisine as well as authentic Jerusalem houmous prepared according to a secret recipe from the owner's mother. Situated on one of the tiny pedestrianized alleyways in the colourful Mahane Yehuda market, which is a feast for the eyes as well as the stomach.

Agas ve-Tapuach ba-Kikar

\$ & £ ∰ ≠ V Ţ

(S)(S)

6 Safra Square, 94141 Tel (02) 623 0280

Map 1 B3

Known in Italian as Pera e Mela in Piazza (The Pear and the Apple on the Square), this venerable Italian restaurant has been serving home-style Italian cuisine, made with recipes from the owner's grandparents, since 1978. Dishes come from both northern and southern Italy and include antipasti, foccacia, bruschetta and, of course, pasta.

Barood

長月爾笋VⅠ

31 Jaffa St, 94221 Tel (02) 625 9081

Just off Jaffa St on Feingold Courtyard, this laid-back, stone-built place is known for its Spanioli (Sepharadi) cuisine. as well as its juicy steaks and heavenly chocolate soufflé. The bar is decorated with a surprising collection of bottle openers and offers a wide selection of alcoholic beverages. Hosts art exhibits and live concerts of mellow music.

K # FIV T Focaccia Bar **SS**

4 Rahi Akiya St. 94582 Tel (02) 624 2273

Man 1 A3

Situated on a quaint courtvard, this romantic place, built entirely of stone, is evocative of the early 1900s. Specialities include meat dishes, pasta, seafood, salads and, naturally, focaccia. Situated in the heart of West Jerusalem, two blocks south of Ben Yehuda St and just off Hillel St.

X E F V T HaShipudia 00

5 HaArmonim St, Mahane Yehuda, 94322 Tel (02) 625 4036

In the heart of the Mahane Yehuda market, this good-value eatery serves a range of excellent local dishes, including soups, stuffed vegetables, houmous and grilled meats. Situated just one block west of the main street of Jerusalem's largest fruit and vegetable market. For dessert, try one of the nearby pastry shops.

Kan 7aman ⊕ V T **SS** Nahlus Rd 97200 Tel (02) 628 3282 Man 1 C2

Situated in a 19th-century house just north of Damascus Gate, this is the restaurant of the Jerusalem Hotel, The vaulted ceilings, shaded terrace and Oriental decor create a typically Arab atmosphere. The Palestinian cuisine is carefully prepared. There are often live concerts of Arab music on Friday from 8pm.

FV T 99

3 HaMaalot St. 94263 Tel (02) 625 3446

Housed in a century-old Jerusalem-style building, this café-bistro is known for its superb spicy chicken wings, made with soy sauce and honey, its juicy steaks and, for vegetarians, the soy-and-honey tofu salad. Link has a generously shaded terrace and a congenial atmosphere. It is situated just off King George St. across from Independence Park.

と月銀戸V P Mona

12 Shmuel HaNagid St. 94592 Tel (02) 622 2283

Housed in the historic, stone-built home of the century-old Bezalel Art School, with its high ceilings and fanciful crenellations, this café-restaurant combines great food with a magical, arty Jerusalem atmosphere and exhibits of contemporary and historic Israeli art. The cuisine is international and includes salads, soups, antipasti and meat dishes.

& ∰ ⊬ V T (\$)(\$) Shanti 4 Nahalat Shiva St, 94240 Tel (02) 624 3434

Map 1 A3

On a tiny alleyway in the 19th-century Nahalat Yitzhak guarter, this pub-restaurant is popular with young and old alike. Served in a warm and authentic Jerusalem atmosphere, the salads are huge, as are the steaks. The chicken wings prepared with soy sauce, honey and ginger are delicious. Open only in the evening, from 7pm to 3am

(\$(\$) Shonka ≠V T

1 HaSorea St. 94145 Tel (02) 625 7033

Man 1 A3

Highlights at this elegant, Italian bar-restaurant include fish, hamburgers and various Mediterranean-style dishes. The lunch specials are particularly good value. The venue becomes a dance bar on weekends. Situated around the corner from where Shlomtzion Hamalka St joins Jaffa Road, just south of the Russian Compound.

Te'enim (\$)(\$)

12 Emile Botta St, 94109 Tel (02) 625 1967

Map 1 B4

Beautifully situated at the northern edge of Yemin Moshe, in an old stone building known as Beit HaKonfederatzia. this small place is one of Jerusalem's oldest, and best, vegetarian restaurants. The decor is modern, with Armenian ceramic highlights. Diners enjoy a superb panorama of the walls of the Old City and Mount Zion.

A L A F V Y **(\$)(\$)** Village Green

33 Jaffa St, 94221 Tel (02) 625 3065 Map 1 A3

In the low-rise, 19th-century Nahalat Shiva quarter, this veteran vegetarian restaurant serves up everything from miso soup and Greek salad to quiches, ratatouille, lasagna and tofu dishes. Culinary inspiration comes from Europe, Africa, the Middle East and the Mediterranean Basin. Dessert options include fresh, healthy, home-made cakes.

Adom # FV T **\$**(\$)(\$)

31 Jaffa St, 94221 Tel (02) 624 6242

Map 1 A3

On the 19th-century Feingold Courtyard, this restaurant and wine bar serves meat, fish, seafood and vegetable dishes in the traditions of France and Belgium, with light Israeli touches. The daily specials are based on seasonal products fresh from the market. Great selection of wines and beers. Good value business lunch specials.

& ∰ ≠ V Ţ **(S)(S)(S)**

73 Ein Karem St, Ein Karem, 95744 Tel (02) 641 7430

In the pastoral neighbourhood of Ein Karem, on the far western edge of Jerusalem, this rustic, informal restaurant has a great atmosphere and tasty international cuisine, including focaccia baked in a traditional oven. Specialities include shrimps in a butter, wine and lemon sauce and chicken breast stuffed with goat's cheese.

(\$)(\$)(\$) Arabesque & ⊞ ≠ V Ţ

23 Nablus Rd, 97200 Tel (02) 627 9777

Map 1 C1

The elegant house restaurant of the legendary American Colony Hotel serves a fine selection of hearty, traditional Arab dishes, some based on lamb, as well as European cuisine and, often, a few off-beat surprises. The wine cellar is excellent and the Saturday lunch buffet is legendary. Turkish-style courtyard and lovely gardens.

Darna

ARSFVT

3 Horkanos St. 94235 Tel (02) 624 5406

SSS Map 1 A3

Moorish-inspired decor. Moroccan ceramics and lots of cushions adorn this gourmet Moroccan restaurant, whose name means "our home" in Arabic. Specialities include meze, harira marrakshia (yeal and lentil soup made with fresh coriander) and *mechoui* (roast lamb with almonds). Situated two blocks north of Jaffa St.

Dolphin Yam

Ł F V T

999

9 Shimon Ben Shetah St. 94147 Tel (02) 623 2272

Man 1 Δ3

For some four decades a Jerusalem favourite for fresh fish and seafood, this place, on the edge of Nahalat Shiya, also serves meat dishes and pasta. The decor is understated and informal. Recommended dishes include shrimp in cream sauce and grilled whole calamari. Has a wide selection of fried or grilled fish.

Jacksi

ZVI

1 Shlomtzion HaMalka St. 94146 Tel (02) 622 2527

SSSMap 1 A3

This elegant French restaurant, with a French-trained chef and an extensive international wine list, serves creative, artfully presented dishes in a sleek, modern dining room. Favourites include shrimp sautéed with hot chillis and cream and lamb in peoper sauce. The fixed price menus offer great value. The soundtrack is classic lazz

Philadelphia

國月電学VT

SSS

9 Fl-Zahra St. 97200 Tel (02) 628 9770

Map 2 D2

One of East Jerusalem's best-known Arab restaurants, Philadelphia is much appreciated for its Palestinian-style stuffed vegetables, spit-roasted meats, fish (including St Peter's fish) and seafood. The ambience is welcoming, if a little formal, Live music on Friday from 9pm. Three blocks north of the Old City's Herod's Gate, which leads to the Muslim Quarter.

Sakura

& æ ⊬V T

(S)(S)(S)

31 Jaffa St. 94221 Tel (02) 623 5464

Map 1 A3

Acclaimed as the city's best sushi bar and Japanese restaurant, this place has authentic Japanese furnishings. Sushi and sashimi, served on little wooden platters, are classic mainstays but you can also order dishes such as tempura with almonds and chicken yakitori. Drinks include sake and Japanese beers. Situated on the edge of Nahalat Shiva.

Taverna

☆も月銀戸VT

2 Naomi St, Abu Tor, 93552 Tel (02) 671 9796

A classy, contemporary restaurant that has rave reviews, Taverna is situated in elegant stone pavilion on the Sherover Promenade. It offers a superb panorama over southeast Jerusalem, towards the Dead Sea and the mountains of Jordan, Food is non-meat and Mediterranean in style; desserts are particularly good. Situated off Hebron Road.

Tmol Shilshom

SSS

5 Yoel Moshe Salomon St. 91316. Tel (02) 623 2758.

Map 1 A3

Hidden at the end of a Nahalat Shiva courtyard in a private house built in the 1870s is this mellow café-restaurantbookshop. Dining options include superb whole trout, soups, quiches, creative salads, pasta and stuffed mushrooms. Great for a quiet conversation. Has a superb Friday morning buffet (9am to 1pm). Reservations are recommended.

Arcadia

& A F V T

SSS

10 Agripas St, 94301 Tel (02) 624 9138

One of Israel's most talked-about restaurants, Arcadia is next to Mahane Yehuda market and its super-fresh ingredients. French and Mediterranean traditions are skillfully brought together with dishes from the Jerusalem Sepharadi tradition and the chef's family's native Irag to produce cuisine that is uniquely Israeli. Reservations advisable.

Cavalier

尹!

(S)(S)(S)(S)

1 Ben Sira St. 94181 Tel (02) 624 2945

Map 1 A3

This up-market French bistro and bar, in Nahalat Shiva, offers classic French cuisine as well as Mediterraneaninfluenced dishes, all made with only the freshest ingredients and presented with supreme elegance. Dishes include entrecote in pepper and cream sauce and chocolate volcano dessert. Good deals between noon and 3:30pm.

FURTHER AFIFI D

Abu Shukri

k m ≠ V

(\$)

4 Mahmoud Rashid St, Abu Ghosh, 90845 Tel (02) 533 4963

About 10 km (6 miles) west of Jerusalem (along the highway to Tel Aviv) in Abu Ghosh, near the top of the hill, this lively, informal restaurant is renowned for its houmous. Has splendid views over the valley below and of its great rival, another houmous eatery run by a cousin, and also called Abu Shukri. A second branch is being opened on HaShalom St.

Elvis American Diner

L # FV T

Neve Ilan, 90850 Tel (02) 534 1275

A 1950s-style American diner dedicated to worship of the King of Rock 'n Roll is not what you would expect to find in the Judean Hills, 12 km (7 miles) west of Jerusalem. This proudly kitsch place was founded in the 1970s by a dedicated local Elvis fan and serves both American and Middle Eastern food. The sound track, though, is pure Elvis.

THE COAST AND GALLIEF

AKKO Humous Sa'eid

SE FV

Market Old City Tel (04) 991 3945

Man R2

A perennial contender for the title of "Israel's best houmous restaurant", this small, unpretentious place has fast. efficient service, incredibly reasonable prices and houmous that melts in your mouth. Situated in the heart of the Old City market – just ask anyone for directions. Open only for breakfast and lunch, from 6am to 2:30pm.

AKKO Hri Buri

Ł F V T

SSS

Lighthouse Square, Old City, 24713 Tel (04) 955 2212

Man B2

Considered to be one of the best places in Israel for fish and seafood, this restaurant has attentive, personal service and some unconventional menu items. The chef loves to serve meals based on lots of different dishes, with everyone at the table sharing them. Regulars say the daily special whatever it is, is almost always a good bet

BETH SHE'AN Herb Farm on Mount Gilboa

L # F V T

99

Hwv 667, Mount Gilboa, 19122 Tel (04) 653 1093

Man C2

The Mediterranean and Israeli dishes at this country-style restaurant receive consistently excellent reviews, as do the fresh mountain air and the panoramic views of Mount Gilboa. Specialities include salads, home-made bread and pumpkin soup with apples and sour cream. Situated 10 km (6 miles) southeast of Afula on Hwy 667.

CAESAREA Pundak HaTzalbanim

& ∰ ⊬ V T

(S)(S)(S)

Old City, 30889 Tel (04) 636 1679

Map B2

Overlooking the Mediterranean and Caesarea's ancient port, this classy place serves Mediterranean-style fish and seafood, such as crab in white wine and garlic sauce. Also has chicken and meat dishes, and for dessert, crème brulée. The service is attentive, the views breathtaking and the seaside atmosphere perfect for a romantic meal.

GOLAN HEIGHTS Mis'edet HaShalom

& # ≠ V

(\$)

Southern entrance to Mas'adeh, 12435 Tel (04) 687 0359

Map C1

In one of the four Druze villages on the Golan Heights, this restaurant serves excellent Druze cooking. Options include salads (such as cabbage seasoned with the spice sumac), sour labaneh cheese, houmous, sesame-coated falafel, soups, grilled meats and fish. Traditional desserts are available here or at the nearby Abu Zayd sweet shop.

HAIFA Falafel Ha7ekenim

国とデレー

(\$)

18 HaWadi St. Wadi Nisnas 33044 Tel (04) 851 4959

Man B2

This veteran establishment, on a lively street in the mainly Arab Wadi Nisnas neighbourhood (four blocks southeast of the German Colony), serves what some say is the best falafel in the country. Made according to a secret recipe, the fried green chickpea balls are crispy and always fresh. Guests are greeted with a falafel ball dipped in tahina.

HAIFA Shwarma Hazan

(\$)

140 Jaffa Rd, 35252 Tel (04) 855 8075

Confirming Haifa's position as a quality leader in the Israeli street food scene, this place is acclaimed by many as serving nothing less than the best shwarma in Israel. Situated on the main thoroughfare of the flat, sea-level part of the city, a few blocks south of Rambam Hospital and just a block from the Commonwealth Military Cemetery.

HAIFA Duzan

& a ≠ V T

35 Ben Gurion Ave, German Colony, 35021 Tel (04) 852 5444

(\$)(\$) Map B2

East meets West in the form of delicious cuisine at this attractive restaurant and bar, ensconced in a German Templar house built in 1870. Menu items come from Lebanon (kubbe, sambusak, stuffed grape leaves), Italy and France. The interior mixes modern design with antique furnishings and a colourful tiled floor. There's a tree-shaded patio.

HAIFA Fattoush

& A ≠ V T

(\$)(\$)

38 Ben Gurion Ave, German Colony, 35023 Tel (04) 852 4930

Man R2

The specialities at this restaurant, a favourite of Haifa's Jewish and Arab elite, include Lebanese fatoush salad (fried pieces of pitta, cucumbers and tomatoes seasoned with olive oil, lemon and sumac) and, for dessert, *knafeh*. Diners can sit outside or on Damascene silk couches along the walls of a barrel-vaulted, Oriental-style chamber.

KIRYAT SHEMONA Dag Al HaDan

\$ & £ ∰ 🛩 V Ţ

(S)(S)

Just north of Kibbutz HaGoshrim, 11016 Tel (04) 695 0225

Map (1

Situated 5 km (3 miles) east of Kiryat Shemona at the confluence of two major tributaries of the Jordan, the Dan and the Hatzbani, this non-meat restaurant has specialized in freshwater and salfwater fish since 1986. Other popular options include sandwiches, salads, pasta and cakes. Surrounded by a lush forest of willow, fig and plane trees.

KIRYAT SHEMONA Dagei Dafna

\$ & ≠ V I

\$\$

Kibbutz Dafna, 12235 Tel (04) 694 1154

Map C1

Right next to a trout farm so you know what you are eating is fresh, this rural and very informal fish restaurant is situated on the Dan River, a short walk from the Horshat Tal park. It has seating inside a rough-hewn, wooden structure and outside on shaded picnic benches. The menu also includes salads, chicken and steak.

KIRYAT SHEMONA Focaccia Bar

A S FIVE

SS

Gan HaTzafon, Hwy 99, near Kibbutz HaGoshrim, Tel (04) 690 4474

Man C1

Very popular with locals, this eatery also attracts visitors from around the country, especially after they have spent the day exploring the Galilee Panhandle and the Golan. Has a wide selection of tasty, reasonably-priced dishes of generous proportions, including salads, juicy steaks, fish, seafood and pizza. A good choice for families,

KIRYAT SHEMONA HaTachana

A A F V T

1 HaRishonim St. Metulla, 10292 Tel (04) 694 4810

999 Map C1

Situated 8 km (5 miles) north of Kirvat Shemona in the charming border village of Metulla, this romantic, if somewhat pricey, restaurant is named after a nearby waterfall. It receives excellent reviews for its attentive service and succulent meat dishes, especially the steaks. Reservations are recommended.

KIRYAT SHEMONA Nechalim

L = FVT

SSS

Gan HaTzafon, Hwy 99, near Kibbutz HaGoshrim, Tel (04) 690 4875

Man C1

Revered by locals as one of the area's finest restaurants, this romantic, country-style venue delivers a truly first-rate dining experience on the banks of a tributary of the lordan. The menu is Italian, and French-influenced and the speciality is fresh fish, but seafood and meat dishes are also served. Surrounded by rich vegetation and delightful views

NAZARETH Diana

& V T

99

51 Paul VI St 16224 Tel (04) 657 2919

Map B2

The most famous restaurant in Nazareth, this unpretentious, white-tablecloth place is known for its meat dishes. which range from lamb chops to Arab-style kebab and shishlik, and for its meze salads, including tabouleh. houmous and fatoush. Also on offer are steaks, fish, seafood and several dozen sorts of wine

ROSH PINA Doris Katzavim

≠V T

(S)(S)

Main road, Rosh Pina, 12000 Tel (04) 680 1313

Map (2

After hard a day's Galilee or Golan hiking, this is a good place for a hearty, meaty meal, Specialities, many made with Golan Heights-grown beef, include steaks (New York, Porter House), lamb chops and hamburgers, all of generous proportions. Main courses come with a selection of meze salads.

ROSH PINA Auberge Shulamit David Shuv St. 12000 Tel (04) 693 1485

FV!

SSSMap C2

A sophisticated, country-style restaurant in the charming Galilee village of Rosh Pina, Specialities include stuffed vine leaves, seasonal soups, home-smoked goose breast, shrimp in Roquefort sauce, buffalo wings, sautéed trout and filet mignon. Outstanding tarte Tatin is a good dessert choice. Perfect for a romantic dinner. Reservations recommended.

ROSH PINA Pina BaRosh

占用デV!

999

8 HeChalutzim St. 12000 Tel (04) 693 7028

Man C2

This rustic, stone-built restaurant, just a short stroll from Rosh Pina's famous art galleries, affords panoramic views of the Hula Valley, the Golan Heights and often-snow-capped Mount Hermon. The French-inspired onion soup, hen-onrice with lentils, fish dishes, entrecote and pasta all get excellent reviews, as does the personalized service.

SEA OF GALILEE Ein Camonim

& A F V T

(S)(S)

Hwy 85, 10 km west of Amiad Junction, 20109 Tel (04) 698 9680

Map C2

Located on a family-run dairy farm in the rugged hills and olive trees northwest of Tabkha is this very rustic, vegetarian eatery. It is known for its fresh, farm-grown products, including goat's cheeses, olive oil and ice cream. and for its all-you-can-eat cheese meals, served with lemonade and red or white wine. Cosy fireplace in winter.

SEA OF GALILEE Ein Gev Fish Restaurant

Kibbutz Fin Gev. 14940 Tel (04) 665 8136

(S)(S) Map (2

On the eastern shore of the Sea of Galilee, this rather utilitarian restaurant is right on the water, near a swimming beach and a lakefront promenade. It has had a loyal following for decades thanks to the reasonable prices and excellent baked, fried and grilled fish, served with salad, French fries and pickles/gherkins. Also has pasta and quiche

SEA OF GALILEE Vered HaGalil

& A F V I

(\$)(\$)

Hwy 90, Corazim Junction, 12928 Tel (04) 693 5785

Map C2

On a family-run horse ranch that rents out rooms, this rustic, vaquely American-style restaurant, built of local boulders and wood beams, garners enthusiastic reviews. Specialities include juicy steaks, hamburgers, chicken dishes, salmon and aubergine lasagna. Children's meals available. Situated 5 km (3 miles) north of Capernaum.

SEA OF GALILEE Yarden

\$ & £ ∰ ≠ V Ţ

(S)(S)(S)

Beit Gavriel, Tzemah, 15132 Tel (04) 670 9302

Map (2)

At the far southern tip of the Sea of Galilee, this non-meat restaurant, inside the stunning Beit Gavriel cultural centre, affords unsurpassed views of the sea and the Golan. Specializes in fresh fish and Italian dishes (pizza, pasta, lasagna) but also serves meal-sized salads, stuffed mushrooms, quiche and a good selection of classic desserts.

TEL AVIV Aboulafia Bakery

& ≠ V

(\$)

7 Yefet St, Jaffa, 68028 Tel (03) 683 4958

Map *B3*

A visit to this bakery is a classic Jaffa experience that has been enjoyed for decades – queuing on the payement at the high glass counters and choosing fresh pittas and sesame rolls topped, or filled, with za'atar, olives, a fried egg or cheese. Purchases are best enjoyed as a picnic in nearby Old Jaffa, overlooking the sea or in the hilltop park.

TEL AVIV Ashkara

図☆よま学V

(\$) Man R3

45 Yermiyahu St 62594 Tel (03) 546 4547

Everyone has an opinion on where to find Tel Aviv's best houmous and houmous comparisons often arouse great passions, but Ashkara is certainly a contender. It is situated just a block from Park Hayarkon. Tel Aviv's "Central Park", where lawns, lakes and bike paths stretch along the Yarkon River eastwards from the old Tel Aviv Port.

TEL AVIV Icebera

L = FV

108 Ben Yehuda St. 63401 Tel (03) 522 5025

Man R3

(2)

This ice cream parlour serves the city's best ice cream, sorbet and frozen yogurt. Tel Aviy has some fine gelaterias. but Iceberg's products, made on the premises from all-natural ingredients, are in a class of their own. Photos of huge, natural chunks of ice adorn the walls.

TEL ΔVIV Rarbunia

Ł F V T

SS

192 Ren Yehuda St. 63471 Tel (03) 524 0961

Man R3

A simple, immaculate restaurant. Barbunia is small but popular and serves excellent fresh fish at reasonable prices. The service is quick and professional. The restaurant is situated two blocks inland from the Hilton Hotel tower and from a cliff that overlooks the beach. Barbunia's har is just across the street

TEL AVIV Bova

L # FV T

SS

3 HaTa'arukha St. Tel Aviv Port. 63509 Tel (03) 544 6166

Map *B3*

Situated in the north-western corner of the old Tel Aviv Port, one of the city's major dining and nightlife districts, this chic restaurant has an outside bar so close to the Mediterranean that you could fish while eating your tapas. focaccia, linguini, steak or Tarte Tatin. Perfect for a romantic snack or drink, especially as the sun sets.

TEL AVIV Elimelech

(\$)(\$)

35 Wolfson St. Florentine, 66528 Tel (03) 681 4545

Map B3

This quaint restaurant, in the rundown but lively Florentine district of south Tel Aviv, serves traditional Eastern European Jewish food, including chopped liver, chicken soup with kneidelach (matza balls), steamed cabbage and schnitzel. Traditional cholent is the big hit on Saturday. Also serves excellent on-tap been

TEL AVIV Frida Hecht

国☆ 好 V

SS

20 Ben Yehuda St, 63802 Tel (03) 620 1471

Map *B3*

Once a home delivery service for ethnic Jewish food, this is now an informal, cafeteria-style restaurant with good prices and some excellent home-style cooking. Regulars recommend the lovingly made gefilte fish, meatballs, madiadra (rice with lentils) and mafrum (Libvan-style potatoes stuffed with meat). Open until 7pm, closed Sunday.

TEL AVIV Lehem Erez

ይጨቻV T

99

53 Ibn Gabirol St. 64361 Tel (03) 696 9381

Man R3

A Tel Aviv institution, this popular place is the original venue of what is now a growing chain. It specializes in gourmet sandwiches, some of them with an unexpected fusion of flavours, and excellent, fresh salads. Lehem Erez is also a good place for breakfast. It sits on a main avenue that, in recent years, has become Tel Aviv's hottest café strip.

TEL AVIV Maganda

国众好VI

(\$)(\$)

26 Rabi Meir St, Kerem ha-Teymanim, 65605 Tel (03) 517 9990

Map *B3*

On a narrow street in the old Yemenite quarter, very near the bustling Carmel Market, this Middle Eastern meat restaurant is friendly and down-to-earth. It specializes in carnivorous treats such as grilled steak, shishlik and kebabs. Meals begin with a big selection of meze, stuffed vegetables and Moroccan-style, meat-filled "cigars"

TEL AVIV Moon

FIVE

58 Bugrashov St, 63145 Tel (03) 629 1155

(S)(S) Map B3

On a street that leads to the sea and is home to a number of relaxed cafés, this sushi bar has sleek, modern decor and a conveyor belt for the transport of raw fish delicacies. Prices are reasonable and quality is high, attracting a loyal following. Yakitori and tempura are also on offer. Good-value business lunches from noon to 6pm, except Saturday.

TEL AVIV Orna v'Ela

& A ≠ V T

(\$)(\$) Man R3

33 Sheinkin St, 65232 Tel (03) 620 4753

This creative, Israeli-style café and restaurant, long a fixture on Tel Aviv's most Bohemian (and now Bohemian-chic) street, serves both home-style and gourmet dishes. Favourites range from goat kebab and pumpkin kubbe to pasta and gnocchi with mozzarella and parmesan. Breads are baked fresh every morning. Delicious desserts.

TEL AVIV Susannah

ė ⊞ ≠V Ţ

(S)(S)

9 Shabazi St, 65150 Tel (03) 517 7580

Map B3

In the increasingly chic 19th-century Neve Tzedek district, this café-restaurant is across the street from the Susan Dallal Cultural Centre, the city's premier dance venue. Mediterranean and home-style Israeli specialities, served on a shaded balcony, include hearly soups, generous salads, kubbe, stuffed vegetables and grilled meats. Great breakfasts.

TEL AVIV Brasserie

ė ⊞ ≠V Ţ

SSS Map B3

70 Ibn Gabirol St, 64952 Tel (03) 696 7111

Dining at this café-bistro, facing Rabin Square, is like a guick trip to Paris. The excellent, traditional French cuisine includes oysters (a rare treat in Israel), bouillabaisse, juicy pepper steak, coq au vin and cassoulet (every Saturday). Reservations are recommended in the evening. Friday brunch is served from 7am to 5pm. Open 24 hours a day.

TEL AVIV Brew House

& A A ≠ V T

SSS

11 Rothschild Blvd 66881 Tel (03) 516 8666

Man R3

This micro-brewery, with bulbous copper brewing tanks as the centrepiece, has the sort of warm, beer-infused atmosphere and meaty menu selection that you would expect to find in Düsseldorf or Stuttgart. Main course options include steak, soare ribs, bratwurst, buffalo winos, chicken breast in BBO sauce, fish and seafood.

TEL AVIV Dim Sum

Ŀ FV T

\$\$\$

120 Allenby St, 65818 Tel (03) 560 4341

Мар ВЗ

On the corner of Rothschild Ave in the "City", Tel Aviv's banking and insurance district, this restaurant offers a refined Chinese dining experience. The speciality is steamed and fried dim sum with fillings that range from goose to seafood to vegetables, but rice and egg noodle dishes, soups and sushi are also on offer.

TEL AVIV II Pastaio

Ŀ⊞≠VŢ

SSS

27 Ibn Gabirol St. 64078 Tel (03) 525 1166

Map *B3*

Walk into this restaurant and you will feel almost like you are in Italy. The home-made pasta, lasagna and risotto with porcini mushrooms garner rave reviews. The tiramisu, too, is heavenly. Perfect for a long, slow, delicious meal. Open from noon to 3:30pm and 7 to 11pm; closed Sunday evening and Saturday.

TEL AVIV Kvoto

6 m FVT

SSS

7 Shenkar St, Herzliya Pituach, 46725 **Tel** (09) 958 7770

HaAliya HaSheniya Quay, Jaffa, 68128 Tel (03) 682 4741

Map B3

On a stylish street lined with trendy restaurants, packed at lunchtime with Israel's high-tech elite, this Japanese restaurant and sushi bar is known for its modern, Japanese-inspired decor, attentive service and professionally prepared cuisine. Tuna blue laguna (tuna braised on the outside, raw on the inside) is highly recommended.

TEL AVIV Margaret Tayar

Ø b ⊞ ≠ V T

\$\$\$Map 83

Authentic Tunisian, Libyan and Mediterranean cuisine is what keeps bringing people back to this unpretentious, if somewhat pricey, place on the quay below Jaffa's Old City. The service is not quick but the specialities – fish, couscous with mutton and stuffed grape leaves – are very tasty indeed.

TEL AVIV Nanouchka

FVI

V R

28 Lilienblum St, 65133 **Tel** (03) 516 2254

\$\$\$ Map B3

Elegantly and very comfortably furnished, with one corner devoted to low seats with huge cushions, this restaurant is an excellent place to sample the little-known cuisine of the Caucasus nation of Georgia. Favourites include badridjani (aubergine stuffed with nuts), Jubio (thick, sour bean soup) and khachapuri (cheese-filled pastries).

TEL AVIV Orca Kitchen Bar

ė ≠ V T

SSS

57 Nahalat Binyamin St, 65163 **Tel** (03) 566 5505

Map B3

In a 1930s Bauhaus-style building in the historic Nahalat Binyamin area, this very civilized restaurant has elegant table settings, a sleek wooden bar and some surprising artwork on the walls. Fish and seafood, and a few meat dishes, are prepared with a distinct French accent and served with panache.

TEL AVIV Unami

Ł V Ţ

18 HaArba'a St, 64739 Tel (03) 562 1172

\$\$\$Map B3

Situated on a street lined with trendy, excellent restaurants, this place is considered by local connoisseurs to be one of the city's finest purveyors of Japanese cuisine. Amid elegant surroundings, the outstanding dishes served here include a huge selection of sushi and sashimi. There's also a bar.

TEL AVIV Yo'ezer Bar Yavin

& FV T

2 Yo'ezer Ish HaBira St, Jaffa, 68027 Tel (03) 683 9115

\$\$\$Map B3

Situated just outside Jaffa's picturesque Old City, around the corner from the Clock Tower, this very romantic wine bar and restaurant serves outstanding French-style delicacies such as oysters, beef carpaccio, salmon fillet and boeuf bourquipnon. Exceptional selection of wines from Burqundy, Bordeaux, Tuscany and around the world.

TEL AVIV Mul Yam

& ≠V T

\$(\$)\$(\$)

Hangar 24, Tel Aviv Port, 63506 Tel (03) 546 9920

Map B3

Israeli restaurants do not get any finer, more exclusive or pricier than this world-class seafood and fish place, in the midst of some of the city's most fashionable pubs, restaurants and nightspots. Specialities include Breton oysters, beef *carpaccio* with Jerusalem artichoke and asparagus, and various shrimp and lobster dishes. Incredible wine list.

THE DEAD SEA AND THE NEGEV DESERT

BETHLEHEM Al-Atlal

& FI V T

(S)(S)

Manger St, Paradise Hotel Tel (02) 274 4542

Map *B3*

The sweet smell of nargila (water pipe) smoke often wafts through this Arab-style restaurant, decorated with Bedouin-inspired furnishings. Specialities include gedra (lamb and rice with yogurt sauce), 10 kinds of salad and grilled meats. Generally open only on weekends; reservations are recommended. Live music Saturday evening.

と a デ V T FILAT Last Refuge **SS** Coral Beach, 88000, Tel (08) 637, 3627 Man B7

Several kilometres south of the city centre, this restaurant has some of the best fish and seafood in town. Seating is either inside, in a dining room decorated with old nautical equipment reminiscent of New England, or outside (except in winter). The calamari and coguilles St Jacques are especially good.

FV V (8) **EILAT Pastory** 7 Tarshish St. 88000 Tel (08) 634 5111 Man R7

A little north of the main beach, this well-regarded Italian restaurant has slightly overdone rustic Italian decor and a kitchen area that is visible to diners. Specialities include entrecote, pasta with shrimp sauce and delicious desserts

such as tiramisu. The pasta is fresh and home-made, as are the Tuscan-style sauces.

FII AT Rrasserie A E F V T **SSS**

North Reach 88000 Tel (08) 636 3444 Man B7 Inside the King Solomon Hotel, this kosher establishment, with sparkling glasses on white tablecloths, is an ideal

retreat for lovers of classic French cuisine, although influences from Italy and Fast Asia are also in evidence.

dine on delicious, spicy cuisine from another place and time, but with great views of the Gulf of Agaba.

Specialities range from beef Wellington and roasted goose with potato purée to fish and vegetable dishes EILAT Chao-Phya ☆ 乗 🗲 V Ţ 999

Southern Beach, 88000 Tel (08) 636 0360 Man R7 About 5 km (3 miles) south of town, inside the Orchid Hotel complex, this romantic Thai restaurant occupies a soaring, all-wood building brought over from Thailand, which is where the staff are from too. A great place to

JERICHO Al-Rawada BI F F V V (8) Ket f'il Wad neighbourhood Tel (02) 232 2555 Map C3

This attractive, family-run garden restaurant, is hidden in a grove of citrus and palm trees located off the main road. a little south of the centre of town. The salads and other starters, grilled meat dishes and freshly-squeezed lemon drink are excellent, as is the verdant, tree-shaded setting. Attentive service. Open from 8am until late afternoon.

WESTERN IORDAN

AMMAN Hashem Ø ⊕ V (\$) Opposite Cliff Hotel, Downtown, Tel (06) 463, 6440 Man C3

Founded in the 1920s, this no-nonsense 24-hour budget restaurant is an Amman institution, packed with locals.

Only two dishes are served – houmous and fuul (hot beans), both with flat bread – although you can pick up a bag of falafel balls from the stand next door. Wash it down with a glass of scalding hot, milkless, sweet tea.

AMMAN Tarweea ■ E V (\$) Opposite KFC, Shmeisani Tel (06) 569 1000 **Map** *C3*

A pleasant, guiet, budget-priced Arabic restaurant tucked away off the main street in this bustling West Amman neighbourhood, with no sign in English (it is attached to the Hava Cultural Centre). The dining area is open, airy and spacious – an unusual setting to try Arabic meze and grills, fresh-baked manageesh bread and stuffed falafel.

も月 乗 V T **AMMAN Blue Fig** (\$(\$) Prince Hashem bin al-Hussein St, Abdoun, 11844 Tel (06) 592 8800 Man C3

One of Amman's hippest places to hang out, located on the fringes of the city proper. The interior is all subtle lighting and contemporary design, with chic, wealthy Ammanis enjoying the international fare. The wraps, salads

and light bites are all done with panache. A fascinating glimpse of Jordan's "beautiful people"

AMMAN Champions £ 54 ₹ (\$)(\$) At the Marriott Hotel, Issam al-Ajlouni St, Shmeisani Tel (06) 560 7607

Amman has the full range familiar Western fast-food outlets, but you would do better at Champions. Here, in a brisk and breezy US-style sports bar ambience, with TVs showing live sports events, you can tuck into high-quality burgers with fries, nachos, salads and other fast food offerings, in huge portions. Also at the Marriott on the Dead Sea.

AMMAN Reem al-Bawadi **(S)(S)** Near Waha Circle, Tlaa al-Ali, West Amman Tel (06) 551 5419 Map C3

An excellent choice for top-notch Arabic cuisine in an authentic, informal setting, much favoured by Jordanian families and business-people. Seating is either in the vast interior, or – in warmer months – outside in a gigantic Bedouin-style tent pitched in the gardens. Service is welcoming, accommodating and discreet.

V **(\$)(\$)** AMMAN Romero Off 3rd Circle, Jabal Amman Tel (06) 464 4227 Map C3

Perhaps Amman's finest Italian restaurant, tucked away down a leafy side street opposite the InterContinental Hotel. The ambience is perfect, with bow-tied waiters gliding noiselessly around a cosy, tasteful dining room, and the food is exquisite, using the freshest of ingredients. Upstairs is the informal Living Room, for light bites and lounging.

AMMAN Wild Jordan

Othman bin Affan St. off Rainbow St. below 1st Circle, Jabal Amman, Tel. (06), 463, 3542

⊕ V **S**(**S**)

A wonderful wholefood cafe/restaurant attached to the offices of the Royal Society for the Conservation of Nature (RSCN). The building is perched on a hillside overlooking Downtown Amman, with spectacular views from its open terrace. All the food is organically produced and sourced locally – salads, wraps, smoothies and minty iced lemonade

AMMAN Fakhr el-Din

40 Taha Hussein St, between 1st and 2nd circles, Jabal Amman Tel (06) 465 2399

000 Man C3

Ouite simply one of Jordan's loveliest restaurants, and one of its best. An elegant 1920s town house, on a quiet residential street, has been beautifully restored and converted into a formal Arabic restaurant of the highest quality. The meze and grills are impeccable, as is the service. Reservations are essential; in summer, book a table on the terrace.

AMMAN Noodasia

Abdoun Circle Tel (06) 593 6999

999 Man C3

Highly acclaimed Asian restaurant, in the heart of the Abdoun buzz. The building design is smart and contemporary. with exceptionally well-prepared and presented food to match, ranging from Szechuan staples to Thai dishes and sushi all very authentic. Afterwards, roam the bars and cafés of Abdoun for something sweet or a nightcan

AMMAN Tannoureen

\$(\$)

Shatt al-Arab St. Umm Uthaina. West Amman Tel (06) 551 5987

Man C3

Vying for the title of Jordan's best restaurant, this is an outstanding place to sample the finest of Lebanese cuisine in an elegant, formal setting. The meze are exceptionally good, the mains cover the range of grills and fish and the desserts, if you make it that far, are out of this world. Service is warm, smooth and courteous

AOABA Ali Baba

Ł∌VŢ

(8) Map B7

Situated in a great location, on a bustling corner overlooking Agaba's main Princess Hava Circle, Ali Baba is a longestablished, informal local restaurant, generally packed with both Agabawis and tourists sampling Lebanese cuisine, chatting and watching the town go by. The fish and seafood are notably good and the service is genial.

AOABA Floka

SS

Al Nahda St, 77110 Tel (03) 203 0860

Princess Hava Circle Tel (03) 201 3901

Map *B7*

In the centre of town, the street behind the Aqaba Gulf hotel is lined with interesting cafés and restaurants. Alongside the Alcazar Hotel stands Floka, a great little fish and seafood restaurant. Choose from the catch of the day or pick Arabic specialities from the extensive menu.

AQABA Bourj al-Hamam

Ł ∄ V T

At the InterContinental Hotel, King Hussein St. North Beach 77110 Tel (03) 209 2222

SSS Man R7

Agaba's big hotels all have excellent restaurants, but the InterContinental's Bourj al-Hamam is exceptional, offering exquisite Lebanese specialities alongside the hotel's pool and palms, looking out to the beach and the Red Sea. The meze are superb, as are the fish specialities. The restaurant in the InterContinental in Amman is as good.

AQABA Royal Yacht Club

a V T

(S)(S)(S)

Off the main corniche, 77110 Tel (03) 202 2404

Off the main Princess Hava Circle, a side-road (with staffed gates) leads down to the marina, where you will find this wonderful restaurant. Catered by Romero of Amman, it offers a range of Mediterranean cuisine, from fish and wood-fired pizza to salads and Arabic meze, in a formal, airy space on the waterfront, with spectacular views.

と月銀戸VP (\$(\$) DEAD SEA Mövenpick Dead Sea Rd, Sweimeh, 11180 Tel (05) 356 1111 Map C4

Dining at the Dead Sea is a case of picking a hotel. The Marriott and the Kempinski both have excellent restaurants and terrace cafés, but the Mövenpick is perhaps the most atmospheric and offers exceptional quality. Try the lavish Mediterranean buffets at Saraya, in the main building, or Luigi's, a great little Italian on the resort's "village square".

MADABA Haret Jdoudna

aVT

(\$)(\$)

King Talal St, 11181 Tel (05) 324 8650 Man C4

On a journey north or south through Jordan, or a trip out of Amman, it is worth the detour to Madaba to try this splendid, traditional Arabic restaurant, occupying a historic building in the town's old quarter. The setting is perfect, with tables dotted around an old courtyard home, and the food - meze, grills, fresh-baked bread - is exquisite.

PETRA Mövenpick

& V T

SSS

Wadi Musa, 218101 Tel (03) 215 7111

Map C5

Dining in Wadi Musa is mostly quite ordinary. For something special, head to the Mövenpick: on one side of their beautiful internal atrium is the Saraya restaurant, offering extensive buffets; on another is the Magaad bar; and opposite is the formal Liwan restaurant, Wadi Musa's best, with a high-priced menu of Mediterranean specialities.

UMM OAIS Resthouse

a V I

(\$)

Umm Qais Tel (02) 750 0555 or book through Romero in Amman (06) 464 4228

Map C2

Umm Oais - once the Roman city of Gadara - is located in the northernmost corner of Jordan. Within the ruins, an Ottoman school has been beautifully converted into a splendid restaurant. The menu is simple – salads, meze, grills, pasta – but the location is exceptional, on a high plateau overlooking the Sea of Galilee and Golan Heights.

Choosing a Restaurant in the Red Sea and Sinai

The restaurants listed on this page have been selected for their value, good food, atmosphere and interesting location within the Red Sea and Sinai area. For key to symbols and map references, see back endpaper.

PRICE CATEGORIES

Prices are based on a three-course meal for one including coffee, tax and consico

Under 30 Egyptian pounds (£) Grider 30 Egyptian pounds (£) £) 50–100 Egyptian pounds (£) £) £) 100–150 Egyptian pounds (£)(£)(£)(£) Over 150 Egyptian

THE RED SEA AND SINAL

DAHAR INMO Divers' Home Restaurant

₽V

(£)(£)

Al-Mashraha, Dahah, Tel (069) 3640 370

Man F6

Located right on the beach at Dahab, this restaurant forms part of the INMO Divers' Resort and is built to the same architectural style as the main building, with lots of arches and domes. It serves good Oriental, vegetarian and international cuisine, with its speciality being Egyptian buffets and drinks such as Sahlab.

DAHAR Nesima Restaurant

& ∰ V Ţ

(£)(£)

Mashraba, Dahab Tel (069) 3640 320

Man F6

The Nesima is a cosy and intimate restaurant within the Nesima Hotel, which is renowned for its excellent diving centre. The restaurant serves international cuisine, along with Egyptian dishes such as koshari followed by traditional desserts. There is a roofton har

DAHAB Nirvana Indian Restaurant

(£)(£)(£)

Nirvana Dive Center, Lighthouse, Dahab Tel (061) 046 061

Map F6

Open for breakfast, lunch and dinner, the Nirvana offers a mouth-watering selection of fresh Indian dishes, prepared by Indian chefs using only the finest imported spices and ingredients. Food and drinks are served on the beach or the patio. Hotel guests enjoy a discount on their meals and have the option to eat on the first-floor deck with a sea view.

NAAMA BAY Kokai Grill Room

(£)(£) Map F7

Ghazala Hotel, Naama Bay, Sharm el-Sheikh, Tel (069) 3600 150

The Kokai Grill Room at the Ghazala Hotel offers the finest in Polynesian and Chinese cuisine in an elegant setting. Each evening the restaurant's team of chefs theatrically prepares the grilled dishes at table grills. The duck, spring rolls and rice dishes are also recommended.

NUWEIBA Oasis Restaurant

x V Ţ

(£)(£)

Nuweiba Resort, Nuweiba City Tel (069) 3500 402

The Leserena has a great view over the Nuweiba Resort's beachside gardens and pool area. The cuisine is largely Egyptian and classic international, with dishes like pizzas and pasta, fresh fruits, salads, vegetarian dishes and desserts in abundance

SHARM EL-SHEIKH Al-Fanar Restaurant

V T

(£)(£)(£)

Ras Un Sid Beach, Sharm el-Sheikh, Tel (069) 3662-218

Like many of the restaurants in Sharm el-Sheikh, the Al-Fanar serves Italian cuisine, but what makes this one stand out from the rest is that fresh produce from Italy is regularly used and its location right on the beach, below the lighthouse, provides an intimate setting. Good wine list.

SHARM EL-SHEIKH La Luna Restaurant

占月無デV▼

£££

Ritz-Carlton Resort, Om El Seed, Sharm el-Sheikh Tel (069) 3661 919

With an experienced Italian chef who excels in specialities such as calamari, potato qnocchi and homemade pasta, a visit to La Luna will be a memorable experience. A list of fine Italian wines and grappa is served. The restaurant has a luxurious feel and is located within the Ritz-Carlton Resort.

SHARM-EL-SHEIKH Safsafa

(£)(£)(£)

Asia Mall, Sharm-el Sheikh Tel (069) 3660 474

Map F5

The Safsafa restaurant serves well presented fresh fish dishes, along with a good selection of vegetarian meals, such as Fuul and Taamiyya. It can usually be found full of discerning diners. Located right on the waterside at Naama Bay, in the shopping centre, the restaurant is bright and welcoming

TABA Castle Zaman Restaurant

☆月 m V T

(£)(£)(£) Map F5

Nuweiba-Taba Road, Taba Tel (069) 3501 234

This impressive monument commands a dramatic mountainous view of four countries. Castle Zaman's speciality is slow-cooked food – some dishes are cooked for up to three hours, leaving guests time to enjoy the pool, have a massage, explore the underground treasure room or relax with a fresh cocktail at the bar. Not suitable for children.

SHOPS AND MARKETS

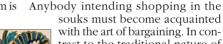
Armenian

ceramic tile

hen it comes to shopping, the main attraction in Jerusalem is undoubtedly the souks

or bazaars, of the Old City, In comparison with the great hazaars of Istanbul or Cairo Jerusalem's souks can seem small and overly touristy, but they still reward exploration (see pp148-9). The streets of the Old City away from the souks are also dotted with interesting small

shops, handicraft centres, workshops and boutiques. Most other towns and cities throughout the Holy Land also have souks, with particularly good ones





in Akko, Amman, Hebron and Nazareth.

In Jordan, the major tourist sites such as Petra and Jerash have small clusters of tourist-oriented shops where, sometimes, you can find local handicrafts and products of interest.



A typical fruit and vegetable stall

OPENING HOURS

Throughout the Holy Land there are often no strictly defined opening hours; it depends on the individual proprietor. In general, however, except for food shops, which open quite early, business activity begins at roughly 9am. Some shops close from 1 to 4pm (this is particularly the case in Jordan), but most remain open all day until around 7pm. In Jerusalem's Old City and elsewhere, the souks don't really get going until perhaps 10am and they close around sunset. Many shops and stalls in the souks are closed all day Sunday, as many of the shopowners are Christian, although others are Muslim and they stay closed on Friday instead. During the holy month of Ramadan, Muslim-owned shops throughout the Holy Land close 30 minutes to one hour before sunset.

All Iewish-owned businesses in Ierusalem and throughout Israel close from Friday afternoon to sunset on Saturday for Shabbat (Sabbath). These shops are also closed during Jewish holidays (see pp36-9).

HOW TO PAY

Major credit cards, such as Visa, American Express and Master Card, are accepted in almost all shops throughout Israel; travellers' cheques are not. In Jordan and Sinai. credit cards are less widely accepted. Only in top-end and mid-range hotels and international restaurants are cards usually accepted; in most places, you will have to pay in cash. It is usual to pay in the local currency (in

Iordan and Sinai use of any other currency is illegal), but in Israel. if vou are making a large purchase, it is possible to get a discount by paying in US dollars. This is because transactions made in a foreign currency are not subject to Israeli VAT.

VAT EXEMPTIONS

A wide range of goods in Israel is subject to a Value Added Tax (Mam in Hebrew) of 17 per

cent. Tourists are entitled to a refund on this for any purchases amounting to over 400 shekels (about US\$100). Make sure the shop you buy from has a VAT (or tax) refund. sign displayed. You need to ask the sales assistant for a special invoice showing the VAT paid in both dollars and shekels. This is then presented at the VAT counter at the airport at the time of your



Examining the wares at an Old City souvenir shop



Malkha Kanyon Mall in Malkha, Jerusalem

departure. You must have the purchases with you to cross-check against the invoice. Queues at this counter can be very long, so get there with time to spare.

DEPARTMENT STORES AND SHOPPING MALLS

Israel has a rapidly growing number of large shopping centres and US-style out-oftown malls. Both are filled with standard mall-type outlets that sell everything from greetings cards to electronics items, most of which are imported from

Europe and the United States Jerusalem has several large malls inlauding one of the biggest in the country, the Malkha Kanvon Mall out in the Malkha suburb of West Jerusalem. In the centre of the city. City Tower is a multi-storey shopping centre at the coner of Iaffa Road and King George V Street. Tel Aviv's newest and biggest mall is the Azrieli Centre in the base of three modern towers on

the northeastern edge of town. More centrally located malls in Tel Aviv include the **Dizengoff Centre** on Dizengoff Street and the **Gan ha-Ir Shopping Centre** just north of Rabin Square.

As well as the shopping opportunities, Israel's malls are typically full of good, moderately-priced restaurants, snack bars and cafés. Given that they are air-conditioned, they can be great places for pedestrians to escape from the often stifling heat outside.

Jordan's capital, Amman, has also succumbed to the mall craze. The city's biggest is Mecca Mall, out in the northwestern suburbs, which also contains a food court, cinema and bowling alley. There's also the smaller but more centrally located Abdoun Mall.

MARKETS

In addition to the souks of Jerusalem's Old City, there are lots of good buys at the Makhane Yehuda market in modern West Jerusalem (see p131). Tel Aviv has Carmel Market (see p172), which operates every day except Saturday, and, also in the same neighbourhood, the Nakhalat Binyamin craft market (see p172), held every Tuesday and Friday. In Jordan, Downtown Amman has several streets filled with colourful market shopping (see p212)

BUYING ANTIQUES

In Jordan and Sinai it is forbidden to export any antique or archaeological find. The border authorities are extremely thorough in their checks in this regard. On the other hand, in Jerusalem and Israel you may buy objects from excavations. For more details and for the addresses of some reputable dealers, see pages 148–9.

HOW TO BARGAIN

Buying and selling in the Middle East is traditionally a highly ritualized affair, in which bargaining is far more than just haggling for a cheap price. The aim of the exercise is to establish a fair price that both vendor and buyer are happy with. As part of the process, a shopowner may well invite you to have a cup of tea or coffee and may literally turn the place upside down to show you something; you should not feel obliged to buy because of this, it is common sales practice and all part of the ritual.

Bargaining, by the way, is not socially acceptable in city-centre shops, but it is unavoidable in the souks if you don't wish to pay greatly over the odds.

The way to go about it is that once you identify an article that interests you, especially an expensive one, be brave enough to offer half the price quoted by the shopowner. Don't be put off by any feigned indignation on the part of the shopkeeper and only raise your next offer by a small amount. Through offer and counter-offer you should



Haggling over the price – time-consuming but essential to avoid paying over the odds

arrive at a mutually agreeable price. If you don't reach a price you think is fair then simply say thank you and leave. Making to walk away often has the effect of bringing the price plummeting down.

In theory, no one gets cheated because you, the buyer, have set the price yourself; it follows that you are happy with what you have agreed to pay, and the shopkeeper will certainly never sell at a loss.

Where to Shop in the Holy Land

Jerusalem's souks are the first place to look for many of the items produced in this region (for shopping in Jerusalem, see pages 148–9), but there is also plenty of other good shopping in the Holy Land. Tel Aviv is probably Israel's finest shopping city, with several malls and markets, and lots of great boutique stores on and off Dizengoff Street. Amman, in Jordan, has lots of great arts and crafts items, a lot of which can also be found at stores in the more popular tourist destinations such as Madaba, Petra and Jerash.



Jewish menorahs for sale in the Old City of Jerusalem

RELIGIOUS ARTICLES

For Christian religious items there are any number of shops in Jerusalem's Old City (see p149). However, prices are generally lower in Bethlehem, which is where many of these items are made. One place worth visiting here is the Holy Land Arts Museum on Milk Grotto Street, which specializes in wooden objects with mother-of-pearl inlay, and inlaid metalwork (damascene).

For Judaica, visit the Jewish Quarter in Jerusalem's Old City and along central Ben Yehuda Street in Tel Aviv. Visit Pninat-ha'kesef in Tel Aviv for a wide selection of candlesticks and paintings.

CERAMICS

Jerusalem is the place for beautifully coloured Armenian ceramics, but there are other styles produced elsewhere in the region. **Beit el-Badawi** in Amman sells the designs of local craftspeople who work in both traditional and modern styles. Pieces incorporate Arab calligraphy. Also in Amman, **Silsal Ceramics** is another good sales studio specializing in modern pottery.

For something really chic, visit **Blue Bandana** in northern Tel Aviv, which stocks a fine array of beautiful tableware, much of which is designed specially for the store.

TEXTILES AND RUGS

The shops and market in the centre of Ramallah are a good place to look for densely embroidered Palestinian textiles. Cushions and bags made from Bedouin textiles are found in most souvenir shops in Israel. Prices vary little, but for Bedouin rugs, vou would do better to buy in Jordan, Madaba (see p216). in particular, is famous for its colourful rugs. These can be bought around town. but one recommended place is Madaba

Oriental Gifts, which is opposite St George's Church. Shtihei **Carmel** in Rehovot, near Tel Aviv. specializes in Carmel rugs.

JEWELLERY

Some of the region's most distinctive jewellery is made by the Bedouin. It is sold at the street markets of Nakhalat Binyamin (see p172) in Tel Aviv, in many of the boutiques in Jaffa and at the Thursday market in Beersheva.


For more contemporary pieces **Agas and Tamar** is an upmarket boutique selling exquisite own-designed, one-off pieces. Even if your budget doesn't stretch this far, it's a beautiful shop in one of Tel Aviv's most interesting neighbourhoods.

HEBRON GLASSWARE

In Jerusalem, the first three shops on the left-hand side of David Street, going from Jaffa Gate, have the best selection of glassware. However, much lower prices are offered in the souk at Hebron. At Madaba in Jordan, Madaba Oriental Gifts has a good range of Hebron glassware, often at prices even lower than those in Hebron.

COSMETICS

The Arab town of Nablus is famed for its olive-oil soap, available at almost any East Jerusalem grocer's and in the Old City souks, especially on Khan el-Zeit Street. In Galilee the soap is sold in many souvenir shops, particularly in Nazareth, but at higher prices.



Craftsman hand-knotting the fringe of a rug

cosmetic products made by the two companies. Ahava and Mineral. These are sold at all well-stocked pharmacies and at the Duty-Free Shop at Ben Gurion airport. When visiting the Dead Sea, you can buy directly from the Ahava Factory, north of Ein Gedi. It is open daily, but closes at 2pm on Fridays. There is also an Ahava Mineral Lounge at the Hilton Tel Aviv and a major Ahaya outlet at the Ein Bokek spa resort on the Dead Sea shore.

A range of Dead Sea products is also sold at a shop called **Holy Treasures**, opposite St George Church in the town of Madaba, Jordan.

SOUVENIRS

Sandals, bags and belts are good articles to buy throughout the Holy Land. Copperware is also a good buy, notably coffeepots and trays, often etched with arabesque patterns. A

more exotic souvenir is a nargileh, or Arab water pipe. All of these can be found in Jerusalem and also in Amman, where a particularly good one-stop shopping opportunity is offerd by the El-Alaydi Jordan Craft Centre, which has a vast selection of locally produced items, including Hebron glassware, Palestinian embroidery and Bedouin tent accessories.

In Madaba in Jordan, there is a complex of excellent **craft shops** just north of the Madaba Museum, offering everything from textiles

to jewellery to mosaics.
At Petra, look at for
the Made In Jordan

the Made In Jordan shop, which is near the entry gate to the site, and which has topquality locally made items, including camelhair shawls and olive. Decorative bottles

filled with coloured sand are popular Jordanian souvenirs, especially at Wadi Rum and Petra

DIRECTORY



Making sand-filled bottles, Jordan's most prevalent souvenir

For a very different sort of souvenir, an extensive range of recordings of modern and traditional Jewish music can be found at **Tower Records** in Tel Aviv. Alternatively, the **Bauhaus Centre** in Tel Aviv has a gift shop selling miniature models of some of the city's landmark 1930s architecture (*see p171*), as well as books and prints.

Abdoun Mall

El-Hashimi St, Abdoun, Amman, Jordan. **Tel** (06) 5920296.

SHOPPING MALLS

Azrieli Center

132 Petach-Tikva Hwy, Tel Aviv.

Tel (03) 6081199.

City Tower

Corner of Jaffa Rd & King George V St, Jerusalem.

Dizengoff CentreDizengoff St. Tel Aviv.

Dizengoff St, Tel Aviv. **Tel** (03) 621 2416.

Gan ha-Ir Shopping Centre

71 Ibn Gabirol St, Tel Aviv. **Tel** (03) 527 9111.

Malkha Kanyon Mall

Malkha, West Jerusalem. *Tel* (02) 679 1333.

Mecca Mall

Mekka el-Mukkaramah Rd, Amman, Jordan. **Tel** (06) 552 7945.

RELIGIOUS ARTICLES

museum com

Water pipes,

or nargilehs

Holy Land Arts Museum

Milk Grotto St, Bethlehem. *Tel* (02) 274 4819. www.holylandarts

Pninat-ha'kesef 1/86 Ha'kishor St, Tel Aviv

Tel (03) 518 1406. www.pninat-hakesef.vbav.co.il

CERAMICS

Beit el-Bawadi

Fawzi el-Qawoaji St, Amman, Jordan. **Tel** (06) 593 0070.

Blue Bandana

52 Hei Beyar, Kikar ha-Medina, Tel Aviv. **Tel** (03) 602 1686.

Silsal Ceramics

Innabeh St, North Abdoun, Amman, Jordan. *Tel (06)* 593 1128. **www**.silsal.com

TEXTILES AND RUGS

Madaba Oriental Gifts

Madaba, Jordan.

Shtihei Carmel

Bilu Center, Rehovot **Tel** (08) 935 5557.

JEWELLERY

Agas and Tamar 43 Shabazi St. Neve

Tzedek, Tel Aviv. **Tel** (03) 516 8421.

COSMETICS

Ahava Factory

Kibbutz Mitspe Shalem, Route 90, Dead Sea. **Tel** (02) 994 5100.

Ahava Mineral Lounge

Tel Aviv Hilton, Independence Park, Tel Aviv. **Tel** (03) 520 2222.

Holy Treasures Talal St. Madaba, Jordan.

Talal St, Madaba, Jordan. **Tel** (05) 324 8481.

SOUVENIRS

El-Alaydi Jordan Craft Centre

El-Kulliyah el-Islamiyah St, Jebel Amman, Amman, Jordan

Tel (06) 464 4555.

Bauhaus Centre

99 Dizengoff St, Tel Aviv. **Tel** (05) 522 02459. **www**.bauhaus-center.

Craft shops

Haret Jdoudna Complex, Talal St, Madaba, Jordan. **Tel** (05) 324 8650.

Made In Jordan

Petra, Jordan. **Tel** (03) 215 5700. **www**.madeinjordan.com

Tower Records

1 Allenby St, Tel Aviv. **Tel** (03) 517 4044.

What to Buy in Jerusalem and the Holy Land



Fish pendan

Visitors on the lookout for unusual souvenirs, or the products of different cultures and ages, will certainly find something to their liking in Jerusalem, either in the souks and alleyways of the Old City, or in particular districts of the modern city. Some artifacts, such as pottery, brass and silver objects, Bedouin textiles and Arab jewellery, are sold throughout the

Holy Land. However, in Jerusalem you will find an especially wide range of Jewish religious articles (while other places concentrate on Christian or Muslim items), and Armenian pottery.



Blue Hebron Glass

Most of this attractive glass, in shades of light blue and turquoise, is made to imitate Roman and Phoenician vessels. Some modern designs and full dinner services are also produced.



Copper goblets



Firian with spirit stove

Copper- and Brassware

Copper plates, jugs, pots, trays and goblets, all usually engraved, are found everywhere. So, too, are traditional firjan (coffee pots) and large platters made of beaten brass.

Armenian Ceramics

The best-known decorative pottery is produced by the Armenian community, which has had a presence in Jerusalem since the 4th century (see pp106–7). It is characterized by the

characterized by abundant use of blue and yellow, and of floral motifs. The designs are usually intricate and painted on a white ground.







Silver and Pewter Jewellery

The Yemenite tradition of silver filigree work has been extensively adopted by religious and secular jewellers in the Holy Land. Look out also for attractive, modern pewter jewellery set with semi-precious stones, as well as traditional blue glass-eye and khamsa (hand-shaped) lucky charms, popular with Arabs and Jews alike.



Blue glass-eye pendants



Modern brooch



Silver khamsa

Olive-wood Objects

Crucifixes, rosaries, Nativity scenes and figures of Christ, the Virgin Mary and the saints carved in bard, lightcoloured and attractively-

attractivelygrained olive
wood make
evocative
souvenirs. The
best come
from the
Bethlehem



Olive-wood sculpture

Jewish Liturgical Articles

These often beautifully-made objects include the kippah (male skullcap), tallit (pure wool prayer shawl), kiddush (blessing) cup, besamin (spice-holder), mezuzah (prayer container hung at front doors) and

for Yom Kippur).







hesamim

Kippah and tallit

Rugs and Fabrics

shofar (ram's born blown

Robust and vividly coloured Bedouin rugs, cushions and bags made from the cloth formerly used as Bedouin saddle covers, and traditional, finely embroidered Palestinian dresses are popular buys.





Bedouin cushion covers

Bedouin fabrics

Palestinian fabrics



Ancient Household Articles and Coins

Reputable dealers in finds from archaeological sites will often have attractive basalt, earthenware and stone kitchen vessels, small terracotta amphorae and Roman and Phoenician glassware. Coins from many historical periods are fairly plentiful, but beware of fakes.

Beauty Products from the Dead Sea and Nablus

A vast range of creams, soap, salts and Dead Sea mud, using the mineral properties of the unique Dead Sea salt, is sold to alleviate skin conditions. Nablus soap,

which has olive oil and less than two per cent caustic soda as its only ingredients, is cheap, fragrant and long-lasting, and is good for use in dry climates.



Nablus soap



Dead Sea lotions

Local Delicacies

Specialist shops stocked with large sacks of nuts, dried fruits, pulses and dried vegetables are fascinating places to explore. They often sell spices, too. All these products make good buys as they are easy to carry, and keep well at home.



Dried apricots











Chickpeas Mulberries Almonds

ENTERTAINMENT IN THE HOLY LAND

hile Jerusalem has its theatres, concert halls and cinematheque (see pp150-51). Israel's real centre of entertainment lies some 60 km (37 miles) west in Tel Aviv If Ierusalem is as Israelis often say, the city Entrance Performing where they pray and Haifa is is definitely where they play. High



Arts Centre, Tel Aviv

opera house, several theatres, and a busy dance and performing arts centre. Popular culture is supported by myriad bars, clubs and live music venues. Elsewhere, there is far less going on, although Iordan's capital Amman boasts several busy cultural centres and

the city where they work, then Tel Aviv cinema complexes. Down on the Red Sea coast and in Sinai, entertainment is culture is catered for by a fine modern largely limited to bars and nightclubs.



The Israel Philharmonic Orchestra

INFORMATION

The Ierusalem Post and the English-language edition of the newspaper Ha-Aretz, both of which are available throughout Israel, carry daily entertainment listings. Both also have extensive cultural supplements on Fridays with detailed listings of events for the week to come. There is also an English-language listings magazine Time Out Tel Aviv published every two months and available free at certain bars and hotels. Tourist offices (see p299) also have abundant events magazines.

In Jordan, look out for the Jordan Times and the weekly The Star, or, when in Amman, visit books@cafe, an internet café-cum-bookshop, whose notice boards provide the best way of finding out what's on in the capital.

In Sinai, look out for the monthly Egypt Today, which carries what's on information.

CLASSICAL MUSIC

The Israel Philharmonic. one of the world's most prestigious orchestras, is based in Tel Aviv at the Performing Arts Centre. The neighbouring Tel Aviv Museum of Art also hosts regular chamber music concerts and other classical events in its Recanati Hall Smaller venues include the Felicia Blumenthal Centre and Einav Cultural Centre, both of which host local and international classical muscians.

In the village of Ein Kerem (see p138) near Jerusalem, young musicians give free recitals of chamber music every Friday at noon from October to May at the Fountain of the Virgin in the

Targ Centre.

In Amman, there's large modern Royal Cultural Centre, which presents a varied programme of traditional Arabic music theatre and dance The King Hussein Cultural Centre also hosts occasional classical and Arab music performances.

OPERA

Tel Aviv's Performing Arts Centre is home to the New Israeli Opera, a world-class company, which puts on four or five new productions a vear. The centre also frequently hosts visiting productions from Europe and America.

ROCK, JAZZ AND BLUES

Even in partying Tel Aviv, the live music scene is surprisingly disppointing. Local rock

bands of variable quality perform most nights at Camelot and Ha-Bima Club and also at Mike's Place, which is a foreigner-friendly bar down on the seafront. Benchmark is a relative newcomer featuring live music in the barsaturated area of Nakhalat Binyamin. For hardcore fans who

are prepared to travel, Barbie mixes Israeli rock with Russian hard rock

Classical street

musician

Cafe Henrietta, Coffee House and Green Racoon, all of which are in central Tel Aviv, all feature jazz at least one night a week. Call or see the local press for details.

In Amman, weekly concerts of very varied music are put on by

BARS AND CLUBS

In Tel Aviv, the main cluster of bars is in the Nakhalat Binyamin district, particularly around the southern end of Rothschild

Lillenblum. The venue that has young hipsters queuing outside every night is

Nanuchka, a rowdy but classy bar-restaurant with surreal decor and a permanent party vibe. Around the corner, the splendidly named Betty Ford is a New York-style bar with a SoHo-style buzz. There are also plenty of good late-night spots around the Cinematheque on Ha-Arbaa Street and up in the Old Port (see p168) area, which is where you'll find Hannah'le, a bar with a wooden deck jutting out over the water.

Also up at the Old Port are a couple of super clubs, including long-time favourite the **Fifth Dimension**. However, perhaps the most fascinating and singular club is **Ha-Hamman**, a strikingly beautiful, converted Turkish bathhouse in Jaffa.

For something more casual and laidback, there's **Mike's Place** down near the seafront



Tel Aviv's Suzanne Dellal Centre, renowned for excellence in modern dance

in central Tel Aviv or the **Gordon Inn**, a local pub with a pool table and a reliably friendly crowd.

In Amman, there are plenty of bars and clubs in the untown neighbourhoods such as Abdoun and Shmeisani. One of the most popular places is the Big Fellow Irish **Pub**, which is run by the Sherton group, Drinks include, of course, Guinness and there's Guinness pie to eat Champions is an American-style sports bar at the Marriott, while the Living Room is an attractive lounge bar with a good. Americaninfluenced food menu.

In Petra, do not miss the chance to have a drink at the **Cave Bar**, which occupies a geniune 2,000-year-old Nabataean rock tomb. There's livebedouin music most nights too.

In Sinai, bars and clubs are generally found in the many resort hotels.

DANCE

The internationally-known Bat Sheva company is the mainstay of modern Israeli dance. There are no classical ballet companies in Israel, but contemporary dance is very much alive here. The focal point of dance activity is the



Spontaneous outdoor dancing on

Suzanne Dellal Centre, a superb, old Ottoman building at the heart of the historic, southern Tel Aviv district of Neve Tzedek, which has benefited from extensive architectural renewal. In Jerusalem, dance can be seen at the Centre for Performing Arts in the Jerusalem Sherover Theatre complex, while Jewish and Arabic folk dancing performances take place on Monday, Thursday and Saturday evenings in the YMCA auditorium.

In Jordan, there are two wellestablished national folkloric groups. Both dance at the **Royal Cultural Centre** and, occasionally, at the Roman Theatre, both in Amman (see p212). Folkloric dance also features quite heavily at the **Jerash Festival** (see p37).



Dining, drinking and dancing al fresco in Atarim Square, Tel Aviv



Tel Aviv's Ha-Rima Theatre

THEATRE

Plays in Israel are almost always performed in Hebrew (or, less commonly, Arabic). although some of the bigger theatres such as Tel Aviv's Ha-Rima Theatre and New Cameri Theatre (and Jerusalem's Sherover Theatre, see p151) have headphones providing English-language translation for some performances. though there are a lot of performances in English as well. Productions, in all cases. range from revivals of the classics of world drama (both old and modern) to first-run stagings of new Israeli plays.

There are several theatre festivals throughout the year in Israel (see pp36-9), the most exciting of which is the Acre Fringe Theatre Festival, which stages some performances in the city's subterranean Crusader halls.

In Amman, theatre takes place at the Royal Cultural Centre and King Hussein Cultural Centre. However. the premier theatrical event is the Jerash Festival (see p37), which brings together performers from all over the world to present their work amid the ancient ruins.

CINEMA

Foreign films shown in Israel are not dubbed, but carry Hebrew subtitles. Cinemas are plentiful, especially in Tel Aviv, where complexes such as the Rav-Chen 1-5 are modern, comfortable and air-conditioned. They tend to screen first-run Hollywood fare. The Cinematheques, of which there is one in Jerusalem (see p150) and one in Tel Aviv, specialize in art-house and independent films, as well as holding

themed seasons and retrospectives Israel's biggest movie theatre complex is Cinema City, which has 21 auditoriums and three 3D screens

There are several modern cinemanlexes in Amman offering

recent releases, including the Century Cinemas in the Zara Centre behind the Grand Hyatt and Galleria. Films are shown in their original language with Arabic subtitles.

SPECTATOR SPORTS

Football is by far the most popular sport throughout the Holy Land. Two teams from Jerusalem play in Israel's premier league Beitar and

Ha-Poel and matches take place in the new Teddy Stadium

at Malkha in West Ierusalem

Basketball is the next most popular sport. The Jerusalem team Ha-Poel, plays in the Sports Arena near the Teddy Stadium, while the Maccabee Tel Aviv plays at the Yad

Eliahu Arena just off the Avalon highway.

Football is also followed religiously in Jordan. The two main teams in Amman are Wahadat and Faisaly, Games are mostly played at the Jordan International Stadium, in the Shmeisani district

SMIMMING

Almost all the large hotels have outdoor swimming pools: the YMCA in Jerusalem also has an indoor pool. You can also swim all year round at the Jerusalem Swimming Pool. in the German Colony district, south of the centre.

The Red Sea is warm enough for year-round swimming, although most resort hotels also have swimming pools, Swimming in the Mediterranean is fine in summer but it's too cold from around October to April

CHII DREN

For information on Jerusalem for children, see page 150. In northern Tel Aviv, the Ramat Gan Safari Zoo makes a good outing for children. You can drive through and

> observe the wildlife in its natural habitat The Children's Museum in Holon, a short drive from Tel Aviv has lots of fun interactive exhibits Mini Israel which is just off the main highway that runs between Ierusalem and Tel Aviv. has

the Yad Eliahu Arena over 350 miniature models of the Holv

Land's most important landmarks

On the shores of the Dead Sea, just south of Jericho, Attraktsion is a large aquatic amusement park with water slides and splash pools. However, it is only open from April to October.





Tel Aviv's beach, starting to attract swimmers in spring

DIRECTORY

INFORMATION

books@cafe

Mango St, Jebel Amman, Amman, Jordan. Tel (06) 465 0457

CLASSICAL MUSIC

Einav Cultural Centre

71 Ibn Gvirol St, Tel Aviv. **Tel** (03) 521 7763.

Felicia Blumenthal Centre

26 Bialik St, Tel Aviv. **Tel** (03) 620 1185. **www**.fbmc.co.il

King Hussein Cultural Centre

Omar Matar St, El-Muhajareen, Amman. *Tel* (06) 473 9953.

Performing Arts Centre

19 Ha-Melekh Shaul Ave, Tel Aviv.

Tel (03) 692 7777.

Royal Cultural

Al-Malekah Alia St, Shmeisani, Amman. **Tel** (06) 566 1026.

Targ Centre

Ein Kerem, near Jerusalem.

Tel (02) 641 4250.

www.klassi.net/tarq

Tel Aviv Museum

27 Ha-Melekh Shaul Ave, Tel Aviv.

Tel (03) 696 1297.

OPERA

New Israeli Opera

Performing Arts Centre, 19 Ha-Melekh Shaul Ave, Tel Aviv

Tel (03) 692 7777. **www**.israel-opera.co.il

ROCK, JAZZ AND BLUES

Rarhie

52 Kibbutz Gayulot St, Tel Aviv.

Tel (03) 518 8123.

Benchmark

37 Nakhalat Binyamin St,

books@cafe

See Information.

Cafe Henrietta

186 Arlozorov St, Tel Aviv.

Camelot

16 Shalom Aleichem St, Tel Aviv.

Tel (03) 629 8666.

Coffee House

88 Dizengoff St, Tel Aviv.

Green Racoon

186 Ben Yehuda St, Tel Aviv.

Tel (03) 529 8513.

Ha-Rima Club

Basement, 2 Tarsat St, Tel Aviv.

Tel (03) 528 2174.

Mike's Place 86 Herbert Samuel, Tel

Tel (052) 670 965.

BARS AND CLUBS

Betty Ford

48 Nakhalat Binyamin St, Tel Aviv.

Tel (03) 510 0650.

Big Fellow Irish PubAbdoun Circle, Amman.

Abdoun Circle, Amman. **Tel** (06) 593 4766.

Cave Bar

Behind the Visitors' Centre, Petra. **Tel** (03) 215 6266.

Champions

Amman Marriott, Isam el-Ajlouni St, Shmeisani,

Tel (06) 560 7607.

Fifth Dimension

Old Port, Tel Aviv. Tel (052) 242 5891.

Gordon Inn

17 Gordon St, Tel Aviv.

Tel (03) 523 8239. Ha-Hammam

10 Mifraz Shlomo St, Jaffa. **Tel** (03) 681 3261.

Hannah'le

Old Port, Tel Aviv. Tel (03) 488 4884.

Living Room

Mohammed Hussein Heikal St, Amman.

Mike's Place

See Rock, Jazz and Blues.

Nanuchka

28 Lilenblum St, Tel Aviv. **Tel** (03) 516 2254.

DANCE

Jerash Festival

Jerash Festival Office, Amman, Jordan. **Tel** (06) 567 5199. **www**.jerashfestival. com.jo

Royal Cultural Centre

See Classical Music

Suzanne Dellal

5 Yehieli St, Neve Tzedek, Tel Aviv.

Tel (03) 510 5656. **YMCA**

King David St, Jerusalem. *Tel* (02) 569 2692.

THEATRE

Acre Fringe Theatre Festival

Tel (04) 955 2541

Ha-Bima Theatre

Habima Square, Tel Aviv. *Tel* (03) 628 5555. **www**.habima.org.il

Jerash Festival

See Dance.

King Hussein Cultural Centre

See Classical Music.

New Cameri Theatre

30 Leonardo Da Vinci St, Tel Aviv.

Tel (03) 606 0960. www.cameri.co.il

Royal Cultural Centre

See Classical Music.

CINEMA

Century Cinemas

3rd Circle, Jebel Amman, Amman, Jordan. **Tel** (06) 461 3200.

Cinema City

Gilot Junction, Tel Aviv. **Tel** (1-700) 702 25.

Galleria

Abdoun Circle, Amman, Jordan. **Tel** (06) 593 4793.

Rav-Chen 1-5

Opera Towers, 1 Allenby St, Tel Aviv.

Tel Aviv

Cinematheque 2 Sprinzhak St, Tel Aviv. Tel (03) 606 0800

SPECTATOR SPORTS

Jordan International Stadium

Shmeisani, Amman.

Teddy Stadium

Agudat Sport Beitar, Malkha, West Jerusalem. **Tel** (02) 678 8320.

Yad Eliahu Arena

51 Yigal Allon St, Tel Aviv. *Tel* (03) 537 6376.

SWIMMING

Jerusalem Swimming Pool

43 Emek Refaim St. **Tel** (02) 563 2092.

CHILDREN

Attraktsion

Kalia Beach, Dead Sea, Israel.

Tel (02) 994 2391.

Children's Museum

1 Mifratz Shlomo St, Holon, Israel **Tel** (03) 650 3000.

Mini Israel

Kibbutz Nacsho, Latrun, Israel

Tel (08) 922 2444.

Ramat Gan Safari Zoo

Ramat Gan, Tel Aviv. *Tel* (03) 631 3531.

Sporting and Specialist Holidays in the Holy Land

With terrain that runs from reefs rich in marine life to sometimes snow-capped peaks, and from coniferous forests to stony desert, the region offers a wide assortment of outdoor activities. Added to this, Israel is very much an "outdoors" society. As a consequence, the region is criss-crossed with hiking trails and treks, rivers are busy with rafts and canoes, parks offer opportunities for horse riding, and deserts for exploration by camel. All this is primarily for the locals but visitors can enjoy these facilities too.



A clown fish swims by brightly coloured soft corals

DIVING

Experienced divers claim that the Red Sea offers some of the world's best diving. The various scuba diving centres in Eilat. Agaba and. especially. Sinai organize courses for beginners, as well as for more experienced divers who wish to qualify for the various international licences. Most centres hire out all the diving equipment you need (the daily rate is about \$35-50), including, if desired, underwater photographic equipment.

Although the entire Red Sea teems with marine life, some of the richest dive sites are undoubtedly those within the Ras Muhammad National Park (see p243), which is close to Sharm elSheikh at the tip of the Sinai peninsula. Dives in the park must be organized through a dive club.

While it is possible to sort out your own diving arrangements with a local company once you arrive, there are also many international agencies specializing in Red Sea diving holidays.

In Eilat, reputable diving centres include **Aqua Sport**, which organizes daily boat excursions along the Sinai coast to less-dived locations, **Divers' Village** and **Marina Divers**.

In Sinai, some of the better outfits include Inmo and the Nesima Dive Centre in Dahab, and the Camel Dive Club, Emperor Divers, Oonas Dive Centre and Sinai Divers in Shame el-Sheikh. You can visit their websites (see p297) for more information.



A diver enters the Red Sea just off Aqaba in Jordan



Windsurfing between Eilat and Taba in the Gulf of Agaba

For a different kind of diving experience, **Caesarea Diving** at the Caesarea National Park (*see p176*) on Israel's Mediterranean coast offers scuba trips that allow you to explore the submerged ruins of Herod's ancient harbour.

SNORKFILING

Another way of viewing the rich marine life and beauty of the reefs is to snorkel. This has the advantage of being cheap and of not requiring any complicated equipment or specialised training. Dahab and Sharm el-Sheikh in Egypt (see pp.242–3) are the best locations, and each has plenty of snorkel-hire shops. It is also possible to snorkel in Israel at Eilat (see p.205) and in Jordan at Aqaba (see p.235).

WATER SPORTS

The windsurfing is good in the Gulf of Agaba, particularly on the coast between Eilat and the border at Taba: there are plenty of places to rent boards, many of them near the small marina by the Club Med hotel. The region's centre for water sports is Eilat (see p205), with everything from snorkels to jetskis for hire, plus a multitude of other activities, including paragliding and glass-bottomed boats. Israel's Mediterranean coast is more exposed, with dangerous currents, but

there are water sports activities at Tel Aviv and a few other coastal towns, such as Netanya.

In Egypt, all the larger Sinai resorts, including Taba Heights, Dahab and Sharm el-Sheikh offer extensive water sports facilities.

RAFTING AND CANOFING

Possibilities exist for rafting and canoeing on the Jordan River in the Golan Heights (see 181); these activities are supervised by **Abu Kayak** in the Jordan River Park. at Tel Bethsaida.

DESERT HIKING

A large number of specialist organisations lead hikes throughout Israel, A good starting point for finding out about such trips is to visit the Society for the Protection of Nature in Israel (SPNI) Its offices/bookshops in Tel Aviv and Jerusalem carry a wide range of specialized maps and useful publications. The SPNI also runs plenty of hikes itself. Some of the best routes are around Maktesh Ramon (see p204) and Ein Gedi (see p196), and up in the Golan Heights (see p181).

The best hiking in Jordan is, without doubt, in and around Wadi Rum (see p232-4). Here you'll find trails that last anything from a couple of hours to several days, all of which are described in the essential *Treks and Climbs in*



Trekking in one of the canyons of the Judaean Desert

Wadi Rum by Tony Howard. There are numerous guide agencies based in the area; some of the better ones include Bedouin Roads, Rum Trekking, Sunset Camp and Wadi Rum Adventures. There is also some excellent hiking around Petra (see p220–31) and at Wadi Mujib (see p197). For more information on treks and hikes visit the Wild Jordan Centre in Amman.

While not as magnificent as Wadi Rum or Petra, Egypt's Sinai peninsula has an interior that is starkly beautiful and well worth exploring; this can be arranged at most hotels in Nuweiba Dahab or Sharm el-Sheikh. Some of the most rewarding trekking is around the St Catherine's Monastery region (see b246-8). All treks must be done with a Bedouin guide, and this can be arranged through the services of Sheikh Musa, a local Bedouin leader.


CAMEL TREKKING

One of the best ways to explore the vast sandy expanses of Wadi Rum (see p232-4) is on the back of a camel. A wide variety of treks are available, ranging from half-hour explorations to overnight expeditions. It is also possible to arrange longer camel excursions from Wadi Rum - or Petra down to Agaba. These take from three to six nights, depending on the route. For more details contact an agency such as Bait Ali, Bedouin Roads Petra Moon Tourism Sunset Camp or Wadi Rum Adventures (see p297).

In Israel, the Mamshit Camel Ranch, near Dimona on Route 25 between Beersheva and Sodom, offers desert trips on camels. In Egypt's Sinai, camel trekking can also be arranged by most hotels in Nuweiba, Dahab and Sharm el-Sheikh.



Tourists enjoying a camel trek along the rugged shoreline of Egypt's southern Sinai



Horse riders passing the Bab el-Siq Triclinium en route to the entrance at Petra

CHIMBING

Wadi Rum (see p232-4) offers some of the Holy Land's best rock climbing with the ascent of Jebel Rum. high on most climbers' lists. For information on route options see the book Treks & Climbs in Wadi Rum, Jordan by Tony Howard and Di Taylor (easily available in Jordan) or try the website www wadirum net Several guides offer instruction in basic climbing techniques. including Wadi Rum Mountain Guides, which is run by Attavak Aouda, one of Rum's best climbing guides. Experienced climbers should bring their own equipment. Iebel Umm Adaami, near

Jebel Umm Adaami, near the border with Saudi Arabia, is Jordan's highest peak at 1,832 m (or 6,045 ft). It's a fairly easy hike to the summit, plus an hour-long jeep drive each way, and you can stop off at some interesting petroglyphs and lovely scenery en route.

Rope-assisted descents of spectacular gorges in Israel's Judaean Desert are organized by the **Metzoke Dragot Centre**. The same company also offers climbing, hiking, and jeep or truck excursions into the desert.

HORSE RIDING

Stables and riding schools are located throughout Israel, particularly in Upper Galilee, the Golan region and on the coast between Tel Aviv and Haifa. **Vered ha-Gali**l, just north of the Sea of Galilee, is the largest riding school in the country, while the **Haela Ranch** is conveniently close to Jerusalem, up in the hills east of the city.

In Jordan it is possible to explore the desert landscapes of Wadi Rum on horseback. Among the agencies who can organize this are Bait Ali and Rum Horses. It is also possible to ride at Petra, although this is limited to a one km

(half a mile) canter to the site entrance.

In Sinai, several resort hotels offer horse riding by the hour, while in Dahab, Bedouin rent horses on the beach.

GOLE

Israel has precisely two golf courses and, of these, the Caesarea Golf Club is the only one that meets international 18-hole standards. The course, designed in 1961. passes through ancient Roman and Byzantine ruins. In recent years Egypt has sought to market itself as a golfing destination and it has several new courses. Two of these are in Sinai: the Jolie Ville Golf Resort at Sharm el-Sheikh, opened in 1998, and, further north, the Taba Heights Golf Resort with its views across the Red Sea to Saudia Arabia and Jordan, which opened in 2006.

BIRDWATCHING

Israel and Sinai lie on one of the principal bird migration routes between Europe and Africa and so are something of a birdwatcher's paradise. In Israel, interested parties should visit the International Birding and Research Centre, which is in Eilat, near the Arava border crossing with Jordan, a short distance northeast of the town centre.

In Jordan, the Royal Society for the Conservation of Nature organizes birding trips (visit them at the **Wild Jordan Centre** in Amman), typically out to the Azraq Wetland Reserve, which is about 80 km (50 miles) east of Amman. For information on birding in Sinai, and throughout Egypt, see www.birdingegypt.com.

WORKING ON A KIBBUTZ

Not as popular as it once was. Israel's pioneering, socialiststyle kibbutz movement continues to employ young volunteers (who must be aged between 18 and 32) from abroad to carry out manual work. Typical work involves picking fruit out in the fields, working on a factory production line, or being attached to a dining room, kitchen or laundry. The kibbutz will normally expect a minimum commitment of two months, during which time volunteers work for their accommodation, meals and a small personal allowance. plus one day a week holiday. The kibbutz facilities are



Volunteers working on a kibbutz in northern Israel

available to volunteers: these may include such things as a swimming pool or gym.

Volunteers usually apply through a special kibbutz office in their home country. although there is also a kibbutz office in Tel Aviv. through which online applications can be made (see the directory, below).

Hammams are what are known elsewhere as Turkish baths. At one time, every Arab town would have had several such institutions. They were as much social centres as places to get clean. The advent of domestic plumbing has rendered them largely

obsolete but a handful remain. In Amman, Iordan, is the grand Hammam el-Pasha. which has separate areas for men and woman. In Adaba (see p235), the Agaba

Turkish Baths are men only - although women may visit by special appointment, in which instance they get the whole place to themselves.

DIRECTORY

DIVING AND SNORKELLING

Agua Sport

Coral Beach, Filat, Israel, Tel (08) 633 4404. www.agua-sport.com

Caesarea Diving

Caesarea National Park. Israel

Tel (04) 626 5898. www.caesarea-diving. com/enq

Camel Dive Club

Sharm el-Sheikh, Egypt. Tel (069) 360 0700.

www.cameldive.com

Divers' Village Coral Beach, Filat, Israel Tel (08) 637 2268

Emperor Divers

Dahab. Nuweiba and Sharm el-Sheikh, Egypt. Tel (069) 360 1734. www.emperordivers.com

Inmo

Dahab, Egypt. Tel (069) 364 0370. www.inmodivers.de

Marina Divers

Coral Beach, Eilat, Israel, Tel (08) 637 6787. www.marinadivers.co.il

Nesima Dive Centre

Dahab, Egypt.

Tel (069) 364 0320. www.nesima-resort.com

Oonas Dive Centre

Dahab and Sharm el-Sheikh, Fayot, Tel UK (01323) 648 924. www.oonasdivers.com

Sinai Divers

Dahab, Sharm el-Sheikh and Taba, Egypt. Tel (069) 360 0697. www.sinaidivers.com

RAFTING AND CANOFING

Abu Kavak

Jordan River Park, Beth Saida Israel Tel (04) 692 1078.

DESERT HIKING

Redouin Roads

Wadi Rum Jordan Tel (079) 589 9723 www.bedouinroads.com

Rum Trekking

Wadi Rum Jordan Tel (079) 512 7148. www.rumtrekking.com

Sheikh Musa

St Catherine's, Egypt. Tel (010) 641 3575.

Society for the **Protection of Nature** in Israel (SPNI)

13 Heleni ha-Malka Street. West Jerusalem. Tel (02) 624 4605 4 Ha Shfala Street, Tel Aviv. Tel (03) 638 8674. www.teva.org.il

Sunset Camp

Wadi Rum, Jordan. Tel (077) 731 4688. www.mohammedwadi rum 8m com

Wadi Rum Adventures

Wadi Rum, Jordan. Tel (077) 747 2074. www.wadirumadventures. com

Wild Jordan Centre

Amman, Jordan. Tel (06) 461 6523. www.rscn.org.jo

CAMEL TREKKING

Bait Ali

Wadi Rum, Jordan. Tel (079) 554 8133. www.baitali.com

Bedouin Roads See Desert Hiking.

Mamshit Camel Ranch

Mamshit, Western Negev, Tel (08) 655 1054

Petra Moon Tourism

Petra Jordan Tel (03) 215 6665 www.petramoon.com

Sunset Camp

See Desert Hiking.

Wadi Rum Adventures

See Desert Hiking.

CLIMBING

Metzoke Dragot Cantra

Metzoke Dragot. Dead Sea, Israel. Tel (02) 994 4222.

Wadi Rum **Mountain Guides**

Wadi Rum, Jordan, Tel (079) 583 4736. Email attavak@rumquides.

HORSE RIDING

Bait Ali

See Camel Trekking.

Haela Ranch

Nes Harim, Israel. Tel (054) 204 5700. www.haelaranch.com

Rum Horses

Wadi Rum, Jordan. Tel (03) 203 3508. www.desertguides.com

Vered ha-Galil

Korazim, 20 km north of Tiberias, Galilee, Israel. Tel (04) 693 5785. www.veredhagalil.co.il

GOLE

Caesarea Golf Course

Caesarea Israel Tel (04) 610 9600. www.caesarea.co.il

Iolie Ville Golf Resort

Mövennick Resort Sharm el-Sheikh, Egypt. Tel (069) 600 635. www.iolieville-hotels.com

Taba Heights Golf Resort

Taba Heights, Egypt. Tel (069) 358 0073. www.tabaheights.com

BIRDWATCHING

International Birding & Research Centre

Near Arava Crossing, Filat, Israel. Tel (08) 633 5319 www.eilat-birds.org

Wild Jordan Centre

See Desert Hiking.

WORKING ON A KIBBUTZ

Kibbutz Programme Centre

18 Frishmann Street. Tel Aviv. Israel. Tel (03) 524 6154. www.kibbutz.org.il

HAMMAMS

Agaba Turkish Baths

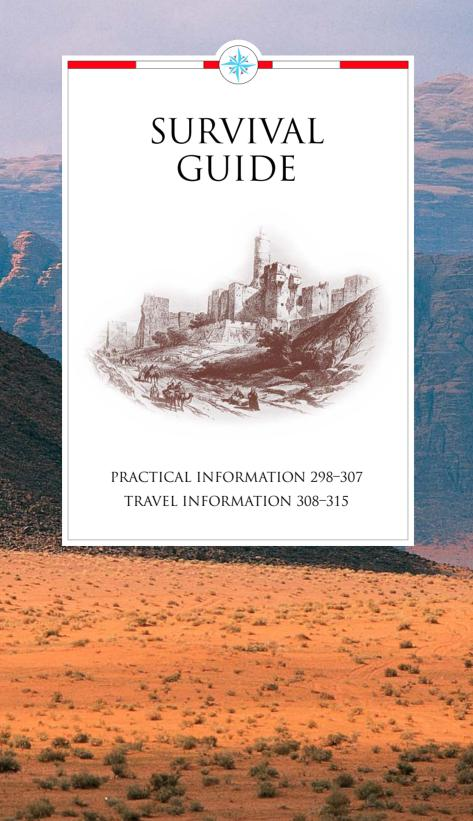
King Hussein Street. Agaba, Jordan, Tel (03) 203 1605.

Hammam el-Pasha

El-Mahmoud Taha Street, Jebel Amman, Amman, Iordan

www.pashaturkishbath.





PRACTICAL INFORMATION

The area covered by this guide is embarking on a trip that involves any not very large but because it

includes the territory of three nations (Israel Iordan and Egypt), as well as the Autonomous Palestinian Territories



getting about from one place to another may not always be straightforward. The political situation in this part of the world changes frequently, and before crossing of borders, you should make

sure that there have been no significant changes to the international agreements between these countries Israel Iordan

and Egypt all have their own tourist organizations, which have offices abroad (see p301 for a directory of contact details for these)

CROSSING BORDERS

Peace agreements of recent vears have made it possible to travel overland between Israel and Egypt, and between Israel and Iordan. There are two commonly used crossings between Jordan and Israel (plus a third less convenient crossing near Beth Shean).

The King Hussein Bridge (also known as the Allenby Bridge) is 16 km (10 miles) east of Iericho. From East Ierusalem (opposite Damascus Gate) you can take a taxi or minibus to the border then once across, pick up transportation on to Amman. There are hefty Israeli exit and Iordanian entry taxes to pay. The crossing is open 8am-noon Sunday-Thursday and 8am-3pm Friday and Saturday, A second border crossing point exists at Wadi Arava 4 km (2 miles) from Eilat and 10 km (6 miles) from Agaba. Its opening hours are the same as the King Hussein Bridge. Again, the most convenient way to cross is to use public transport.

To enter Sinai you can take the ferry or catamaran from Agaba in Jordan to Nuweiba.

Both depart once a day, and vou can get vour Sinai Permit on board. You can also cross overland using public transport from Eilat in Israel to Taba. Allow plenty of time if crossing any of these borders, as there are strict security measures in place and crossing often takes one or two hours

VISAS FOR ISRAEL

You must have a passport that is valid for at least six months to enter Israel, Citizens of European nations, as well as those from North America Australia and New Zealand do not, however, need a visa. Citizens of most Arab Asian African and South American countries do need visas, and must obtain them in advance from an Israeli consulate in their home country. The visa is usually valid for up to a three-month stay, but can be extended. You can also obtain a "volunteer visa" (valid for 6-12 months) that allows you to work temporarily in a kibbutz (see pp294-5).

An Israeli visa in your passport will bar you from entering some Arab countries, notably Syria and Lebanon,

but not Egypt or Jordan. You can avoid this by asking at the airport that the visa be stamped on a separate piece of paper. Other than at the Allenby Bridge crossing, this cannot be done at the land borders.

At present there are checkpoints for visitors crossing the borders between Israel and the Palestinian territories Here Israeli or Palestinian police will ask to see your passport and may carry out security checks.



Entry card for Israel, and visa required to enter Jordan

VISAS FOR JORDAN

Tourists arriving in Jordan must have a passport valid for at least six months, and also a visa. If you are arriving at Queen Alia international airport you can obtain a one-month tourist visa upon arrival. The price of this can vary dramatically depending on your nationality.

If you are entering Jordan by land then you must have already obtained your visa in advance, as the border posts do not issue them (the only exception to this being the Wadi Arava border crossing). Visas can otherwise be issued either by the Jordanian consulate or embassy in your home country, or by those in Tel Aviv or Cairo.



Israeli soldiers checking cars coming from the Palestinian Autonomous Territories

VISAS FOR FGVPT

If you are entering Sinai from Israel, you can obtain a special Sinai Permit that

allows you to stay for up to 14 days; this is obtained at the border and is free. Bear in mind, however, that the Sinai Permit cannot be changed into a full visa. Neither can a full visa for Egypt be obtained at the border. If you plan to visit other parts of Egypt



DUTY-FREE ARTICLES AND CUSTOMS

The duty-free allowance in all three countries is 200 cigarettes or 200 grams of tobacco, a litre of spirits and two bottles of wine. Valuable electrical objects such as computers and video cameras will be entered in passports by customs officers to prevent their resale in the country.

LANGUAGE

English is very much a second language in Israel, where many immigrants do not speak Hebrew. All signs are bilingual and it is rare to meet someone who doesn't understand any English at all. The story is very different in

Palestinian areas and in Jordan, however, but Arabs will make every effort to communicate with foreigners, even if it means resorting to

sign language. In areas frequented by tourists it is easier to find English speakers, although attempts to speak Arabic will always be welcomed. Away from the main tourist circuit it can be much harder to get your message across without some rudimentary grasp of the language.



Israeli road signs

ETIOUETTE

Israeli society, on the whole, is not that different from the West. There are exceptions: in ultra-Orthodox areas such as Jerusalem's Mea Shearim and parts of the Galilee town of Safed, behaviour and dress should definitely err on the side of conservatism. This is also the case in Arab areas both in the Palestinian Autonomous Territories and in Jordan. Arab women usually cover their arms, legs and sometimes their heads in public, and men do not wear shorts. Visitors are not always expected to cover up in the same way, but you must be suitably clothed when visiting certain public places and any of the holy sites (see p300).

Intimate physical contact with a person of the opposite sex in public is also taboo in Arab society; Arabic couples are rarely seen kissing, embracing or even holding hands.



Arab women in customary dress, outside the Dome of the Rock, Jerusalem

DIRECTORY

EMBASSIES AND

In Israel UK Embassv

192 Ha-Yarkon Street, Tel Aviv.

www.britemb.org.il

UK Consulates
19 Nashashibi Street

Sheikh Jarah, East Jerusalem.

US Embassy

71 Ha-Yarkon Street, Tel Aviv. **Tel** (03) 519 7575.

http://telaviv.usembassy.gov

US Consulates

18 Agron Street, West Jerusalem.

17 Nablus Road, East Jerusalem.

Tel (02) 625 3288.

In Jordan UK Embassy

Damascus Street, Abdoun,

Tel (06) 590 9200.

US Embassy

Damascus St, Abdoun, Amman. *Tel* (06) 590 6950.

In Egypt UK Embassy

7 Ahmed Ragheb Street, Garden City, Cairo. **Tel** (02) 794 0852.

US Embassy

5 Latin America Street, Garden City, Cairo. **Tel** (02) 795 7371.

In the UK Egyptian Consulate

2 Lowndes Street, London SW1. **Tel** (020) 7235 9777.

Israeli Embassy

2 Palace Green, London W8. **Tel** (020) 7957 9500.

Jordanian Embassy

6 Upper Phillimore Gardens, London W8.

Tel (020) 7937 3685.

In the US Egyptian Consulate

1110 2nd Avenue, New York. **Tel** (212) 759 7120.

Israeli Embassy

3514 International Drive NW, Washington DC.

Tel (202) 364 5500.

Jordanian Embassy

3504 International Drive NW, Washington DC.

Tel (202) 966 2664.


Tips for Tourists



Israeli tourist

Tourism in Jerusalem and the Holy Land is considerable, given the region's major historical and religious importance, as well as its great natural beauty. As such, most towns are well adapted for visitors, with good public facilities and helpful tourist offices. Major sites are open long hours for much of the week, and also have good

facilities as well as useful educational material. Some sites, however, are well off the beaten track, and difficult to reach using public transport. If visiting desert areas, make sure you arrive early, to avoid the extreme afternoon heat.



Free tourist office brochure

TOURIST INFORMATION

As well as providing useful information in the form of free brochures and maps. Israeli tourist offices are usually able to help with other matters, such as finding accommodation and arranging transport. In smaller towns, or at archaeological sites, the tourist offices are of more limited use, and information is usually confined to the immediate area. The Autonomous Palestinian Territories are also in the process of organizing a network of information bureaux, but for the present, their sole office is in Bethlehem.

In Jordan the only tourist information offices are in the main tourist destinations such as Amman, Petra and Jerash, while in Sinai there are no tourist information offices at all. All three countries have international tourist bureaux, however, which you can use before you leave. The national airline offices can also often help with travel information.

ENTRANCE FEFS

Most of the historic and archaeological sites in Jerusalem and the Holy Land have some kind of admission charge, although some smaller churches and mosques have no fixed fee at all. In these cases a small donation is customary. Prices are generally very reasonable, with most minor sites in Israel charging only a few shekels. Larger places may charge slightly more, with the most expensive site to visit by far being Petra.

In Israel you can purchase a 14–day Green Card for around NIS 120, that gives free access to all sites under the control of the Nature and National Parks Protection Authority. These are mainly natural and more minor archaeological

sites, but if you are planning to spend some time sightseeing in Israel, this may be a good investment.

OPENING HOURS

Because of the many religious holidays (see pp36-9) celebrated in the region (Jewish, Muslim and Christian), opening hours for the many tourist sites and historic monuments can vary greatly. As a general rule, however, sites in Israel are usually open daily, except for Friday, when they keep more restricted hours, and Saturday, when they are closed altogether. Christian



available from tourist sites

sites, other than the churches, are open on Saturdays but closed on Sundays.

In Jordan the main sites (including Petra and Jerash) are open daily, but other, smaller sites, including many of the museums, are closed on Tuesdays. From around October to March (considered the winter season), most sites in the Holy Land close an hour earlier than usual.

WHAT TO WEAR AT SACRED SITES

When visiting holy sites such as churches, synagogues and mosques, it is essential that you dress appropriately. This means that your arms and legs must be fully covered; shorts or short skirts and sleeveless tops are not acceptable. At certain



Visitors removing footwear before entering The Dome of the Rock, Jerusalem

places cloaks are provided to cover up visitors who are deemed to be immodestly dressed. Shoes must be removed before entering a mosque, and at some Jewish holy sites, such as the Western Wall heads must also be covered. In such cases a kippah (skullcap) is provided free of charge.

TIME

The time in Israel, Jordan and Egypt is two hours ahead of Greenwich Mean Time (GMT) and seven hours ahead of Eastern Standard Time (EST). All three countries have daylight saying time which lasts from approximately March to September.

DISABLED VISITORS

Israel is very aware of the needs of disabled visitors, and many hotels and modern museums are adapted for disabled use. MILBAT is a useful advisory centre on such matters, while JDC-Israel is also able to advise on suitable hotel accommodation and site accessibility. The Yad Sarah

Organization lends out wheelchairs and other useful aids free of charge.

Iordan and Sinai make no real provision for the disabled and as

most sites are surrounded by rough terrain, visiting these areas can be very problematic.



Student ISIC identity card

STUDENT INFORMATION

In Israel, the presentation of a recognized student card. such as an International Student Identity Card (ISIC). will get the holder a ten per cent discount on bus fares as well as discounts on most museum and site admissions. The Israel Student Tourist Association (ISSTA) can arrange cheap flights and accommodation, and provide information on student discounts, as well as arranging its own package holidays. There are no student discounts offered in Jordan, but Egypt offers a 50 per cent concession on most site admissions.

wcs

Public toilets are easily found throughout Israel. and are of the standard type

found in the West. In Jordan they are much less common and a lot more rudimentary, but still usually clean, as Sign for public toilets they are tended by caretakers. In Sinai

public toilets do not exist at all. It is always wise to have a supply of paper with you, as

DIRECTORY

this is often not provided. All paper should be disposed of using the bins provided, and not put down the toilet, as the local plumbing cannot cope.

FLECTRICAL ADAPTORS

The electric current in Israel, Jordan and Sinai is 220V. Plugs in Israel are round-pronged and threepinned whereas in Iordan and Sinai they are roundpronged and two-pinned. Adaptors should be bought prior to departure.



Two-pin plug adaptor for use in Jordan and Sinai

CONVERSION CHART

Imperial to Metric

- 1 inch = 2.54 centimetres
- 1 foot = 30 centimetres
- 1 mile = 1.6 kilometres
- 1 ounce = 28 grams
- 1 pound = 454 grams
- 1 pint = 0.6 litres
- 1 gallon = 4.6 litres

Metric to Imperial

- 1 centimetre = 0.4 inches
- 1 metre = 3 feet, 3 inches
- 1 kilometre = 0.6 miles
- 1 gram = 0.04 ounces 1 kilogram = 2.2 pounds
- 1 litre = 1.8 pints

TOURIST INFORMATION

Israel Ministry of Tourism

www.goisrael.com

In the UK:

180 Oxford Street. London W1N 0EL Tel (020) 7299 1111.

In the IIC.

800 Second Avenue,

New York 10017. Tel (212) 499 5660

Jordan Tourist Board

PO Box 830688,

Amman 11183, Jordan.

www.seejordan.org

In the UK:

32 Brook St. London W1.

Tel (020) 7878 6333

In the US:

535 Fifth Ave, New York.

Tel (212) 949 0060.

Egyptian Tourist Authority

Misr Travel Tower, Abbassia Sq, Cairo, Egypt. Tel (02) 285 4509

http://touregypt.net/ tourism/

In the UK:

170 Piccadilly, London W1. Tel (020) 7493 5282.

In the US:

Suite 1706, 630 Fifth Avenue, New York, Tel (212) 332 2570.

Palestinian Authority

Tel (02) 274 8484. www.pna.gov.ps

DISABLED VISITORS

MIIRAT

Sheba Medical Centre,

Tel ha-Shomer. Ramat Gan, Tel Aviv, Israel.

Tel (03) 530 3739. www.milbat.org.il

JDC-Israel www.idc.ora

Yad Sarah Organization

124 Herzl Blvd, Jerusalem. Tel *6444

STUDENT INFORMATION

Ιςςτα

31 Ha-Neviim St. Jerusalem. Tel (02) 621 3600.

Security and Health

Israel and the Middle East suffer from a bad press when it comes to security. However, despite the occasional alarming headline, Israel and its neighbouring territories of Jordan and Sinai are perfectly safe for tourists. Visitors rarely encounter crime, and there are next to no hazards in the form of dangerous animals, or endemic diseases. Political unrest does from time result in acts of terrorism or rioting, but this hardly ever affects visitors. With the present ongoing attempts to reach peace between Israel and the Palestinians, even these infrequent incidents of violence may, hopefully, soon be a thing of the past.



Israeli Defence Force soldiers at Damascus Gate

service in the Israeli Defence Force (IDF) as soon as they reach the age of 18. The term of service is three years for men and two years for women. Men serve for an additional 30 days a year until

perform military

the age of 35. Consequently, you will see armed soldiers around all the time, particularly at bus stations, as they are usually on the way to or from their bases

LAW AND ORDER

Israel, Jordan and Sinai all have special tourist police to deal with any complaints or problems visitors may encounter. These police mostly speak English, and are posted at most major sites and at tourist resorts. They wear identifying armbands. The Jordanians have a special form of tourist police, active in the Wadi Rum area, known as the Desert Patrol. These officials are easily identified by their smart khaki uniforms. their distinctive red-and-white checked headdress and by the fact that they often ride camels.

Normal Israeli police wear navy blue uniforms and peaked caps. Also part of the police force are the border guards, who wear a military style uniform and a green beret. They operate mainly in the Israeli-controlled areas of the West Bank. The Palestinians also have their own security forces, who come in a multitude of guises.

Visitors will notice a preponderance of military personnel on the streets in Jerusalem and Israel. Every citizen must

PERSONAL SAFETY

On arrival at Ben Gurion Airport, you will almost immediately experience just how tight security is in Israel. During your stay, you may be subject to security checks on



A member of the Desert Patrol, Wadi Rum, Jordan

entering hotels, restaurants. bars, cinemas and shopping complexes, so it is wise always to carry some identification. preferably your passport But as far as the visitor is concerned, terrorism is not a major worry. Tourists have never been the target of terrorists and most attacks have occurred well away from all tourist sites. Naturally, you have to be alert when in the streets, and also keep an eve on the local news. Among the "sensitive" areas are East Jerusalem and West Bank towns such as Hebron and Ramallah In times of unrest vou should definitely give such places a wide berth. Should you be unlucký enough to encounter a noliceman disturbance in the streets, move away from the scene quickly, and make it completely clear that

vou are a foreign tourist. Stories of theft, mugging and other similar opportunistic crimes are rare in the Holv Land, Crime is not the problem here that it is in many other parts of the world. As a rule. all areas are considered safe for visitors, unless the visitor is an unaccompanied woman. Lone females are frequently subjected to unwanted verbal pestering and harrassment from local males, both Israeli and Arab. This problem is particularly acute in Jerusalem's Old City and its surrounding areas, such as the Mount of Olives and Mount Zion. Incidences of rape have even been reported, and so our advice to women must be that they should not walk alone in unpeopled areas or in the Old City after dark.

PERSONAL PROPERTY

On the whole Israelis and Arabs are very honest people. Arabs, especially, will go to great lengths to return lost property. If you lose anything it is always worth going to the last place the item was seen, or going to the tourist police. On occasion. unpleasant experiences do happen. To minimize the risk of this do not leave valuable objects inside a car or in full view in your hotel room. Leave your valuables in the hotel safe or at the reception desk. The fact that credit cards are accepted almost everywhere is a good reason not to carry a lot of cash with vou. In case of theft, remember to make a report to the police and to ask for a copy of the report, which you will then have to present to your insurance company when you make your claim.

Security considerations mean that you should not leave luggage or packages unattended (especially in airports and bus stations). as they might cause alarm or trigger a reaction on the part of the security forces.

HEALTH PRECAUTIONS

Medical care in Jerusalem and the Holy Land is costly. making it inadvisable to travel without some form of medical insurance. The policy should at least cover the cost of a flight home.

No specific vaccinations are legally required before entering Israel, Jordan or Sinai, but doctors may Pharmacy advise inoculation sign in Israel against hepatitis A (spread through contaminated food or water), hepatitis B, tetanus and also typhoid.

There are no particular endemic diseases in the Middle East, but the hot climate necessitates that you take certain precautions, at least until you are used to the change in diet. It is advisable to drink mineral water (which is sold everywhere) and not use ice in your drinks. Avoid raw vegetables or food that has obviously been left standing for

some time since

it was cooked, and

peel fruit. Continually



A small pharmacy in Jerusalem

drinking large quantities of liquids is essential: the lack of humidity in the air causes rapid dehydration, even though vou may not be aware of it. Other than this, the most frequent problems are intestinal A change of diet often upsets the stomach. It is recommended that you should always carry diarrhoea pills. If the upset continues then consult a doctor or pharmacist for more powerful medication.

Mosquitoes can sometimes be a nuisance but there is

no threat of malaria Bring repellent lotion or spray from vour own country although, if you forget, it is easy to find in any pharmacy. If you go diving in the Red Sea, you need to be careful of sharp corals and be aware of which species of fish are poisonous and are to be avoided.

PHARMACIES

Good pharmacies are easy to find throughout both Israel



Magen David

Adom ambulance

still advisable to travel with vour own supplies and keep a note of the product and its composition so that, if worst comes to worst a pharmacist will be able to find a local equivalent. In Israel, the Ierusalem Post lists the names and addresses of pharmacies that stay open late and during Shabbat and holidays.

MEDICAL TREATMENT

In an emergency in Israel, you can call 101 to request an ambulance or to ask about the nearest casualty department. Alternatively, contact the local branch of the Magen David Adom (Israel's equivalent of the Red Cross), or call its countrywide toll-free number.

In Jordan, if you need a doctor, call into a pharmacy and ask for a recommendation or call your embassy. In Sinai most large hotels have a resident doctor. For divers, there is a special Hyperbaric Medical Centre in Sharm el-Sheikh equipped with a recompression chamber.

DIRFCTORY

EMERGENCY

NUMBERS

In Israel Ambulance

Tel 101

Private Ambulances (Natali):

Tol 1 700 700 190

Police and General Enquiries

Tel 100.

Directory Assistance

Tal 1/1/

In Jordan Ambulance

Tel 193 Police

Tol 101

Local Directory Assistance Tel 131.

In Sinai

Ambulance

Hyperbaric Medical Centre Tel (069) 366 0922/3 (24 hr).

Police Tel 122. Tourist Police

Tel 126.

Banking and Currency



hank logo

Exchanging and obtaining money pose no problems in Israel and the Holy Land. Cash and traveller's cheques can be exchanged at banks, exchange offices and in many hotels. Credit cards are widely accepted and can be used to obtain funds. The only issues to be aware of are the greatly

varying levels of commission charged on transactions, and the limited opening hours of banks.

Automatic currency

exchange machine

BANKS

Banks in Israel, Jordan and Sinai will exchange all major European currencies, but the most welcome currency of all is the US dollar. ATMs (automatic cash dispensers) linked into international banking networks, such as Cirrus or Plus, are widespread in

Israel You will find them in the fovers of most banks. These machines are less common in Jordan and Sinai, and found only in Amman, Petra and Sharm el-Sheikh Some banks in Israel also have automatic currency exchange machines, which are accessible 24 hours a day. The drawback is that these machines usually charge a high

transaction fee combined with a very poor rate of exchange.

Jerusalem's banking district is centred on Zion Square, at the bottom of Ben Yehuda Street in the New City. Banks are generally open from 8:30am to 12:30pm, reopening for another hour or two from around 4pm (but not on Wednesdays). They are shut on Fridays and Saturdays. In



ATM machine at an Israeli bank

Jordan and Sinai banking hours are similar to Israel, except that they are closed only on Fridays.

EXCHANGE OFFICES

The banks often charge a considerable commission on currency exchanges; one way to avoid this is to use an

official exchange office such as **Change Spot**. These places charge no commission. They also tend to be open much longer hours than the banks (from 9am to 9pm in some cases). Such exchange offices in Jerusalem can be found mainly on Jaffa Road and Ben Yehuda Street. There are also several small Arab exchange

offices just inside Jaffa and Damascus gates in the Old City.

In Jordan, central Amman is full of small exchange offices, but there are not so many outside the capital. You can use one of the big hotels, but beware of the commission they may charge.

TRAVELLER'S CHEQUES AND CREDIT CARDS

Traveller's cheques can be exchanged at banks but commission is charged per cheque. Better to cash them at exchange offices, where no commission is charged at all.

Major credit cards, such as VISA, Master Card, Diners Club and American Express are widely accepted throughout Israel, Jordan and Sinai in shops, restaurants and hotels. If you have your PIN number you can draw cash from ATMs.



Official money exchange office

CURRENCY

Israel's national currency is the new Israeli shekel (NIS). referred to simply as the shekel. It is also the currency in the Palestinian Autonomous Territories, although there are plans to introduce a Palestinian national currency in the near future. Jordan has dinars (JD), while the currency in Sinai is the Egyptian pound (LE). These currencies are only valid in their home countries. so, for example, you cannot spend excess Israeli shekels in Iordan, Exchange rates between the three tend to be very bad. This means, for example, that it is wise to use up all your shekels before leaving Israel and then to exchange dollars for dinars or pounds on arriving in Jordan or Egypt.

DIRECTORY

EXCHANGE OFFICES

Change Spot

5 Nordau Street, Haifa *Tel* (04) 864 4111.
2 Ben Yehuda St, Jerusalem. *Tel* (02) 624 0011.
4 Salomon St, Jerusalem. *Tel* (02) 624 2166.
32 Jerusalem St, Safed. *Tel* (04) 682 2777.
13 Ben Yehuda St, Tel Aviv. *Tel* (03) 510 0573.
140 Dizengoff St, Tel Aviv. *Tel* (03) 524 3393.

Money Net

84 Paulus VI St, Nazareth. **Tel** (06) 655 2540.

Israeli Banknotes

Israeli banknotes come in four different denominations: 200, 100, 50 and 20 NIS. The most recent series of notes is in the style of the 20- and 100-shekel notes shown here



One hundred shekels (100 NIS)

Israeli Coins

The shekel is divided into 100 agorot. There are coins to the value of 10, 5 and 1 shekels, as well as 50 and 10 agorot.











Ten shekels

Five shekels

One shekel

Fifty agorot

Ten agorot

Jordanian Currency

The Iordanian dinar is divided into 1.000 fils and, confusingly, also 100 piastres (100 fils therefore equals 10 piastres). Notes come in denominations of 20, 10, 5, 1 and 1/2 dinars. Coins exist to the value of 500, 250, 100, 50, 25, 10 and 5 fils, and 10, 5 and 2½ piastres.



5 dinars



1/2 dinar





5 piastres

Egyptian Currency

The currency in Egypt is the Egyptian pound (abbreviated to LE). The pound is divided into 100 piastres. Notes come in denominations of LE 200, 100, 50, 20, 10, 5, 1 and 50 and 25 piastres. Coins exist to the value of 50, 20, 10 and 5 piastres.



Twenty Egyptian pounds (LE 20)



Five Egyptian pounds (LE 5)

Communications



Israeli post office logo

Israel's postal service is generally efficient but letters to Europe and North America can still take a week or more to arrive. This however is quicker than the

Jordanian or Egyptian postal systems, which are highly unpredictable. Calling overseas is very straightforward from Israel, and it is similarly easy to call overseas in Sinai but telephone communications from Jordan are considerably more complicated, and expensive.

PUBLIC TELEPHONES IN ISRAEL

Israel's public telephones are almost all operated by the national phone company. Bezek. They take prepaid phonecards, which are sold at post offices, shops and lottery kiosks. They are available in denominations of 20 units (13 NIS) 50 units (29 NIS) or 120 units (60 NIS). Calls made from 10pm to 1am and all day Saturday and Sunday are 25 per cent cheaper than the standard rate Calls made between 1am and 8am are 50 per cent cheaper. To dial abroad using Bezek, the international access code is 014

Bezek competes for custom with other telephone companies, including Golden Lines (012 to dial abroad) and Barak (013 to dial abroad). These rival services are often cheaper than Bezek, although it does depend on the country you are calling. You can also make discounted calls from Solan Telecom, whose offices are found throughout Israel.



An Israeli lottery kiosk, where phonecards can also be bought



Visitors can rent mobile phones on arrival at Ben Gurion Airport, Rental rates start at about US\$1 per day. Israel's mobile network does not have reciprocal roaming arrangements with many countries. Anyone who plans to take their mobile with them should check with their home service whether it can be used in Israel.

PUBLIC TELEPHONES IN THE PALESTINIAN **TERRITORIES**

In the west bank and Gaza Strip, the Palestinians have their own telephone network with their own phonecards. These Palestinian phonecards can be purchased in Arab post offices and some shops. They cannot, at present, be used in Israeli phones.

PUBLIC TELEPHONES IN JORDAN AND SINAL

Iordan's telephone network is creaky but it is in the process of being upgraded. International calls can be made from public cardphones. for which the cards are purchased from nearby shops. However, phonecards for international calls only come in the denomination of ID 15. A better option is to use one of the many unofficial telephone bureaus, where you write the number you want on a piece of paper and the desk clerk makes the call. These calls are charged by the minute and, with a great many offices competing for custom, rates are reasonable.

The Egyptian telephone network in Sinai also uses phonecards. These come in denominations of LE 15 20 or 30 and they can be bought at post offices.

POSTAL SERVICES

Using Israeli post offices is a very straightforward procedure. The exception is if you are sending parcels or bulky items: this entails a series of security inspections. When it comes to posting letters, the vellow post boxes are for local correspondence and the red are for the rest of country and abroad. Post offices are open in the mornings and evenings, and are shut in the

middle of the day. the afternoons and Tuesday. Postal rates vary according to the type of post and its weight, but a standard airmail letter to Europe or the US costs the equivalent of half a USdollar.

The Palestinian Authority also has its own postal service, and issues its own stamps, but it is not as efficient as the Israeli service.

A letter posted in Jordan can take anything up to two weeks to reach Europe and a month to the US. It can help to speed things up if you post



Red Israeli post box





lordanian stampe









Egyptian stamps

vour letters at a five-star hotel or a main post office, rather than a post box on the street. Post offices are closed Friday

NEWSPAPERS, RADIO AND TV

English-language readers are well catered for in Israel. The leading English-language publication is the daily Jerusalem Post (no Saturday edition) This is worth picking up on Fridays for its exten-JERUSALEM TIMES

sive cultural

entertainment

supplements and Local English-language press

listings. The weekly Ierusalem Times is a Palestinian publication, which is usually available only in East Ierusalem and Arab areas of the Old City. In Jordan, look out for the Jordan Times, published daily except for Fridays. Foreign newpapers

and magazines, such as The Times. The Washington Post and Newsweek, are widely available and are usually just one or two days old

Israeli TV has two state channels, both of which show a large number of subtitled English-language programmes. Most hotels also offer satellite channels such as BBC. Sky News and CNN. In Jordan. Channel 2 devotes a lot of screen time to US programmes and has English-language news nightly at 10pm. Most hotels have satellite TV

Israel Radio broadcasts news in English each weekday evening at 6:16pm.

INTERNET CAFES

Despite being an extremely computer literate society, there are few internet cafés in Israel This is possibly because most Israeli families have internet access of their own at home. There are only a few internet cafés in Jerusalem, and a handful dotted around the country. Jordan

has an excellent internet venue books@cafe_located in central Amman There are further internet cafés in Iordan at Wadi Musa (Petra).

Madaba and Agaba, In Sinai the internet is

available at many hotels and there is an internet cafe near the Favrouz Hilton in Sharm el-Sheikh. Internet services are also offered at various shops in Dahab. Online time is usually charged by the half hour.



Newspaper seller in Tiberias, Israel

DIRECTORY

TELEPHONE PREFIXES IN ISRAFI

Country code: 972 Jerusalem: 02

Tal Aviv: 03

Haifa and the northern coast: 04 Galilee and the Golan Heights: 04 Negev and the Dead Sea: 08 Coast south of Tel Aviv: 08 Coast north of Tel Aviv: 09

TELEPHONE PREFIXES IN THE PAI ESTINIAN TERRITORIES

Country code: 972 Bethlehem, Jericho: 02 Ramallah: 02

TELEPHONE PREFIXES IN IORDAN

Country code: 962 Amman: 06 lerash: 04 Kerak, Petra, Agaba: 03

TELEPHONE PREFIXES IN FGYPT

Country code: 20 Sharm el-Sheikh: 069

INTERNET CAFÉS IN ISRAFI

Cafe Net

232 Jaffa Street Tel (02) 537 9192

Strudel Internet Café

11 Monbaz St. Jerusalem. Tel (02) 623 2101.

Netcafé

9 Heleni ha-Malka St, Jerusalem. Tel (02) 624 6327

Private Link

78 Ben Yehuda Street, Tel Aviv. Tel (03) 529 9889.

INTERNET CAFES IN JORDAN

books@cafe

Mango St, Jebel Amman, Amman. Tel (06) 465 0457.

Let's Go Internet Café

Off El-Yarmouk St. Madaba.

TRAVEL INFORMATION


he easiest way to get to Jerusalem and the Holy Land is to fly direct. Jerusalem is served by Ben Gurion Airport,

is to fly direct. Jerusalem is served by Ben Gurion Airport, and there are also international airports at Eilat, Amman in Jordan and Sharm el-Sheikh in Sinai. There are frequent flights to Ben Gurion and, being a busy tourist destination, it is possible to get chean

The logo of leading Israeli

deals, especially if you are prepared to travel with a smaller, lesserknown airline, or take

advantage of a charter package. There are no direct sailings to Israel from mainland Europe; the only sea route is from Athens via Cyprus. Travelling overland is an arduous business as all European trains terminate at Istanbul.



Arrival hall of Terminal 3 at Ben Gurion, Israel's main international airport

FLYING TO ISRAEL

The Israeli national airline is **El Al**. It has direct flights to Ben Gurion Airport from most major European cities, as well as from New York, Los Angeles, Chicago, Miami, Baltimore and Orlando in the United States. Ben Gurion is also served by a great many foreign airlines, including Air France, Alitalia, British Airways, Lufthansa and Swissair, and American Airlines, Delta, Tower Air and TWA.

Fares are seasonal. The high season is during the Jewish and Christian holiday periods, in particular Passover, Easter and Rosh ha-Shanah (see pp36–9). At such times fares are at a premium and it can often be hard to find seats.

It is always worth looking into flights to Eilat's Ovda airport. This largely caters for charter traffic, and it is on these flights that the cheapest fares are to be found. The drawbacks are that there are often restrictions on the dates you may travel and you have

to make your own way up to Jerusalem and back, a bus journey of between four and five hours each way.

BEN GURION AIRPORT

Named after the first prime minister of Israel, Ben Gurion Airport lies southeast of Tel Aviv, just off the road to Jerusalem. All international flights arrive at and depart from the ultra-modern Terminal 3, which opened in 2004. Services at the airport include duty-free shops, a telecommunications office, foreign currency exchange offices, car-hire outlets and tourist information and hotel



El Al aeroplane on the runway at Ben Gurion airport

reservation desks. There is a domestic terminal for flights to Eilat; Jerusalem and Tel Aviv both have small city airports for internal flights.

Ben Gurion reputedly has the tightest security of any airport in the world. The time taken to inspect every item of baggage means that passengers must check in three hours before departure. However, anyone flying with El Al can check in luggage the day before at special offices in Jerusalem, Tel Aviv and Haifa. Those who do this need only turn up at the airport an hour and a quarter before departure.

GETTING TO AND FROM BEN GURION AIRPORT

Ben Gurion Airport is at Lod, about 22 km (14 miles) from Tel Aviv and some 45 km (28 miles) from Jerusalem. Private taxis take about 45 minutes to Jerusalem, or vou can take a shared taxi, or sherut (see p310), which is much cheaper. These leave from just outside the arrivals hall. They do not set off until they are full, but it is rare to have to wait more than 10 or 15 minutes. The sheruts run through the night and will drop passengers anywhere in the city.

Egged buses Nos. 945 and 947 depart every half hour from around 5:30am until 9pm for Jerusalem's Central Bus Station on Jaffa Road. While this is the cheapest method of getting from the airport into the city, the bus station is more than a kilometre from the centre of the New City, and most people will then have to catch a further bus or taxi on to their hotel. The buses do not run on Shabbat – sundown Friday to sundown Saturdav.

To get to the airport from Jerusalem, book a taxi the day before departure. Most hotels can usually organize this or call the number for licensed taxis at Ben Gurion Airport.

FLYING TO JORDAN AND SINAI

Jordan's principal airport, and the home base for the national carrier Royal Jordanian Airlines, is Queen Alia International. Royal Jordanian has direct services between Amman and most major European capitals. It also flies, via Amsterdam, to New York and Chicago.

Other major carriers flying into Amman include Air France, Alitalia, British Airways and KLM. There are no non-stop flights from the US – instead you have to fly via a European hub. There is a second airport, known as Marka, about 5 km (3 miles) east of central Amman, but this handles only short-hop flights to Israel and Egypt.



Compact Queen Alia International Airport, Jordan's main air transport hub

There is also a further airport about 10 km (6 miles) north of Aqaba, but it receives few international flights.

Flights to Amman are not cheap. In general, it is much more economical to fly into Ben Gurion or Eilat in Israel and take a bus across the border. The airport at Sharm el-Sheikh in Sinai lies about 17 km (11 miles) north of town. It is served by Air Sinai and Egypt Air, but these are not direct flights; they involve a change of plane in Cairo.

GETTING TO AND FROM

Queen Alia Airport is about 30 km (19 miles) south of Amman. Comfortable Airport Express buses depart hourly between 7:15am and 9:15pm for Downtown from just outside the arrivals terminal. Other buses head for the northern parts of town. Be sure to check the destination before boarding. Baggage is charged extra. Alternatively, you can catch a private taxi, but bear in mind that the

official going rate is some 15 times the fare on the bus.

FLIGHTS WITHIN THE HOLY LAND

Within Israel domestic flights are operated by Arkia. In Jerusalem these flights use Atarot Airport, 7 km (4 miles) north of the city centre. They connect to Tel Aviv (Sde Dov Airport), Eilat and Haifa. With distances in Israel being so short, it only makes sense to fly internally to or from Eilat.

El Al and Royal Jordanian both fly between Ben Gurion and Amman, while El Al and Air Sinai connect Ben Gurion with Sharm el-Sheikh and Cairo. Fares are not cheap, but you can, of course, save a lot of time by flying.

DIRECTORY

AIRPORTS

Ben Gurion Tel (03) 975 5555.

www.iaa.gov.il

Eilat (Ovda)
Tel (08) 638 4848.

Queen Alia International

Tel (06) 445 2000.

www.jcaa.gov.jo/Airports/ queen_alia.htm

NATIONAL AIRLINES

Arkia

42 Agripas St, Jerusalem. *Tel* (02) 621 8444.

11 Frishman St, Tel Aviv. **Tel** (03) 690 2222. **www**.arkia.co.il

El Al

12 Hillel St, Jerusalem. **Tel** (02) 677 0200.

32 Ben Yehuda St, Tel Aviv. *Tel* (03) 526 1222.

Tel (08) 632 6504.

Amman. **Tel** (06) 562 2526.

Cairo. *Tel* (20-2) 736 1795. www.elal.co.il

Royal Jordanian

Airlines Seventh Circle, Amman. Tel (06) 560 7300.

OTHER AIRLINES

Air France

Tel Aviv. **Tel** (03) 755 5050.

www.ria.com.io

Amman. **Tel** (06) 566 6055.

www.airfrance.com

Alitalia

Tel Aviv. **Tel** (03) 796 0700. Amman. **Tel** (06) 463 6038.

www.alitalia.com American Airlines

Tel Aviv. **Tel** (03) 795 2122. **www** aa com

British Airwavs

Amman

Jerusalem. **Tel** (02) 828 8654.

Tel Aviv. **Tel** (03) 510 1581.

Tel (06) 582 8801. **www**.britishairways.com

Delta Air Lines

Tel Aviv.

Tel (03) 681 4000.

www.delta.com

KLM

Amman. **Tel** (06) 465 5267.

Tel Aviv.

Tel (03) 611 2727. www.klm.com

Lufthansa

Tel Aviv. **Tel** (03) 513 5353. **www**.lufthansa.com

Swissair

Tel Aviv. **Tel** (03) 714 8666. **www**.swiss.com

AIRPORT TAXIS

Ben Gurion Airport Tel (02) 971 1103.

Getting Around Jerusalem



Street sign

Most of Jerusalem's major historical and religious sites are concentrated in the Old City, which has to be explored on foot, as it is almost a completely vehicle-free zone. Elsewhere, the city bus network functions efficiently and will get visitors to more or less everywhere they

might want to go. This is just as well, as taxis tend to be prohibitively expensive for frequent use. The one time when visitors might have to resort to taxis is on Shabbat, when public transport stops running from sundown on Friday to sundown on Saturday.

JERUSALEM ON FOOT

The old city is very much a pedestrian zone. Its narrow streets and alleys do not allow for vehicles. This makes it a wonderful area to explore. Flat-soled footwear is essential, as many of the ancient streets are either cobbled or unevenly paved. There are some areas of the New City that are also easy and rewarding to get around on foot, notably

Yemin Moshe and Nakhalat Shiva, but elsewhere wide roads and aggressive traffic can make walking very unpleasant.

Finding your
way around poses White Israeli taxi
little problem as street
signs are in at least two
languages (either Hebrew and
English). In the Old City, they
are in the scripts of all three.

White Israeli taxi
will of
is not
insist to
not, you
fare, v

TAXIS

It is easy to find a taxi in Jerusalem. You can either book one by phone, hail one on the street, or find one at an official rank. Restaurant and hotel staff will always phone a cab for you.

Taxis are white if they are Israeli and yellow if they are Arab. There is little difference between them. Occasionally an Israeli driver may refuse to drive to an address in Arab East Jerusalem, while an Arab driver may balk at venturing into parts of West Jerusalem. Arab or Israeli, Jerusalem taxi drivers have a bad, but

reputation for overcharging. Although the taxis have modern meters (which can print out a receipt on request), drivers are not in the habit

verv well-deserved.

of using them. They will often claim that the meter is not working. You should insist that it is used. If it is not, you will pay a variable fare, which will be dependent on your haggling skills, but which will almost certainly be substantially more than the meter would have indicated. Note also that taxi fares are officially higher between 9:30pm and 5:30am.



Taxi rank on Omar ibn al-Khattab Square inside Jaffa Gate, the Old City



Israeli shared taxi, or sherut



Vellow Palestinian tavi

SHARED TAXIS

One slightly unusual means of transport in Jerusalem (and throughout the Holy Land region) is the shared taxi Known to the Israelis as a sherut and to the Arabs as a "service" (pronounced "servees") shared taxis are a cross between a bus and a taxi. They operate fixed routes like a bus, but they run far more frequently and like a taxi, they can be hailed on the street. At the start of the route drivers wait until every seat is taken before setting off. Points of origin and final destinations are displayed in the front window (although in the case of "services". this will be in Arabic only). There are no set stops; passengers indicate to the driver when they wish to be let off. Fares are a little more expensive than the equivalent bus ride but much cheaper than a taxi.

Israeli shared taxis are often white vans, while the Arabs favour large sedans, usually Mercedes or Peugeots.

BUSES

Jerusalem's city bus system is run by Egged, the national carrier, which claims to be the world's largest bus company after Greyhound in the United States. Tickets are bought from the driver on boarding. The fare is the same for all destinations – the equivalent of just over one US dollar.

Buses are identified only by a number displayed in the front window, and destinations are not usually written. Major bus routes include: bus No. 1 from **Egged Central Bus Station** to Jaffa Gate and on to Mount Zion and the Western Wall bus station in the Old



Jerusalem's Central Bus Station

City's Jewish Quarter; bus No. 20, which runs between Jaffa Gate and Yad Vashem, passing along Jaffa Road; and bus No. 27, which runs between the Hadassah Hospital, along Jaffa Road past the central bus station, terminating at Nablus Road Bus Station in East Jerusalem near Damascus Gate.

Most buses run between about 5:30am and midnight. There are no night buses and no services on Shabbat.

East Jerusalem is served by Arab-run buses, which are not nearly so efficient as their Israeli counterparts. It is unlikely that many visitors to the city will find it necessary to use these buses.

THE NO. 99 BUS

One of the best things the first-time visitor to Jerusalem can do is to take a ride on the No. 99 bus. This bus follows a circular route that in just under two hours takes in most of the important sites outside the Old City. It departs four times per day from Egged Central Bus Station on

Jaffa Road: 9am, 11am, 1:30pm and 3:45pm (the last bus does not run on Friday, and there are no buses on Saturday). Tickets can be bought on the bus, but it is wise to book in advance as it is often full. Bookings can be made at Central Bus Station, or at the city tourist information office

A ticket is valid for a whole day and you can hop on and off wherever you like. It is also possible to get a twoday ticket. A guided tour is available on a personal listening device available in eight languages.

USEFUL INFORMATION

Egged Central Bus Station

Tel *2800 (information on all public bus routes, including No. 99).

El-Ittihad Taxis

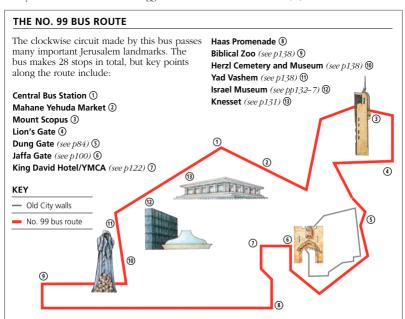
East Jerusalem. **Tel** (02) 628 4641.

Ha-Palmakh Taxis

20 Shay Agnon Ave. **Tel** (02) 679 2333.

Rehavia Taxis

3 Agron St. **Tel** (02) 625 4444.



Public Transport in the Holy Land

By far the best and most popular way of getting around Israel and the Holy Land is by bus. Every town and city has a bus station, and inter-urban services tend to be frequent and very affordable. In comparison, rail networks in this part of the world are extremely limited: Israel has just two lines, and Jordan one, which is of little use, running, as it does, north to Damascus. There are no railways at all in Sinai. Sea transport is limited to just one route, across the Red Sea between Jordan and Sinai.



Long-distance Egged buses parked

LONG-DISTANCE BUSES

Nearly all long-distance bus routes in Israel are operated by the Egged company. This virtual monopoly at least has the advantage of making bus travel straightforward and simple. Except to the Dead Sea region, services are frequent. For example buses depart from Jerusalem to Tel Aviv every 15 minutes. to Haifa every 45 minutes. and to Tiberias every hour. There is rarely any need to book in advance; you can simply turn up at the city bus station and get a ticket for the next service out. The only time that you might need to book in advance is if you are travelling to Ein Gedi, Masada or Eilat, as there are only about four buses a day that head in this direction.

Given the small size of the country, journeys are never very long (the longest one is from Jerusalem to Eilat, which lasts around five hours). Egged buses are comfortable and air-conditioned, with plenty of space in the baggage holds.

There are passes for an unlimited number of journeys, which are valid for one or more weeks. These are called Israbus cards. For information on these passes and reduced

fares for students, contact the bus stations or **Egged Tours**, which has sales offices in all major towns and cities.

The one drawback to Israeli buses is that there are no services on Shabbat (Sabbath). This means that you should not plan to travel any time from late Friday afternoon to early evening Saturday. There are no buses either on Jewish holidays (see pp36–9). This can prove highly disruptive for any visitors caught unawares.

TRANSPORT IN THE PALESTINIAN TERRITORIES

With the constant new developments in the administrative situation, public transport in the Palestinian territories is forever changing. In general, there are two options: Arab buses or shared taxis (see p310). Arab buses depart from two stations in East Jerusalem, one on Nablus Road (mainly for city services), the other on Suleyman Street, opposite the Old City walls. From one of these two, visitors can catch

services for West Bank Palestinian towns such as Bethlehem, Hebron, Jericho and Ramallah.

Arab shared taxis depart from a parking lot just outside the walls opposite Damascus Gate. They serve all the same destinations as the buses, but they are faster and depart far more frequently.

In general Arab buses do not go to Israeli towns, and vice versa. It is possible to catch an Israeli Egged bus to Bethlehem, but it drops you off on the highway outside town necessitating a 20-minute walk into the centre.



A modern, long-distance Egged bus

TRAVELLING BY TRAIN

Israel's very limited railway system comprises just two lines: one from Tel Aviv to Jerusalem and a second from Tel Aviv to Nahariya. The latter runs up the northern Mediterranean coast to near the border with Lebanon. Although the line serves several important destinations, including Haifa and Acre, the drawback is that there are few services each day and on Jewish holidays trains are very crowded.



The line up the north coast of Israel, slow but scenic



Bright yellow taxis amid the busy traffic of central Amman

Stations also tend to be some distance from the town centre, often requiring a taxi ride to reach them.

The other line, between Jerusalem and Tel Aviv (following on to Haifa), was upgraded in 2005 and it passes through some particularly lovely scenery. However, the train is much slower than the bus – allow an extra 40 minutes. There are 6–10 trains per day.

TRANSPORT IN IORDAN

There are several national bus companies in Jordan. The main one is JETT, which runs blue-and-white air-conditioned buses between Amman and Agaba, the King Hussein (Allenby) Bridge and Petra. Booking your seat in advance is advisable. The JETT bus station in Amman is on King Hussein Road. Ten minutes walk downhill on King Hussein is the Abdali bus station. which is where all the other Jordanian bus companies depart from for routes north and west, including services to Ajlun, Jerash and the King Hussein Bridge. All non-JETT buses to the south (including services to Kerak. Petra and Agaba) leave from the Wahdat station, some 5 km (3 miles) south of the city centre.

The one destination that is hard to reach from Amman is the Dead Sea. There are no scheduled bus services. The only way to get here is by minibus or shared taxi.

Shared taxis are common in Jordan and far more frequent and convenient than buses. A shared taxi ride from Amman to Aqaba takes about five hours and one from Amman to Petra about three

The only regular rail service in Jordan is the three times a week train up to Damascus. It runs on the Hejaz Railway, built at the turn of the 20th century by the Turks but more famous for being repeatedly blown up by Lawrence of Arabia and his Arab fighters (see p233). The trip takes about nine hours but you must have a visa in advance to enter Svria.

To get about in Amman there are city buses, but the destination is indicated only in Arabic. Taxi drivers tend to be honest and use the meter, making this an acceptable way of getting around. Only late in the evening or for longer journeys (such as to and from the airport) will you have to agree upon the price beforehand.

TRANSPORT IN SINAI

The resorts of the east coast of the Sinai peninsula are served by the buses of Egypt's East Delta Bus Company. Services are not particularly frequent with no more than about half a dozen buses a day. All of these buses are either coming from or heading to Cairo (which is between seven and nine hours away). Only one or two of these buses pass by St Catherine's Monastery, so you need to check timetables carefully.

A very informal shared taxi service also operates in Sinai, but it can take time for the cars to fill up and the drivers can be alarmingly reckless.

RED SEA FERRIES

Agaba in Jordan and Nuweiba in Sinai are linked by a ferry and a catamaran Both of these make one sailing each way, once a day. The ferry which also carries cars takes three hours, while the catamaran completes the trip in around one hour Booking in advance is not necessary unless you are travelling with a car. It is possible for passengers to obtain a Sinai Permit (see p299) on board both vessels - this allows you to stay in the region for up to 14 days.

DIRECTORY

BUS INFORMATION IN ISRAFI

Eilat Bus Station

Ha-Temarim St. **Tel** (08) 636 5120

Haifa Rus Station

Ha-Mifratz and Hof Ha-Karmel Stations

Tel (04) 847 3555.

Jerusalem Bus Station

224 Jaffa Rd. **Tel** (02) 530 4704.

Tel Aviv Bus Station

Levinsky St. **Tel** (03) 694 8888.

Eaged Tours

Central Bus Station, Eilat. Tel (08) 636 5123. 4 Nordau St, Haifa. Tel (04) 862 3131. 59 Benhuda St, Tel Aviv. Tel (03) 527 1222. Egged Information Tel *2800

BUS INFORMATION IN AMMAN

JETT Bus Station

www.egged.co.il

King Hussein Rd. **Tel** (06) 566 4146.

TRAIN STATION

Tel Aviv Central Train Station

Arlosoroff St. **Tel** (03) 577 4000.

Travelling Around by Car

יריחו ار بح JERICHO

Road sign in three languages

With well-maintained roads, light traffic away from the big cities and Israel's coastal highway short distances between towns and some enchanting scenery, the Holy Land should be a pleasure to drive around.

The one black spot is other road users. Both Israelis. and Arabs can be reckless behind the wheel, and road fatalities are high. While this should not put you off driving, you do need to be cautious. On the positive side again. Israel is full of small places of beauty and interest, located well off any bus route, and having a car at your disposal can really open up the country.

CAR HIRE

Most major international car hire companies are represented in Israel, Most have offices (or counters) at Ben Gurion Airport, in Tel



Sign for a car rental company

Aviv and in Jerusalem For the sake of convenience. it is better to use one that has a representative at the airport.

To rent a car, you must have a full, clean driving licence (an international driving licence is not necessary). Cars are rented only to those over 21 years old, although some companies require that you be 23. Prices vary dramatically and it is recommended that you shop around before settling on a deal. Local companies, such as Eldan, frequently offer the best rates. Be aware that rental charges are usually quoted exclusive of insurance and collision waivers

Note that it is not allowed to take cars hired in Israel over into Jordan or Sinai.

Car hire is not very popular in Iordan and Sinai because there are so few roads to explore. It also works out as very expensive when compared with getting around by other forms of transport, such as the bus or hiring a taxi for a day or two.

Petrol stations in Jordan, Sinai and even certain parts of Israel, particularly the Negev Petrol station in Israel

and Dead Sea areas, are few and far between. You are strongly advised to fill up vour tank before setting off on any long journeys.

THE RULES OF THE ROAD

Driving in Israel is on the right-hand side of the road. At unmarked junctions drivers give way to traffic on the right, and overtaking is done on the left. The speed limit in towns is 50 km/h (30 mph) and 90 km/h (55 mph) on out-of-town roads. On some motorways the speed limit is 100 km/h (60 mph). Seat belts must be worn. Children under 15 must sit in the back and children under four must be restrained in a suitable child's seat.

ROAD SIGNS IN ISRAEL

Although there is a lack of cautionary and warning signs on Israel's roads, all places of interest are well indicated. Signs are in both Hebrew and English (and sometimes in Arabic too). A problem arises, however, with the lack of consistency in the



transliteration of place names from Hebrew and Arabic into English. You could be following directions for Beersheba one minute and for Be'er Sheva the next. These are. of course, the same place. In this book we have tried to present place names as you will see them spelled on Israeli road signs but local inconsistencies mean that this is not always the case.





School sign



Two-way sign

Right-hand bend





Tourist site sign Parking sign

DRIVING IN THE PALESTINIAN TERRITORIES

Cars in Israel and the Palestinian Autonomous Territories have licence plates of different colours. Israeli cars have yellow plates, while Palestinian cars' plates are blue or green. It is inadvisable to drive a car with yellow, Israeli plates into Palestinian areas, particularly frequent troublespots such as Hebron and Ramallah. Cars hired in Israel are usually not insured for the Palestinian Territories. Conversely, driving a car with Palestinian plates in Israel will make you the object of a great deal of unwelcome attention from the security forces.

DRIVING IN JORDAN

While driving is on the right, Jordanians seem to consider most other road rules open to interpretation. Overtaking takes place on both sides of the road and right of way goes to he or she



Typically heavy traffic on the seafront promenade in Tel Aviv

who hesitates least. Roads are often in a poor state of repair. Many are badly surfaced, and road markings are often absent.

Speed limits are generally 100 km/h (60 mph) on open roads and 40 km/h (25 mph) in built-up areas. Care is needed on desert roads, where drifting sand can put the car into a spin if hit at speed.

Direction signs are frequently positioned right at the junction, offering no advance warning and making it all too easy to drive past your turn-off.

DRIVING IN SINAI

There are very few roads in Sinai, so routes to drive are limited. They do, however, pass through some stunning scenery. Traffic is light but what traffic there is, is mainly composed of buses and large shared taxis; these generally travel at high speed, paying

little heed to other road users. Car drivers must constantly be on the lookout and be prepared to take evasive action.

Other than on recognized trails, off-road driving is not encouraged as it can damage the fragile desert environment. Several such trails begin in the region of Nuweiba (see p242).

DRIVING IN CITIES

Traffic in and around Tel Aviv and, to a lesser extent, Jerusalem is nightmarish. You should aim to avoid rush hour, which is roughly 7–9am and 4–6pm. That said, it is not unknown to encounter traffic jams in Tel Aviv at 1am.

HITCH-HIKING

Known in Israel as *tremping*, hitch-hiking used to be a common way of getting about the country. It was particularly

DIRECTORY

popular with soldiers heading home or returning from leave. But recently hitch-hiking has become increasingly unsafe. Women soldiers are now banned from hitching and we recommend visitors do not hitch-hike either.

CYCLING

Parts of Israel are excellent places for cycle touring. The best regions are Galilee and the Golan Heights, where the scenery is at its most varied and the altitude serves to moderate the extreme summer temperatures. Even so, from June to August it is best to plan to cycle only in the mornings, to avoid the afternoon heat.

In Tiberias, it is possible to hire bicycles by the day to explore the shores of the Sea of Galilee (see pp182–4). In Jerusalem you can rent bicycles by the day from **Walk Ways**, who will deliver to your hotel. For general cycling advice and to enquire about joining organized rides, enthusiasts could also try contacting the **Jerusalem Cycle Club**.



Cycling in Jaffa

CAR HIRE IN

Autoeurope

Tel Aviv. **Tel** (03) 524 4244.

www.autoeurope.co.il

Avanti

www.avanti.co.il

Avis

Tel *2722 or 1-700-700-222. www.avis.co.il

Budget

Tel *2200 or 1-700-70-41-41. **www**.budget.co.il

Eldan

Tel 1-700-700-740. www.eldan.co.il

Europcar

www.europcar.com

•••••.caropcar.cor

Hertz

Ben Gurion Airport. **Tel** (03) 975 4505.

lerusalem

Tel (02) 623 1351.

www.hertz.co.il

Pery

Tel Aviv. **Tel** (03) 688 1111 **www**.pery.net

CAR HIRE IN JORDAN & SINAI

Avis

Amman. **Tel** (06) 569 9420/30.

www.avis.com.jo

EuroDollar Amman.

Tel (06) 569 3399. **www**.eurodollar-jo.com

Europcar

Amman. **Tel** (06) 445 2012. **www**.europcar.jo

....

Sharm el-Sheikh/Cairo.

www.hertzegypt.com. Amman.

www.hertz.com.jo

Oscar Car Rental

Amman. **Tel** (06) 553 5635.

www.1stjordan.net/oscar

Rent a Reliable Car Amman.

Tel (06) 592 9676. **www**.reliable.com.io

CYCLING

Tzubike

Tel (02) 534 7667. www.tzubike.co.il

General Index

Page numbers in **bold** refer to main ontrioc

Aaron's Tomb (Petra) 231 Abakonowicz, Magdalena Negev 136 Abbasid dynasty 47 Abd el-Malik Calinh 71 72 Abdoun Mall (Amman) 285

Abdullah King of Jordan 52 Amman 212

assassination 54 King Abdullah Mosque (Amman)

Abimelech 203 Abraham 19, 21

Beersheva 203

Dome of the Rock (Jerusalem) 73 in Islam 47, 71

and Judaism 22 Machpelah cave 20, 203

Sacrifice of Isaac 20

tomb of 203

Absalom's Tomb (Jerusalem) 115 Abu Galum Nature Reserve 242

Abu Ghosh 129. 139

Abu Kayak (Beth Saida) 295

Acre see Akko

Acre Fringe Theatre Festival 291 Adam 94

Chapel of 94 Admission fees 300

Adventure activities Wadi Rum 234

Aelia Capitolina 43

Agam, Yaako 170 Agas and Tamar (Tel Aviv) 285

Agrippas Street (Jerusalem) 145 Ahaya Factory (Dead Sea) 285

Ain Khudra 242 Air France 309

Air travel 308-9

Airports

Ben Gurion Airport (Lod) 308-9 Ovda Airport (Eilat) 309

Queen Alia International Airport (Amman) 309

Ailun 210

hotels 262

Akko (Acre) 10, 165, 178-9

Crusades 49 festivals 38

map 179 restaurants 275

Alcohol 270-71

Alexander II, Tsar 247

Alexander III, Tsar

Church of St Mary Magdalene (Jerusalem) 110, 113 Alexander the Great 42, 185

Alexander Hospice (Jerusalem) 98

Street-by-Street map 91 Alitalia 309

Allenby, General 52, 102

Allenby Bridge 298 Alligators

Hammat Gader Alligator Farm 183

Alphabet 41 Ambulances 303

American Airlines 309

American Colony Hotel (Jerusalem) 127 146-7

Amman 11 209 212-14

airport 309

buses 313

history 42 hotels 262-3

map 212-13

restaurants 279-80 transport 313

Amman beach 197 Ammonites 212

Anne. St

St Anne's Church (Jerusalem) 67 St George's Monastery 190

tomb of 114 Anti-Semitism 51

Antigonus 192

Antiochus IV Epiphanes, King 42

Antiques, buying 148-9, 283

Antonia Fortress (Jerusalem) 44, 64 Antony, Mark 44, 190

Anhdal Ali 99

Apple Core (Claes Oldenburg) 132, 136

Agaba 235, 238

hotels 263 restaurants 280

Agaba, Gulf of Eilat 205

Nuweiba 242

Agaba Turkish Baths 295

Agua Sport (Eilat) 295 Aquariums

Agaba 235 Arab buses 312

Arab-Israeli wars 54-5

Arab Legion 67

Arab Women's Union 193

Arabic language 299 Arabs

history 47-55

Nabataeans 227 Arafat, Yasser 55

Archaeological Museum (Amman)

Archaeological Museum (Aqaba)

Archaeological Museum (Kerak)

215 Archaeological Museum (Tel Aviv)

Street-by-Street map 174 Archaeological Park (Madaba) 216

Archaeological sites (general) entrance fees 300

Archaeological sites (individual) Amman 212-13

Archaeological Sites (cont)

Agaba 235

Beth Shean 185 Caesarea 176

Herodion 192

Israelite Tower (Jerusalem) 83

Jerash 210-11 Jericho 190-91

Jerusalem Archaeological Park

Masada 200-201 Megiddo 180

Ovdat 202 Petra 220-31

Tel Beersheva 203

Tsipori 181 Umm Oais 210

Archipenko, Alexander

Woman Combine Her Hair 132 Architecture

Byzantine basilicas 25 Iewish Ouarter 83

mosques 27

Dotro 225

svnagogues 23

Tel Aviv's Bauhaus architecture 10. **171**

Ari Synagogue 82

Ariel Centre for Jerusalem in the First Temple Period (Jerusalem)

Ark of the Covenant 21

Abu Ghosh 139

Second Temple (Jerusalem) 45 synagogues 23

Arkia 309

Armageddon 180

Armenian Church of Our Lady of the Spasm (Jerusalem) 31 Armenian Holocaust Day 36

Armenian Ouarter (Jerusalem) see Christian and Armenian Ouarters

Armenian Tavern (Jerusalem) 151 Armenians

Armenian church 25, 107 Armenians in Jerusalem 107

ceramics 286 Christmas 39

Church of the Nativity (Bethlehem) 194

Mardigian Museum (Jerusalem)

Monastery of St Nicholas (Jaffa) 175

St James's Cathedral 106

Celebrated Visitors: Artists 33

Jewish Art of the Diaspora 135

Art-L Jazz (Jerusalem) 151 Artists' Ouarter (Iaffa)

Street-by-Street map 175 Artists' Quarter (Safed) 181

Ascension 37, 110, 111, 112

Ashdod 217

Ashkelon	Barood (Jerusalem) 151	Beth Shean (cont)
festivals 36	Bars 289, 291	hotels 258
Ashkenazi Jews 23	Jerusalem 150, 151	restaurants 275
Hurva Synagogue (Jerusalem) 80	Bartos, A 136	Bethesda, Pool of 67
Old Yishuv Court Museum	Basil, St 248	Bethlehem 189, 192–5
(Jerusalem) 82–3	Bat Galim 177	Christmas 39
Ashraf el-Ghouri 242	Batei Makhase Square (Jerusalem)	Church of the Nativity 192, 194–5
Ashrafiyya Madrasa (Jerusalem) 71	82	Madaba Mosaic Map 216
Assyrians 42, 115	Street-by-Street map 78 Bauhaus	map 193 restaurants 278
ATMs (automatic cash dispensers) 304	Tel Aviv's Bauhaus architecture	Sites of the New Testament 28
Attraktsion (Kalia Beach) 291	10, 171	Bethphage 111
Augustus Caesar 176	Bauhaus Center (Tel Aviv) 170, 285	Betty Ford (Tel Aviv) 291
Austrian Hospice (Jerusalem)	Baybars, Emir 49	Bialik, Haim Nahman
Street-by-Street map 62	Dome of the Chain (Jerusalem)	Bialik House (Tel Aviv) 172
Autoeurope 315	71	Bible 24
Autumn in Jerusalem 38	Hebron 203	Old Testament as History 21
Avdat see Ovdat	Nebi Musa 191	Old Testament Sites in the Holy
Avis 315	Nimrud Castle 181	Land 20–21
Ayla 235	St Stephen's Gate (Jerusalem) 67	Sites of the New Testament 28-9
Ayyubid dynasty 48, 50	Beach Festival 37	Torah 22
Azrieli Center (Tel Aviv) 285	Beaches	Bible Lands Museum (Jerusalem)
D	Aqaba 235	130–31
В	Carmel Beach 177	Biblical Zoo (Jerusalem) 138
Baal 21	Dahab 242–3	Bicycles 315
Elijah and the Prophets of Baal 21	Dead Sea 197	Big Fellow Irish Pub (Amman) 291
Bab el-Hadid Street (Jerusalem)	Ein Gedi 197	Bilalik Streek (Tel Aviv) 172
Street-by-Street map 63 Bab el-Siq Triclinium (Petra) 222	Gai Beach Water Park (Tiberias) 184	Birds
Babylonian captivity 42	Naama Bay 243	birdwatching 35 , 294 , 295 International Birding & Research
Bagrat, King of Georgia 130	Tel Aviv 169	Centre (Eilat) 295
Baha'i Temple and Gardens (Haifa)	Beachfront Promenade (Tel Aviv)	International Birdwatching
177	169	Centre (Eilat) 205
Bahaulla 177	Beauvoir, Simone de 121	Bloomfield Gardens (Jerusalem)
Baidun & Son (Jerusalem) 149	Bedouin 18	119
Bait Ali (Wadi Rum) 295	Bedouin of the Sinai Peninsula	Street-by-Street map 121
Baldwin I, King of Jerusalem 100,	249	Bloomfield Science Museum
215	Beersheva 203	(Jerusalem) 151
Baldwin II, King of Jerusalem 210,	Wadi Rum 17, 232, 234	Blue Bandana (Tel Aviv) 285
215	Bedouin Roads (Wadi Rum) 295	Blue Desert 249
Balfour Declaration (1917) 52	Beers 270	Blues music 288–9 , 291
Banias 181	Beersheva 203	Boats
Banknotes 305	Madaba Mosaic Map 217	Red Sea ferries 313
Banks 304	Begin, Menachem 53, 122	Bonifacio da Ragusa 95
Baptism Yardenet Baptism Site 182	Beit Alfa see Beth Alpha Beit el-Bawasi (Amman) 285	Book shops
Bar-Kokhba, Simon	Beit Shean see Beth Shean	Jerusalem 149 Books@cafe (Amman) 291, 307
Herodion 192	Bellow, Saul 33, 121	Bookshop at the American Colony
Second Jewish War 43	Belvoir Castle 49, 184	Hotel (Jerusalem) 149
Barbie (Tel Aviv) 291	Ben Gurion, David 53	Boombamela Festival (Ashkelon) 36
Barclays Bank (Jerusalem) 144	declares Israel's independence	Border crossings 298
Bargaining 283	173	Borowski, Elie 130
Barka Khan	Ben Gurion Airport (Lod) 308-9	Bourdelle, Émile Antoine 136
tomb of 66	Ben Nahman, Moses (Nahmanides)	Braque, Georges 170
Barluzzi, Antonio	81	British Airways 309
Church of All Nations (Jerusalem)	Ben Yehuda 125	Broad Wall (Jerusalem) 80
114	Ben Yehuda Street (Jerusalem) 123,	Street-by-Street map 79
Church of the Visitation (Ein	144	Broken Pediment Tomb (Petra) 231
Kerem) 139	Ben Zakkai Synagogue (Jerusalem)	Budget (car hire) 315
Dominus Flevit Chapel	59, 82	Bukharan Quarter (Jerusalem) 125
(Jerusalem) 113	Benchmark (Tel Aviv) 291	Burckhardt, Johann Ludwig 32, 223
Italian Hospital (Jerusalem) 125	Beth Alpha (Beit Alfa) 185	discovers Petra 51, 220, 223
Monastery of the Flagellation	hotels 258	Burning Bush 246, 248
(Jerusalem) 64	Beth Shean 42, 185	Burnt House (Jerusalem) 84

Cathedral of the Holy Trinity

(Jerusalem) 124, 145

Buses	Cathedrals (cont)	Christ (cont)
to Ben Gurion Airport 308–9	St George's Cathedral (Jerusalem)	Christ's Tomb 95
in Jerusalem 310–11	126 , 147	Church of the Holy Sepulchre
in Jordan 313	St James's Cathedral (Jerusalem)	(Jerusalem) 92–5
long-distance buses 312, 313	106, 107	Church of the Nativity
No. 99 Bus (Jerusalem) 311	Catherine, Mount see Mount	(Bethlehem) 192, 194–5
in Palestinian territories 312	Catherine	Church of the Primacy of Peter
in Sinai 313	Catherine, St 247	(Tabkha) 184
Byzantine Empire 46–7	Mount Catherine 249	Dominus Flevit Chapel
see also Roman Empire	St Catherine's Monastery 246 Cave Bar (Petra) 291	(Jerusalem) 113 Garden of Gethsemane 114
C	Caves Gar (Petra) 291	Garden for Geussellane 114 Garden Tomb (Jerusalem) 146
Caesarea 43, 166, 176	Cave of Gethsemane (Jerusalem)	Hall of the Last Supper
hotels 259	110, 114–15	(Jerusalem) 117
map 176	Elijah's Cave (Mount Carmel)	Jericho 190
restaurants 275	177	in Jerusalem 29
Caesarea Diving 295	Flour Cave (Sodom) 202	Monastery of the Flagellation
Caesarea Golf Course 295	Hebron 203	(Jerusalem) 64
Caesarea Museum (Caesarea) 176	Qumran 196	Monastery of the Temptation
Caesarea National Park 176	Solomon's Quarries (Jerusalem)	(Jericho) 191
Cafe Henrietta (Tel Aviv) 291	126	Mount of Olives (Jerusalem)
Cafés, internet 307	Cellar Bar (Jerusalem) 151	110–11
Caiaphas 44	Cemeteries	Nazareth 180
Calvary 30	Mount of Olives 111	St Peter in Gallicantu 116
see also Golgotha	Valley of Jehoshaphat (Jerusalem)	Sea of Galilee 182
Camel Dive Club (Sharm el-Sheikh)	115	Sermon on the Mount 184
295	Central Carmel 177	Sites of the New Testament 28-
Camelot (Tel Aviv) 291	Central Souk (Jerusalem) 66	Tabkha 184
Camels	Central Synagogue (Jerusalem) 82	Umm Qais 210
South Sinai Camel Festival 37	Century Cinemas (Amman) 291	Via Dolorosa (Jerusalem) 30-31
trekking 234, 293, 295	Ceramics	62, 64–5
Camp David agreement (1979) 54,	Palestinian Pottery (Jerusalem) 146	Christian and Armenian Quarters
55, 237	shops 149, 284, 285	(Jerusalem) 89-107
Camping 255	What to Buy in Jerusalem and	area map 89
Wadi Rum 234	the Holy Land 286	Armenians in Jerusalem 107
Cana 28	Cézanne, Paul 134, 170	Church of the Holy Sepulchre
Canaanite civilization 41, 135	Chabad (Jerusalem) 149	92–7
Canoeing 293, 295	Chagall, Marc 33	Citadel 102–5
Capernaum 184	Hadassah Hospital Synagogue	hotels 256
Caravaggio	(Ein Kerem) 139	Street-by-Street map 90-91
St Jerome Writing 195	Israel Museum (Jerusalem) 134	Christian hospices and guest
Cardo (Jerusalem) 80	Knesset (Jerusalem) 131	houses 253, 255
Street-by-Street map 78	Mishkenot Shaananim	Christian Information Centre 255
Cardo (Petra) 229	(Jerusalem) 121	Christian Quarter Road (Jerusalem
Carmel, Mount see Mount Carmel	The Rabbi 133	99
Carmel Beach 177	Chain of the Generations Centre	Street-by-Street map 90
Carmel Forest	(Jerusalem) 85	Christianity 24–5
hotels 259	Chain Street (Jerusalem) 66	Crusades 48–9
Carmel Market (Tel Aviv) 172	Chalcedon, Council of (AD 451) 100	Eastern Christianity and the
Carmelite Monastery (Mount	Chamber of the Holocaust	Patriarchates 100
Carmel) 177	(Jerusalem) 117	first Christian churches 46
Carmine Façade (Petra) 231	Champions (Amman) 291	pilgrims 32
Cars 314–15	Change Point 304	Yardenet Baptism Site 182
car hire (rental) 314	Change Spot 304	Christmas 38, 39
Royal Automobile Museum	Chatagoriand Emperor 98	Church of the Beatitudes (Tabkha
(Amman) 214	Chateaubriand, François René de 33	167, 184
Castles	Children	Church of the Holy Sepulchre
Belvoir Castle 184	Children	(Jerusalem) 10, 58, 89, 92–7
Kerak 215	entertainment 150 , 151, 290 , 291	Chapel of Adam 94
Nimrud Castle 181 Shobak 215	Children's Museum (Holon) 291	Chapels of St Helena and the Inventio Crucis 95
Shodak 215 Cathedrals	Christ 17, 24–5 , 43 Abu Ghosh 139	Christ's Tomb 95
CHERCH HID	u 0110011 1 <i>)</i> /	Carrioto Torrio 7)

Bethlehem 192

Capernaum 184

Crusades 48-9

destruction of 47

Crucadore (cont)

Clock Tower (Tol Aviv)

Churchae (cont)

Climbing 294, 295

Ethiopian Monastery 95 Street-by-Street map 174 Church of All Nations (Jerusalem) floorplan 92-3 Clothoc Church of the Holy Sepulchre Golgotha 94 etiquette 200 Holy Fire 93 visiting sacred sites 300-301 (Januarlam) 02 Rotunda and Syrian Chapel 95 Clubs 289 291 Church of the Nativity Coast and Galilee 10. 165-85 (Bethlehem) 194 195 Status Ouo 94 Akko 178-9 Kerak 215 Street-by-Street man 91 Via Dolorosa 30 Exploring the Coast and Galilee Markete 65 Visitors' Checklist 93 166.7 Mosque of the Ascension Church of the Multiplication of the hotele 258, 61 (Jerusalem) 112 Loaves and the Fishes (Tabkha) Old Iaffa: Street-by-Street map St Anne's Church (Jerusalem) 67 St Mary of the Germans 17/-5 Church of the Nativity (Bethlehem) restaurants 275_8 (Jerusalem) 84 162 192 194_5 Sea of Galilee 182-3 Currency 304-5 Church of the Primacy of Peter Tel Aviv 168_73 Currency exchange 304 (Tabkha) 184 see also Sea of Galilee Customs allowances 299 Coffee 270 Churches (general) 25 Cycling 315 dress code 300-301 Coffee House (Tel Aviv) 201 Cyril of Alexandria 126 Coins 305 Cyrus the Great, King of Persia 42 Churches in Jerusalem Church of the Agony see Church Coloured Canyon 242 of All Nations Communications 306-7 Dahah 242-3 Church of All Nations 110. 114 Constantine the Great, Emperor 46 Church of the Dormition 116-17. Christ's Tomb 95 hotele 26/ Church of the Holy Sepulchre roctaurante 281 Church of the Paternoster 109, (Ierusalem) 92 Dahr el-Amr. Emir 178 111 112 Church of the Nativity Dalrymple, William 32 Church of St John the Baptist 90, (Bethlehem) 194 Damascus Gate (Jerusalem) 66-7, 143 146 Church of the Paternoster Church of St Mary Magdalene 59, (Jerusalem) 112 Dana conversion to Christianity 25 110 113 hotels 263 Ethiopian Church 125, 145 Constantine Monomachus, Emperor Dana International 19 Lutheran Church of the 92 Dance 289, 291 Redeemer 91 08 Consulates 200 Jerusalem 151 Convent of the Sisters of Zion Russian Church of the Ascension Danziger, Yitzhak 135 (Jerusalem) 64 Darat el-Funun (Amman) 214 St Alexander's Church 98 Street-by-Street map 63 David, King of Israel 41, 104 Conversion chart 301 Bethlehem 192 St Anne's Church 67 Coral Island 205, 242 City of David (Jerusalem) 115 St George's Cathedral 126 Coral Reefs of the Red Sea 240-41 defeats Goliath 21 St Mark's Church 101 Coral World Underwater St Mary of the Germans 84 Fin Gedi 196 St Peter in Gallicantu 116 Observatory (Eilat) 205 King David's Tomb (Jerusalem) see also Cathedrals; Church of the Cosmetics shops 284, 285 106. 117 Holy Sepulchre Cotton Merchants' Gate (Jerusalem) Mount Zion 116 David (Verrochio) 104 Churchill, Winston 122 Cinema 290, 291 Cotton Merchants' Market David Street (Jerusalem) Film Festival (Jerusalem) 37 (Jerusalem) 65 Street-by-Street map 90 Haifa International Film Festival 38 Craft shops (Madaba) 285 Davidka (Jerusalem) 145 in Jerusalem 150, 151 Crafts Davidson Center (Jerusalem) 86 Cinema City (Tel Aviv) 291 What to Buy in Jerusalem and Day of Judgment 115 Citadel (Akko) 179 the Holy Land 286-7 Dead Sea and the Negev Desert 11, Citadel (Amman) 212 Crater 34, 187-205 Citadel (Jerusalem) 58, 102-5, 143 Makhtesh Ramon 204 Bethlehem 192-5 Church of the Nativity City of David (Jerusalem) 115 Credit cards 304 in hotels 252 (Bethlehem) 194-5 City Hall (Tel Aviv) 170 in restaurants 266 City Tower (Jerusalem) 285 Dead Sea 197-9 City walls (Jerusalem) in shops 282 Ein Gedi 196 Crime 302-3 Exploring the Dead Sea and the A 60-minute walk around the old Crimean War (1854) 51 city walls 142-3 Negev Desert 188-9 Clement VI, Pope 50 Crossing borders 298 hotels 261-2, 263 Madaba Mosaic Map 217 Cleopatra 190 Crusaders 47, 48-9 Clermont, Council of (1095) 48 Abu Ghosh 139 map 197 Climate 7-9 Akko 178-9 Masada 200-201

Belvoir Castle 184

restaurants 278-9

Druze 18

Dead Sea and Negev Desert (cont) Dung Gate (Jerusalem) 84, 143 Elkan, Benno 131 Sodom 202 Duty-free articles 299 Embassies 299 Dood Son Banarama 107 Emergencies 303 F Dead Sea Scrolls 137 Emmane 130 discovery of 53 Easter 36 Emperor Divers (Sharm el-Sheikh) Israel Museum (Jerusalem) 132 Holv Fire 93 205 Eastern Christianity and the Entertainment 288-91 Oumran 106 Patriarchates 100 Shrine of the Book (Jerusalem) Jerusalem 150-51 **136** 137 Ecce Homo Arch (Jerusalem) 64 Entrance fees 300 Decapolis 42, 185, 210 Street-by-Street map 63 Ephron 203 Degania 183 Via Dolorosa 31 Fretz Israel Museum (Tel Aviv) 168 Degas, Edgar 170 Egeria 32, 215 Essenes 137 196 Ethiopian Church (Jerusalem) 125, Deir Yassin 53 Egged Central Bus Station Delilah 21 (Jerusalem) 311 145 Ethiopian Monastery (Jerusalem) Delta Air Lines 309 Egged Tours 313 Department stores 283 93. 95 Egypt Desert hiking 293, 295 Via Dolorosa 30 border crossings 298 Desert Patrol 302 currency 305 Etiquette 299 Etzel Museum 1947-1948 (Tel Aviv) Deserts 34 embassies and consulates 299 Sinai 237 Destruction and Sack of the Temple of Jerusalem (Poussin) 45 telephones 307 EuroDollar 315 Destruction of the Second Temple time zone 301 Europear 315 44_5 Timna National Park 204 Exchange offices 304 Dialling codes 307 visas 200 Explorers 32-3 Egyptian Consulate (London) 299 Ezion-Geber 235 Diaspora 43 Iewish Art of the Diaspora 135 Egyptian Consulate (New York) 299 Diocletian, Emperor 126 Egyptian Tourist Authority 301 Filat 205, 254 Disabled travellers 301 Faisal I, King of the Hejaz 52 in hotels 252 airport 309 Farouk, King of Egypt 70 Diseases 303 festivals 37 Fatimid dynasty 47 Divers' Village (Eilat) 295 hotels 261-2 Feingold House (Jerusalem) 144 Feiran Oasis 249 Diving 292 295 restaurants 279 Felicia Blumenthal Centre (Tel Coral Reefs of the Red Sea Eilat Bus Station 313 2/10_/11 Ein Avdat see Ein Ovdat Aviv) 291 Dahab 243 Ein Bokek 197, 202 Ferdinand II, King of Aragon 50 Naama Bay 243 Ein Gedi 11, 188, 196, 197 Ferries Ras Muhammad National Park 243 hotels 262 Red Sea 313 Ein Gedi Health Spa 196 Red Sea 244-5 Festival of Israel 37 Ein Gedi National Park 196 safety 303 Festivals 36-9 Ein Kerem 138-9 Underwater Archaeological Park Muslim 27 Fin Ovdat 202 (Caesarea) 176 Field schools 254-5 Dizengoff, Meir 170, 172, 173 Einav Cultural Centre (Tel Aviv) 291 Fifth Dimension (Tel Aviv) 291 Dizengoff Centre (Tel Aviv) 285 El Al 309 Film Festival (Jerusalem) 37 Dizengoff Square (Tel Aviv) 170 El-Alaydi Jordan Craft Centre Films see Cinema Dizengoff Street (Tel Aviv) 170 (Amman) 285 The Finding of the Saviour in the Doctors 303 El-Aqsa Mosque (Jerusalem) 59, 69, Temple (Hunt) 33 Dolphin Reef (Eilat) 205, 237 70 Five Pillars of Faith 26 Dome of the Chain (Jerusalem) 69, history 47 Flaubert, Gustave 33 El-Hakawati Palestinian National 71 Florentinus, Sextius "Dome of Learning" (Jerusalem) see Theatre (Jerusalem) 151 tomb of 231 Grammar College El-Ittihad Taxis (Jerusalem) 311 Flour Cave (Sodom) 202 Dome of the Rock (Jerusalem) 10, El-Jazzar, Ahmed Pasha 50, 178 Folklore Museum (Amman) 213 59. 61. **72-5** El-Kas Fountain (Jerusalem) 69 Food and drink Haram esh-Sharif 68 El-Mugaddasi 32 The Flavours of Jerusalem and history 47 El-Takiya Street (Jerusalem) the Holy Land 268-9 Islam 26-7, 71 Street-by-Street map 62 safety 303 Dominicans 126 Eldan 315 What to Buy in Jerusalem and Dominus Flevit Chapel (Jerusalem) Electrical adaptors 301 the Holy Land 287 110, 113 Elijah 21, 82, 177, 249 What to Drink in Jerusalem and Drinks Elijah's Cave (Mount Carmel) 177 the Holy Land 270-71 What to Drink in Jerusalem and Elijah's Hollow (Mount Sinai) 249 see also Restaurants the Holy Land 270-71 Elizabeth, St 139 Former Barclays Bank (Jerusalem) Driving cars 314-15 Elizabeth Feodorovna, Grand 144

Duchess 113

Fountains

Fountaine (cont) Golgotha 94 Holsim Culton El-Kas Fountain (Jerusalem) 69 Church of the Holy Sepulchre Christ's Tomb (Jerusalem) 95 Church of the Holy Sepulchre Sabil of Oaitbey 68 (Jerusalem) 93 Franciscans 50 (Jerusalem) 47, 92 Cardon Tomb 126 Hall of the Last Supper Via Dolorosa 30 Muristan (Jerusalem) 98 (Jerusalem) 117 Goliath 21 Hall of the Last Supper (Jerusalem) Monastery of the Flagellation Good Morning Jerusalem 255 117 (Jerusalem) 63. 64 Gordon, General Charles 126 Hammam el-Pasha (Amman) 295 Nazareth 180 Gordon Inn (Tel Aviv) 291 Hammame (Turkich bathe) 205 Grammar College (Jerusalem) 68 Via Dolorosa (Jerusalem) 65 Hammat Gader Alligator Farm 183 Frederick I. Emperor 48 Great Temple (Petra) 229 Hammat Tiberias Hot Springs 182 Fringe Theatre Festival (Akko) 38 Greek Catholic Patriarchate 100 Hannah'le (Tel Aviv) 291 Fruit 269 Greek Orthodox Church 25 Hanukkah 39 Haram esh-Sharif (Jerusalem) 59, Church of the Nativity 68_75 (Bethlehem) 194 Dome of the Rock 72-5 Gabriel, Angel 181 Holy Fire 93 Gad. D 132 Museum of the Greek Orthodox Harmon, Arthur Loomis 122 Gadara 210 Patriarchate 100 Haroun el-Rashid, Caliph 98 Gai Beach Water Park (Tiberias) St Michael's Church (Jaffa) 175 Harrison, Austin 127 Greek Orthodox Monastery Hasmoneans 42-3, 102 Galilee see Coast and Galilee (Jerusalem) 30 Health 303 Hebrew language 299 Galilee. Sea of see Sea of Galilee Green Line 54 Galleria (Amman) 291 Green Raccoon (Tel Aviv) 291 Hebrew Phrase Book 335-6 Galleries see Museums and galleries Gregory the Illuminator, St 93 Hebrews 41 Gan ha-Ir Shopping Centre (Tel Hebron 202-3 Guest houses, Christian 253, 255 Aviv) 285 Guild of Ceramists Gallery Shop glassware 284 Gan ha-Pisga (Tel Aviv) 167 (Jerusalem) 149 Hebuterne, Jeanne 134 Gulf War (1991) 55 Street-by-Street map 174 Helena, Queen of Adiabene 127 Garden of Gethsemane 110, 114 Gutman, Nahum 172 Helena, St 46 Garden Tomb (Jerusalem) 126. Nahum Gutman Museum (Tel Church of the Holy Sepulchre 1/16 Aviv) 173 (Jerusalem) 92, 95, 105 Garden Triclinium (Petra) 231 Church of the Paternoster Gardens see Parks and gardens (Jerusalem) 112 Ha-Bima Club (Tel Aviv) 291 Gauguin, Paul 134, 170 St Catherine's Monastery 246 G272 Ha-Bima Theatre (Tel Aviv) 291 Hellenism 42, 131 Madaba Mosaic Map 217 Ha-Ela Valley 21 Henry Crown Concert Hall Gaza Strip Ha-Hammam (Jaffa) 291 (Jerusalem) 151 Arab-Israeli wars 54 Ha-Ma'abada (The Lab, Jerusalem) Hermon, Mount see Mount intifada 55 151 Hormon Geddes, Sir Patrick 172 Ha-Neviim Street (Jerusalem) Herod Agrippa I, King 106 George, St 126 124-5, 145 Herod Antipas, King 184 Gerard Bahar Performance Centre Ha-Palmakh Taxis (Jerusalem) Herod the Great, King 43 (Jerusalem) 151 311 Antonia Fortress (Jerusalem) 44 Gerasa 42 Ha-Pisga open-air amphitheatre Caesarea 176 see also Jerash (Jaffa) Citadel (Jerusalem) 103 Gethsemane, Cave of see Cave of Street-by-Street map 174 Hebron 203 Gethsemane Hadassah Hospital Synagogue (Ein Herodion 192 Gethsemane, Garden of see Garden Kerem) 139 Jericho 190 of Gethsemane Hadrian, Emperor 43, 135 Masada 200-201 Gihon Spring 115 Citadel (Jerusalem) 103 Massacre of the Innocents 139 Gil (Jerusalem) 151 Damascus Gate (Jerusalem) 66, 67 Museum of the Greek Orthodox Glassware Jerash 210 Patriarchate 100 Hebron 284 Haela Ranch (Nes Harim) 295 Second Temple (Jerusalem) 45, 68 What to Buy in Jerusalem and Haganah Museum (Tel Aviv) 173 Solomon's Quarries (Jerusalem) the Holy Land 286 126 Haggai Godfrey of Bouillon 48 tomb of 113 Western Wall (Jerusalem) 85 Golan Heights 35, 181 Hai Bar see Khai Bar Herodion 43, 189, 192 Arab-Israeli wars 54 Haifa 177 Herod's Column (Jerusalem) 124 hotels 259 hotels 259 Herod's Family Tomb restaurants 275 International Film Festival 38 (Jerusalem) Golden Gate (Jerusalem) 69, 71 restaurants 275 Street-by-Street map 120 Goldstein, Baruch 203 Haifa Bus Station 313 Herod's Gate (Jerusalem) 67, 143, Goldtime (Jerusalem) 149 Haile Selassie, Emperor of 147

Abyssinia 122

Hertz 315

Golf 294, 295

Herzl, Theodor 51	Hotels (cont)	Islam and Muslims 26–7	
Herzl Museum 138	King David Hotel (Jerusalem)	Crusades 48–9	
Mount Herzl 138	120, 122	Dome of the Rock (Jerusalem)	
tomb of 138	kosher hotels 252	68–73	
Hezekiah, King 80, 115	prices 252	festivals 38	
Hezekiah's Tunnel 115	Red Sea and Sinai 264–5	Haram esh-Sharif (Jerusalem)	
High Place of Sacrifice (Petra) 230	resort hotels 255	59, 68–71	
Hiking	Western Jordan 262–3	history 47	
desert hiking 293, 295	YMCA (Jerusalem) 120, 122	Jerusalem and 71	
Wadi Rum 234	youth hostels 254, 255 House of Dorotheos (Petra) 231	LA Mayer Museum of Islamic Ar	
Hisham, Caliph 191 Hisham's Palace (Jericho) 191	House of Simon the Tanner (Jaffa)	(Talbiya) 130 madrasas (Jerusalem) 71	
Historical Museum (Yad Vashem) 138	Street-by-Street map 175	Museum of Islamic Art	
History 41–55	Hulda Gates (Jerusalem) 87	(Jerusalem) 68, 70	
Hitch-hiking 315	Huldah, Prophetess 112	Tower of David Museum	
Holidays, Jewish 37	Hunt, William Holman 33	(Jerusalem) 105	
Holocaust	The Finding of the Saviour in the	see also Mosques;	
Chamber of the Holocaust	Temple 33	Muhammad Israel, Kingdom of 42	
(Jerusalem) 117	Ha-Neviim Street (Jerusalem) 125,	Israel (modern state)	
Historical Museum (Yad Vashem)	145	air travel 308	
138	Hurva Square (Jerusalem) 80–81	border crossings 298	
Holocaust Day 36	Street-by-Street map 78-9	car hire (rental) 314, 315	
Monument of Holocaust and	Hurva Synagogue (Jerusalem) 80	currency 305	
Resistance (Tel Aviv) 170	Hussein, King of Jordan 54, 207	driving in 314	
Yad Vashem 138	death 55	embassies and consulates 299	
Holy Fire 93	Dome of the Rock (Jerusalem) 73	emergency numbers 303	
Holy of Holies 45	King Abdullah Mosque (Amman)	festivals 36–9	
Holy Land	214	history 51–5	
Celebrated Visitors 32–3	Royal Automobile Museum (Amman) 214	hotels 252–3, 256–62	
Coast and Galilee 165–85 Dead Sea and the Negev Desert	Hyperbaric Medical Centre 303	internet cafés 307 opening hours 300	
187–205	Tryperbarie Medicar Genire 303	police 302	
history 41–55	I	Portrait of the Holy Land 17–19	
landscape and wildlife 34-5	Ibn Batuta 32	postal services 306	
maps 162-3, 166-7	Immigration	restaurants 266-7, 272-9	
portrait of 17-19	Sephardic Jews 51	telephones 306, 307	
Red Sea and Sinai 237-49	20th-century 52, 53	time zone 301	
Sites in the New Testament 28-9	Zionists 51	tourist information 300	
Sites in the Old Testament 20-21	In Bar (Tel Aviv) 307	transport 313	
Through the Year 36-9	Independence Day, Israeli 37	visas 298	
Western Jordan 207–35	Independence Hall (Tel Aviv) 173	Israel Antiquities Authority 135	
Holy Land Arts Museum	Independence Park (Tel Aviv) 169	Israel Hotel Association 255	
(Bethlehem) 285	Inmo (Dahab) 295	Israel Kibbutz Hotels Chain (KHC)	
Holy Sepulchre (Jerusalem) see	Inoculations 303	255	
Church of the Holy Sepulchre Holy Treasures (Madaba) 285	Inquisition 50	Israel Ministry of Tourism 301	
Homtel 255	Insects 303 Insurance, medical 303	Israel Museum (Jerusalem) 58, 132–7	
Horse riding 294 , 295	International Birding & Research	archaeology 135	
Wadi Rum 234	Centre (Eilat) 295	art collections 134–5	
Hospices, Christian 253 , 255	International Birdwatching Centre	Billy Rose Art Garden 136	
Hotel Cinema Eden (Tel Aviv) 170	(Eilat) 205	Dead Sea Scrolls 137	
Hotels 252-65	International Book Fair 36	floorplan 132–3	
American Colony Hotel	International Choir Festival 39	Judaica and Jewish ethnography	
(Jerusalem) 127, 146-7	International Modern architecture,	134	
booking 252-3, 255	Tel Aviv 171	Ruth Youth Wing 136	
Chatatan Landtana and Lands	Internet cafés 307	Shrine of the Book 136	
Christian hospices and guest	micrici cares 507		
houses 253, 255	Intifada 55	Visitors' Checklist 133	
houses 253 , 255 Coast and Galilee 258–61	Intifada 55 Irgun 53	Israeli Defence Force (IDF) 302	
houses 253 , 255 Coast and Galilee 258–61 Dead Sea and the Negev Desert	Intifada 55 Irgun 53 Isaac	Israeli Defence Force (IDF) 302 Israeli Embassy (London) 299	
houses 253 , 255 Coast and Galilee 258–61 Dead Sea and the Negev Desert 261–2	Intifada 55 Irgun 53 Isaac Dome of the Rock (Jerusalem)	Israeli Defence Force (IDF) 302 Israeli Embassy (London) 299 Israeli Embassy (Washington) 299	
houses 253, 255 Coast and Galilee 258–61 Dead Sea and the Negev Desert 261–2 field schools 254–5	Intifada 55 Irgun 53 Isaac Dome of the Rock (Jerusalem) 73	Israeli Defence Force (IDF) 302 Israeli Embassy (London) 299 Israeli Embassy (Washington) 299 Israeli Youth Hostel	
houses 253, 255 Coast and Galilee 258–61 Dead Sea and the Negev Desert 261–2 field schools 254–5 grading and facilities 252	Intifada 55 Irgun 53 Isaac Dome of the Rock (Jerusalem) 73 Sacrifice of Isaac 20	Israeli Defence Force (IDF) 302 Israeli Embassy (London) 299 Israeli Embassy (Washington) 299 Israeli Youth Hostel Association (IYHA) 255	
houses 253, 255 Coast and Galilee 258–61 Dead Sea and the Negev Desert 261–2 field schools 254–5	Intifada 55 Irgun 53 Isaac Dome of the Rock (Jerusalem) 73	Israeli Defence Force (IDF) 302 Israeli Embassy (London) 299 Israeli Embassy (Washington) 299 Israeli Youth Hostel	

Israelites (cont)	Jerusalem (cont)	Joachim, St
Israelite Tower 83 see also Jews	Jerusalem at a Glance 58-9	St Anne's Church (Jerusalem) 67
ISSTA (student information) 301	Jesus in 29	St George's Monastery 190
Istambuli Synagogue (Jerusalem) 82	Jewish Quarter 77–87	tomb of 114
Italian Hospital (Jerusalem) 125	Latin Kingdom of 48	John, St (the Evangelist) 67
	_	
Italian Synagogue (Jerusalem) 123	Madaba Mosaic Map 216, 217	John the Baptist, St
J	map 13, 14–15	Baptism of Christ 28
=	Modern Jerusalem 119–27	Chapel of the Head of John the
Jacob 193	Mount of Olives and Mount Zion	Baptist (Jerusalem) 112
tomb of 203	109–17	Ein Kerem 138–9
Jaffa 10, 162, 165	Muslim Quarter 61–75	Jolie Ville Golf Resort (Sharm el-
Jaffa Nights (festival) 37	restaurants 272–4	Sheikh) 295
Music Festival 36	shopping and markets 148-9	Joppa see Jaffa
Old Jaffa: Street-by-Street map	Street Finder 152–9	Jordan 11, 207–35
174–5	three guided walks 141–7	air travel 309
Jaffa Gate (Jerusalem) 100-101,	travel in 310–11	border crossings 298
142	Via Dolorosa 30–31	car hire (rental) 314, 315
Jaffa Road (Jerusalem) 144	Jerusalem Archaeological Park	currency 305
James the Great, St 106	86–7	driving in 314-15
James the Less, St 106	Jerusalem Biblical Zoo 151	embassies and consulates 299
Japheth 174	Jerusalem Bus Station 313	emergency numbers 303
Jazz 288–9 , 291	Jerusalem Centre for the Performing	Exploring Western Jordan 208-9
Jerusalem 151	Arts 151	history 52
Jazz Festival (Eilat) 37	Jerusalem Cinematheque 151	hotels 262-3
JDC-Israel 301	Jerusalem Cycling Club 315	internet cafés 307
Jeanne Hebuterne, Seated	Jerusalem from the Mount of Olives	Madaba Mosaic Map 216–17
(Modigliani) 134	(Lear) 33	opening hours 300
Jebel Amud 233	Jerusalem Marathon 38	Petra 220–31
-		-
Jebel Barrah 233 Jebel Burdah rock bridge 233	Jerusalem Swimming Pool 291	police 302 postal services 306–7
	Jerusalem Time Elevator 122–3	
Jebel Makhras 233	Jesus of Nazareth see Christ	restaurants 267, 279–80
Jebel Umm Fruth Rock Bridge 233	JETT Bus Station (Amman) 313	telephones 306, 307
Jebusites 110, 115	Jewellery	time zone 301
Jeep tours	shops 149, 284 , 285	tourist information 300
Wadi Rum 234	What to Buy in Jerusalem and	transport 313
Jehoshaphat, King of Judah	the Holy Land 286	visas 298
tomb of 115	Jewish holidays 37	Wadi Rum 232–3
Jehoshaphat, Valley of (Jerusalem)	Jewish National Fund 51	Jordan International Stadium
see Valley of Jehoshaphat	Jewish New Year 38	(Amman) 291
Jerash 11, 163, 208, 210–11	Jewish Quarter (Jerusalem) 77-87	Jordan River 34, 112
history 42	area map 77	Dead Sea 197
Jerash Festival 37, 291	Hurva Square: Street-by-Street	Golan Heights 181
map 211	map 78–9	Madaba Mosaic Map 216
see also Gerasa	Jewish Quarter Architecture 83	Sea of Galilee 182
Jeremiah the Sinaite 248	Jewish Revolt (AD 66) 44-5	Jordan Tourist Board 301
Jericho 190–91	Jewish Wars	Jordanian Embassy (London) 299
excavations 41	First (AD 66-70) 43	Jordanian Embassy (Washington)
hotels 262	Second (AD 132-5) 43	299
Joshua conquers 21	Jews	Joseph, St 181
Madaba Mosaic Map 216	Chamber of the Holocaust	Joseph of Arimathea 30
restaurants 279	(Jerusalem) 117	Josephus, Flavius 115
Jeroboam, King 42	Diaspora 43	The Jewish War 44, 176
Jerome, St 195	Jewish Quarter (Jerusalem)	on Masada 201
Bible 24	77– 8 7	Joshua
Church of the Nativity	Judaism 22–3	Feiran 249
,		
(Bethlehem) 194	Kibbutz Degania 183	Jericho 21, 190
tomb of 192	kosher restaurants 267	Judaea, Kingdom of 42
Jerusalem 10, 12	Law of Return 54	Judaism 22–3
Christian and Armenian Quarters	Mea Shearim (Jerusalem) 125	ultra-Orthodox Jews 125
89–107	ultra-Orthodox Jews 125	Western Wall (Jerusalem) 85
driving in 315	Underground Prisoners' Museum	see also Jews
entertainment 150-51	1918–48 (Jerusalem) 124	Judas 110, 114
Further Afield 129-39	see also Judaism	Justin Martyr, St 194
hotels 256-8	Jezreel valley 180	Justinian, Emperor 46

Justinian Emperor (cont) Knights Hospitallers (cont) NJThe Cardo (Jerusalem) 80 Church of St John the Bantist 90 Maccabean Revolt (164 BC) 42, 43 Church of the Nativity Maccabeus, Judas 42 (Bethlehem) 194 Crusader Church (Abu Ghosh) Machnelah cave 20, 203 Jerash 210 139 Madaba 11. 216-17 Madaba Mosaic Map 216 Crusades 49 Mosaic Map 80, 82, 116, 216-17 Nea Basilica (Jerusalem) 82 Muristan (Jerusalem) 98-9 restaurants 280 St Mary of the Germans St Catherine's Monastery 246 Madaba Oriental Gifte (Madaba) and St Saba 191 (Ierusalem) 84 285 Knights Templar Made in Jordan (Petra) 285 Crusades 48. 49 Madrasa el-Omarivva (Jerusalem) Kan Zaman (Jerusalem) 151 El-Aqsa Mosque (Jerusalem) 70 Karmi, Ram 131 Koran see Ouran Via Dolorosa 31 Karmi-Melamed, Ada 131 Kosher hotels 252 Madrasas (Jerusalem) 71 Katerin 181 Kosher restaurants 267 Magazines, entertainments listings Kedumin Square (Jaffa) 288 Street-by-Street map 175 Magen David Adom ambulance LA Mayer Museum of Islamic Art Kerak 215 service 303 (Jerusalem) 130 Madaba Mosaic Map 217 Mahane Yehuda (Jerusalem) 131 V for Dolsi'in Lachish Battle of (701 BC) 42 145 149 hotele 250 Lady Tunshug's Palace (Jerusalem) Mahane Yehuda Market (Jerusalem) Khai Bar Biblical Wildlife Reserve 20/ Street-by-Street map 62 Mahmoudiya Mosque (Tel Aviv) hotele 262 Lamartine, Alphonse de 33 Street-by-Street map 174 Khalidi Library (Jerusalem) 66 Landscape and Wildlife of the Holy Maillol Aristide 136 Khan el-Farani (Akko) 178 Land 34-5 Maimonidee Khan el-Shohada (Akko) 178 Language 299 Tomb of Maimonides (Tiberias) Khan Theatre (Jerusalem) 151 Hebrew Phrase Book 335-6 Last Supper 101 Khan el-Umdan (Akko) 178 Makhtesh Ramon 204 Lavatories, public 301 Khanga Salahiyya (Jerusalem) 99 Malachi Khazali Canyon 232 Law and order 302 tomb of 113 Kibbutz Law of Return 54 Malekiyya Madrasa (Jerusalem) 71 founding of the first kibbutz 183 Lawrence of Arabia (TE Lawrence) Malkha Kanyon Mall (Jerusalem) kibbutz hotels 253, 255 52. 233 working on a kibbutz 294-5 Agaba 235 Mameluke architecture Kibbutz Degania 183 Lawrence's Spring (Wadi Rum) 232 Chain Street (Jerusalem) 66 Kibbutz Ein Gev 183 Seven Pillars of Wisdom (Wadi Haram esh-Sharif (Jerusalem) Kibbutz Ginosar 29, 182 Rum) 233 68-71 Kibbutz Kinneret 182 Wadi Rum 207 Khalidi Library (Jerusalem) 66 Kibbutz Programme Centre (Tel League of Nations 52 Khan el-Sultan (Jerusalem) 66 Aviv) 295 Lear, Edward 33 Lady Tunshug's Palace 65 Jerusalem from the Mount of Kidron Valley 115 Muslim Quarter: Street by Street Kiesler F 136 Olines 33 map (Jerusalem) 62-3 Léger, Fernand 170 Kilan, Emir 66 Tashtamuriyya Madrasa Let's Go Internet Café (Madaba) King Abdullah Mosque (Amman) (Ierusalem) 66 214 Mameluke Fort (Agaba) 235 King David Hotel (Jerusalem) 122 Lev Smador (Jerusalem) 151 Mamelukes 49, 50, 105 Street-by-Street map 120 Link (Jerusalem) 151 Mamshit 217 King David's Tomb (Jerusalem) Lion Monument (Petra) 231 Mamshit Camel Ranch 295 Lion Triclinium (Petra) 230 Mansfeld, A 132 King Hussein Bridge 298 Literature 33 Manshive (Tel Aviv) 173 King Hussein Cultural Centre Little Petra 231 Maps (Amman) 291 Living Room (Amman) 291 Akko 179 Kings' Tombs (Jerusalem) 127, 147 Long-distance buses 312, 313 Amman 212-13 Kinneret, Lake see Sea of Galilee Lost property 302-3 Bethlehem 193 Kirvat Shemona Lot 20 Caesarea 176 restaurants 275-6 Louis VII, King of France 179 Coast and Galilee 166-7 Klarwin, Joseph 131 Louis IX, King of France 49 Crusader domains 48 Klezmer Music Festival 37 Lufthansa 309 KLM 309 Luke, St 101 Dead Sea 197 Knesset (Jerusalem) 131 Lumière Brothers 105 Dead Sea and the Negev Desert Knights Hospitallers Lutheran Church of the Redeemer 188-9 Akko 179 (Jerusalem) 98 Greater Jerusalem 129 Belvoir Castle 184 Holy Land 12-13, 162-3

Street-by-Street map 91

Maps (cont)	Mary, Virgin (cont)	Monasteries (cont)
Jerash 211	(Jerusalem) 116	Mar Saba 191
Jerusalem 14–15	Church of the Holy Sepulchre	Monastery of the Cross 130
Jerusalem: Around Hurva Square	(Jerusalem) 94	Monastery of the Flagellation
78–9	Church of the Visitation (Ein	(Jerusalem) 31, 63, 64
Jerusalem: Christian and	Kerem) 139	Monastery of St Nicholas (Jaffa)
Armenian Quarters 89, 90-91	conception 190	175
Jerusalem: Jewish Quarter 77	Mount Zion 116	Monastery of St Peter (Jaffa) 175
Jerusalem: Modern Jerusalem 119	Nazareth 181	Monastery of the Temptation
Jerusalem: Mount of Olives	St Mark's Church (Jerusalem) 101	(Jericho) 28, 190-91
110-11	Tomb of the Virgin (Jerusalem)	St Catherine's Monastery (Sinai)
Jerusalem: Mount of Olives and	110, 114	11, 162, 238, 246–8
Mount Zion 109	Via Dolorosa 31	St Etienne Monastery (Jerusalem)
Jerusalem: Muslim Quarter 61,	Masada 11, 163, 187, 188, 197,	126
62–3	200–201	St George's Monastery 187, 190
Jerusalem: No. 99 Bus 311	Herod's building works 43	Monastery (Nabataean temple,
Jerusalem: Yemin Moshe 120–21	hotels 262	Petra) 230
Jerusalem and environs 129	Roman siege (AD 70–73) 201	Monet, Claude 170
Jerusalem at a Glance 58-9	Matisse, Henri 134	Money 304–5
Jerusalem Street Finder 152–9	Mea Shearim (Jerusalem) 10, 125	MoneyNet 304
Madaba Mosaic Map 216–17	Mecca 47	Mongols 50
Mediterranean region 12	Mecca Mall (Amman) 285	Montefiore, Sir Moses 51
Old Jaffa: Street-by-Street map	Medical care 303	Mishkenot Shaananim
174–5	Medici, Ferdinand de 94	(Jerusalem) 120, 121
Old Testament Sites in the Holy	Megiddo 180	Rachel's Tomb (Bethlehem) 193
Land 20–21	Battle of (1468 BC) 41	Montefiore's Windmill (Jerusalem)
Petra 220–21, 228–9	Meir, Golda 54	Street-by-Street map 121
Petra: The Siq 222	Melisande, Queen of Jerusalem 114	Monument of Holocaust and
Red Sea and Sinai 238–9	Melville, Herman 33	Resistance (Tel Aviv) 170
Roman Empire (AD 117) 44	Messiah 43, 71	Moore, Henry 136
Sea of Galilee 182–3	see also Christ	Moors 50
Sites of the New Testament 28–9	Metalwork	Moors' Gate (Jerusalem) 68
Tel Aviv 168–9	What to Buy in Jerusalem and	Mosaics
Tel Aviv and Jerusalem 13	the Holy Land 286	Madaba Mosaic Map 216–17
Via Dolorosa 30–31 Wadi Rum 232–3	Metzinger, Jean 170 Metzoke Dragot Centre 295	Moschos, John 32 Moses 21
walking in Jerusalem 142–7	Meze (starters) 268–9	death of 20
Western Jordan 208–9	Michel Negrin (Jerusalem) 149	Mount Nebo 215
Wine-growing Regions of Israel	Migdal 35	Mount Sinai 249
271	Mike's Place (Tel Aviv) 291	Nebi Musa 191
Mar Saba Monastery 191	MILBAT 301	St Catherine's Monastery 246,
Marathons	Milk Grotto (Bethlehem) 193	247, 248
Jerusalem 38	Mimouna 36	Sinai 237
Tiberias 39	Mini Israel (Latrun) 291	Ten Commandments 20, 22
Mardigian Museum (Jerusalem) 106	Miró, Joan 170	Mosques (general) 27
Maria Alexandrovna, Tsarina 113	Mishkenot Shaananim (Jerusalem)	dress code 300–301
Marina Divers (Eilat) 295	Street-by-Street map 121	Mosques (individual)
Markets 283	Mitspe Ramon 204	Citadel (Jerusalem) 102
The Cardo (Jerusalem) 80	hotels 262	Dome of the Rock (Jerusalem)
Carmel Market (Tel Aviv) 172	Mobile phones 306	72–5
Central Souk (Jerusalem) 66	Modern Jerusalem 119–27	El-Aqsa Mosque (Jerusalem) 69,
Cotton Merchants' Market	area map 119	70
(Jerusalem) 65	hotels 257–8	King Abdullah Mosque (Amman)
how to bargain 283	restaurants 272–4	214
Jerusalem 148 , 149	Yemin Moshe: Street-by-Street	Mahmoudiya Mosque (Tel Aviv)
Mahane Yehuda Market	map 120–21	174
(Jerusalem) 145	Modigliani, Amedeo	Mosque of the Ascension
Mary (mother of St Mark the	Jeanne Hebuterne, Seated 134	(Jerusalem) 111, 112
Evangelist) 101	Mona (Jerusalem) 151	Mosque of El-Jazzar (Akko) 178
Mary, Virgin	Monasteries	Mosque of Omar (Bethlehem)
Annunciation 28	Carmelite Monastery (Mount	192
Bethlehem 193	Carmel) 177	Omar Mosque (Jerusalem) 99

Ethiopian Monastery (Jerusalem)

30, 93, 95

Sidna Omar Mosque (Jerusalem)

78, 80

birthplace 181

Church of the Dormition

Mosquitoes 303	Museums and galleries (cont)	Music
Mosseri family 122	Folklore Museum (Amman) 213	classical music 288, 291
Mount of the Beatitudes (Tabkha)	Greek Catholic Patriarchate 100	dance 151, 289, 291
184	Haganah Museum (Tel Aviv) 173	International Choir Festival 39
Mount Carmel 21, 177	Herzl Museum 138	Jazz Festival (Eilat) 37
Mount Catherine 246, 249 Mount Hermon 181	Historical Museum (Yad Vashem)	Jerusalem 150–51
Mount Herzl 138	138 Independence Hall (Tel Aviv) 173	opera 288 , 291 rock, jazz and blues 151, 288–9 ,
Mount Nebo 20, 207, 215	Israel Museum (Jerusalem) 58,	291
Mount of Olives and Mount Zion	132-7	Music Festival (Jaffa) 36
(Jerusalem) 109–17	Jerash 211	Muslim Quarter (Jerusalem) 61–75
hotels 256	Jerusalem Time Elevator 122–3	area map 61
maps 109, 110-11	LA Mayer Museum of Islamic Art	Dome of the Rock 72-5
Mount of Olives 59, 110-11, 141	(Jerusalem) 130	Haram esh-Sharif 68–75
Mount Quarntal 28	Mardigian Museum (Jerusalem)	hotels 256
Mount Sinai 11, 20, 249	106	restaurants 272
St Catherine's Monastery 246–8	Modern Museum (Petra) 228	Street-by-Street map 62–3
Mount Sodom 202	Municipal Museum (Akko) 179	Muslims see Islam and Muslims
Mount Tabor 181	Museum of the Greek Catholic	Mussolini, Benito 70
Mount Zion (Jerusalem) 109, 116 Mountains 35	Patriarchate 100 Museum of the Greek Orthodox	N
Golan Heights 35, 181	Patriarchate 100	Naama Bay 243
Mughar el-Nasara (Petra) 231	Museum of Islamic Art	restaurants 281
Muhammad, Prophet	(Jerusalem) 68, 70	Nabataeans 43
Dome of the Rock (Jerusalem) 73	Museum of Italian-Jewish Art	Makhtesh Ramon 204
Islam 26	(Jerusalem) 123	Ovdat 202
Night Journey 17, 27, 47, 71, 72, 73	Museum of the Jewish Diaspora	Petra 220, 222–5, 227
Tomb of the Virgin (Jerusalem) 114	(Tel Aviv) 10, 168	Wadi Rum 232
Muhammad Ali (Egyptian ruler) 51	Museum of Popular Traditions	Nablus 216
Mujir al-Din 114	(Amman) 213	Nablus Road (Jerusalem) 146
Municipal Museum (Akko) 179	Museum of Underground	Nabq National Park 243
Muristan (Jerusalem) 98–9	Prisoners (Akko) 179	Nahariya
Street-by-Street map 90 Museums and galleries (general)	Nahum Gutman Museum (Tel Aviv) 173	hotels 259 Nahsholim
opening hours 300	National Museum of Science and	hotels 259
Museums and galleries (individual)	Technology (Haifa) 177	Nahum Gutman Museum (Tel Aviv)
Archaeological Museum	Old Bethlehem Folklore Museum	173
(Amman) 213	(Bethlehem) 193	Nakhal Arugot 196
Archaeological Museum (Aqaba)	Old Museum (Petra) 228	Nakhal David 196
235	Old Yishuv Court Museum	Nakhalat Shiva (Jerusalem) 10, 123,
Archaeological Museum (Kerak)	(Jerusalem) 82–3	144
215	Rockefeller Museum (Jerusalem)	Nakhlaot (Jerusalem) 131
Archaeological Museum (Tel Aviv) 174	127, 147	Nanuchka (Tel Aviv) 291
Aviv) 1/4 Archaeological Park (Madaba) 216	Rokach House Museum (Tel Aviv) 173	Napoleon I, Emperor 32, 51 Akko 50, 178
Ariel Centre for Jerusalem in the	Royal Automobile Museum	St Catherine's Monastery 248
First Temple Period (Jerusalem)	(Amman) 214	Nasser, Gamal Abdel 54, 243
83	Rubin Museum (Tel Aviv) 172	National Museum of Science and
Bauhaus Centre (Tel Aviv) 170	Russian Church of the Ascension	Technology (Haifa) 177
Bialik House (Tel Aviv) 172	(Jerusalem) 112	National parks
Bible Lands Museum (Jerusalem)	Studium Museum (Jerusalem) 64	Caesarea 176
130–31	Suzanne Dellal Centre (Tel Aviv)	Ein Gedi 196
Burnt House (Jerusalem) 84	173	Nabq 243
Caesarea Museum (Caesarea) 176	Tel Aviv Museum of Art (Tel	Ras Muhammad 243
Chain of the Generations Centre	Aviv) 10, 170	Timna 204 Nazareth 180–81
(Jerusalem) 85 Chamber of the Holocaust	Tel Beersheba 203 Ticho House (Jerusalem) 123	Annunciation 28
(Jerusalem) 117	Tower of David Museum	hotels 259
Darat el-Funun (Amman) 214	(Jerusalem) 104–5	International Choir Festival 39
Davidson Center (Jerusalem) 86	Underground Prisoners' Museum	restaurants 276
Eretz Israel Museum (Tel Aviv)	1918–48 (Jerusalem) 124	Nazism 53
168	Wohl Archaeological Museum	Nea Basilica (Jerusalem) 46, 82
Etzel Museum 1947–1948 (Tel	(Jerusalem) 79, 81	Neapolis (Nablus) 216
Aviv) 173	Yad Vashem 10, 138	Nebi Musa 191

N.L. M. A. M. M. N.L.	Opening Hours (cont)	D. L Cr 112
Nebo, Mount see Mount Nebo		Pelagia, St 112
Negev (Abakonowicz) 136	restaurants 266	Pella 210
Negev Desert see Dead Sea and the	shops 148, 282	Pelusium 217
Negev Desert	Opera 288 , 291	Performing Arts Centre (Tel Aviv)
Neolithic revolution 41	Opera Towers (Tel Aviv) 169	291
Nesima Dive Centre (Dahab) 295	Order of the Knights Hospitallers	Peri 315
Netcafé (Jerusalem) 307	see Knights Hospitallers	Persians 42, 47
Neve Tzedek (Tel Aviv) 173	Orient House (Jerusalem) 147	Peter, St
Neve Zohar 202	Origen 94	Capernaum 184
New Cameri Theatre (Tel Aviv) 291	Orthodox Jews 23, 125	House of Simon the Tanner
New City Hall (Jerusalem) 124, 144	Christmas 39	(Jaffa) 175
New Gate (Jerusalem) 142	Mea Shearim (Jerusalem) 125	St Peter in Gallicantu 116
New Israeli Opera 291	"Oslo Accords" (1993) 55	St Peter's Church (Tiberias) 184
New Testament 43	Ot Ezra (Jerusalem) 149	Petra 11, 12, 163, 220-31
Sites of the New Testament 28-9	Ottoman Empire 50-52	architecture 225
see also Bible	Ovda Airport (Eilat) 309	The City of Petra 228-9
Newspapers 307	Ovdat 202	From the Treasury to the Theatre
Niche Monument (Petra) 223	_	224–5
Nile, River 217	P	hotels 263
Nimrud Castle 181	Painted House (Little Petra) 231	maps 220-21, 228-9
1948 War 54	Palaces	restaurants 280
Noguchi, Isamu 136	Herodion 192	Royal Tombs 209, 221, 226-7
Nuweiba 237, 242	Hisham's Palace (Jericho) 191	The Sig 221, 222–3
hotels 264–5	Lady Tunshug's Palace	Treasury 207
restaurants 281	(Jerusalem) 62, 65	Petra Church (Petra) 229
Nymphaeum (Petra) 229	Omayyad Palace (Amman) 212	Petra Moon Tourism 295
Nymphaeum (retra) 229	Palestine Liberation Organization	Pharaoh's Island 205, 242
0	(PLO) 55	Pharisees 42–3
Obelisk Tomb (Petra) 222	Palestinian Authority 301	Pharmacies 303
Odobas I, King of the Nabataeans	Palestinian Pottery (Jerusalem) 146,	Phasael's Tower (Jerusalem) 103,
230	149	104
• -	· · · · · · · · · · · · · · · · · · ·	
Old Bethlehem Folklore Museum	Palestinians and Palestinian	Philadelphia (Amman) 42, 212
(Bethlehem) 193	Territories Bethlehem 192	Philistines 41
Old Jaffa 167		Picasso, Pablo 136, 170
Street-by-Street map 174–5	driving in 314	Pilate, Pontius 30, 116
Old Port (Tel Aviv) 168–9	Hebron 203	Ecce Homo Arch (Jerusalem) 31,
Old Testament Sites in the Holy	history 51, 52–3	64
Land 20–21	intifada 55	trial of Christ 64, 65
see also Bible	1948 War 54	Pilgrims 32
Old Yishuv Court Museum	postal services 306	Bethlehem 192
(Jerusalem) 82–3	refugees 54	history 46, 47
Ari Synagogue 82	telephones 306, 307	Muristan (Jerusalem) 98-9
Or ha-Khayim Synagogue 83	textiles and rugs 284, 285	Nazareth 180
Oldenburg, Claes	transport 312	Russian Church of the Ascension
Apple Core 132, 136	Parker, Captain Montague 83	(Jerusalem) 112
Olives, Mount of (Jerusalem) see	Parks and gardens	Via Dolorosa (Jerusalem) 64–5
Mount of Olives	Baha'i Temple and Gardens	Poemenia (Christian noblewoman)
Olivetan Benedictine monks 139	(Haifa) 177	112
Omar, Caliph 212	Billy Rose Art Garden (Jerusalem)	Pogroms 51, 52
battle of Yarmuk River 47	136	Police 302, 303
captures Jerusalem 101	Bloomfield Gardens (Jerusalem)	Polo, Marco 32, 179
Museum of the Greek Orthodox	119, 121	Pompey 43
Patriarchate (Jerusalem) 100	Gan ha-Pisga (Jaffa) 167, 174	Pool of Siloam 115
Omar Mosque (Jerusalem) 99	Independence Park (Tel Aviv)	Pool of the Sparrow (Jerusalem) 64
Omar ibn el-Khattab Square	169	Pop music
(Jerusalem) 101	Parliament	Jerusalem 151
Omar Mosque (Jerusalem) 99	Knesset (Jerusalem) 131	Postal services 306–7
Omariyya Madrasa (Jerusalem) 71	Passover 36	Pottery shops 284, 285
Omayyad dynasty 46, 47, 87	Passports 298	Poussin, Nicolas 135
Omayyad Palace (Amman) 212	Patriarchates 100	Destruction and Sack of the
Oonas Dive Centre (Sharm el-	Paula, St	Temple of Jerusalem 45
Sheikh) 295	tomb of 192	Promised Land 237
Opening hours 300	Payen le Bouteiller 215	Prophet Elijah Synagogue

Peel Commission 53

(Jerusalem) 82

banks 304

Public toilets 301 Red Sea and Sinai (cont) Roman Empire (cont) Dube telephones 306 Beth Shean 185 transport 313 Jerusalem 150 151 Burnt House (Jerusalem) 84 Puenta (Jerusalem) 149 visas 299 Caesarea 176 Puppet Festival (Jerusalem) 37 Reform Judgiem 23 Capernaum 18/ Puppet Theatre (Jerusalem) 151 Rehavia Taxis (Jerusalem) 311 Destruction of the Second Purim 39 Reliable (car hire) 315 Temple 44-5 Religion Ecce Homo Arch (Jerusalem) 64 Christianity 24-5 Jerash 210-11 Oaitbey, Sultan 68, 71 Eastern Christianity and the Masada 200. 201 Oalat ar-Rabad (Ailun) 210 Patriarchates 100 Petra 229 Oanatirs (Jerusalem) 69, 70-71 Islam 26-7 Roman Square excavations Judaism 22-3 Oasr el-Bint el-Faroun (Petra) 228 (Jerusalem) 67 Quarntal, Mount see Mount Quarntal Religious articles, buying 148, 284, Tiberias 184 285 Queen Alia International Airport Roman Theatre (Amman) 213 (Amman) 309 Remembrance Day 36 Rosh ha-Shanah 38 Oumran 196 Renaissance Tomb (Petra) 231 Rosh Pina hotels 250 Dead Sea Scrolls 137 Renoir, Pierre Auguste 170 Ouran 26, 71 Rent a Reliable Car 315 restaurants 276 Resort hotels 255 Rothschild, Baron Edmond de 134 Restaurants 266-81 Rothschild Avenue (Tel Aviv) The Rabbi (Chagall) 133 Coast and Galilee 275, 8 Rothschild family 82 Rabia el-Adawiya 112 Dead Sea and the Negev Desert Rabin, Yitzhak Royal Automobile Museum accaccination 55 The Flavours of Jerusalem and (Amman) 214 "Oslo Accords" 55 the Holy Land 268-9 Royal Cultural Centre (Amman) 291 in hotels 252 Rabin Square (Tel Aviv) 170 Royal Jordanian Airlines 309 Rachel's Tomb (Bethlehem) 193 Jerusalem 272-4 Royal Tombs (Petra) 209, 221, Radio 307 Jordanian food 267 226-7 Rafting 293, 295 kosher restaurants 267 Rubin Reuven 135 Railways see Trains opening hours 266 Rubin Museum (Tel Aviv) 172 Rainfall 39 Red Sea and Sinai 267, 281 Rugs, buying 284, 285 Ramadan 38 service, paying and tips 266 Rules of the road 314 Ramat Gan Safari Zoo (Tel Aviv) types of restaurant 266-7 Rum, Wadi see Wadi Rum 201 vegetarian food 267 Rum Horses (Wadi Rum) 295 Ramban Synagogue (Jerusalem) 81 Western Jordan 279-80 Rum Trekking (Wadi Rum) 295 Street-by-Street map 79 What to Drink in Jerusalem and Rum Village 232 Rameses III, Pharaoh 204 the Holy Land 270-71 Rush hours 315 Ras Muhammad National Park 243 see also Food and drink Russian Compound (Jerusalem) Richard I "the Lionheart", King of Ras Umm Sidd lighthouse 243 Rav-Chen 1-5 (cinema, Tel Aviv) England Russian Orthodox Church 201 Akko 178 Alexander Hospice (Jerusalem) Red Sea and Sinai 11, 237-49 Crusades 48, 49 91 Rietveld, Gerrit 133 air travel 309 Church of St Mary Magdalene Arab-Israeli wars 54, 55 Road signs 314 (Jerusalem) 110, 113 Bedouin of the Sinai Peninsula Roberts, David 12, 33 Russian Church of the Ascension 249 Robinson, Edward 32, 87 (Jerusalem) 112 border crossings 298 Robinson's Arch (Jerusalem) 86 St Alexander's Church car hire (rental) 314, 315 Rock climbing 294, 295 (Jerusalem) 98 Coral Reefs of the Red Sea Rock music 288-9, 291 Russians in Jerusalem 113 240-41 Jerusalem 151 Rustaveli, Shota 130 diving and snorkelling 244-5 Rockach, Shimon driving in Sinai 315 Rokach House Museum (Tel Eilat 205 Aviv) 173 Saba, St 191 emergency numbers 303 Rockefeller, John D 127 Sabil of Qaitbey (Jerusalem) 68 Exploring the Red Sea and Sinai Rockefeller Museum (Jerusalem) Sadat, Anwar 249 238-9 **127**, 147 Safdie, Moshe 138 ferries 313 Rodin, Auguste 136 Safed 181 hotels 264-5 Roman Catholic Church 25 hotels 259 Madaba Mosaic Map 217 Church of the Nativity Safety 302-3 police 302 (Bethlehem) 194 St Alexander's Church (Jerusalem) 98 restaurants 281 Monastery of St Peter (Jaffa) 175 St Anne's Church (Jerusalem) 67 Roman Empire 43 St Catherine's Church (Bethlehem) St Catherine's Monastery 11, 246-8 Amman 212, 213 192

St Catherine's Monastery (Sinai) 11. Seleucid dynasty 42 Snorkelling 292 295 162 238 **246-8** Self-catering accommodation 253 Society for the Protection of Nature hotels 265 in Israel (SPNI) 255 295 Visitors' Checklist 247 Seliuk Turks 47 48 Sodom 202 St Etienne Monastery (Jerusalem) Sephardic Jews 23, 82 destruction of 20 immigration 51 Solomon, King of Israel 17, 21, 41 Safed 181 Beth Shean 185 St George's Cathedral (Jerusalem) 126 147 death 42 Sephardic Synagogues (Jerusalem) St George's Monastery 187. 190 59. 82 Ezion Ceber 235 St James's Cathedral (Jerusalem) Street-by-Street map 78 Megiddo 180 **106**. 107 Sepphoris see Tsipori Temple 68 St Ierome Writing (Caravaggio) 195 Sergei Alexandrovich, Grand Duke treasure 83 St Mark's Church (Jerusalem) 101 113 Solomon's Quarries (Jerusalem) St Mary of the Germans (Jerusalem) The Seven Pillars of Wisdom (Lawrence) 233 Souk el-Dabbagha (Jerusalem) St Michael's Church (Tel Aviv) Shalom Tower (Tel Aviv) 172 Street-by-Street map 91 Shared taxis (sheruts) 310 South Sinai Camel Festival (Sharm Street-by-Street map 175 St Peter in Gallicantu (Jerusalem) to Ben Gurion Airport 308, 309 el-Sheikh) 37 Sharm el-Sheikh 243 Souvenirs 286-7 St Peter's Church (Tiberias) 184 factivale 27 shops 285 Spafford, Anna and Horatio 127 St Stephen's Gate (Jerusalem) 67. hotels 265 roctaurante 281 Specialist holidays 292-5 Saladin 105 Shaw. George Bernard 33 Spielberg, Steven 117 Akko 178 Sheikh Musa (St Catherine's) 295 Sports 290, 291, 292-5 Belgoir Caetle 18/ Sharute con Sharad taxie Spring in Jerusalem 36-7 Crusades 48, 49 Shiloh 21 Stanhope, Lady Hester 32 Shlomi Dome of the Rock (Jerusalem) 73 Stardust (Jerusalem) 151 Stations of the Cross El-Aqsa Mosque (Jerusalem) 70 hotels 260 Shobak 215 Hebron 203 Via Dolorosa 30-31 Kerak 215 Shopping 282-7 Status Ouo (Church of the Holy Khanga Salahiyya (Jerusalem) 99 antiques 148-9, 283 Sepulchre) 94 Mosque of the Ascension 112 ceramics 149, 284, 285 Stella Maris Carmelite Monastery cosmetics 284-5 St Anne's Church (Jerusalem) 67 (Mount Carmel) 177 department stores and shopping St Etienne Monastery (Jerusalem) Stephanos (6th-century monk) 248 malls 283, 285 Stephen, St 126 Shobak 191 Hebron glassware 284 St Etienne Monastery (Jerusalem) Tomb of the Virgin (Jerusalem) how to bargain 283 St Stephen's Gate (Jerusalem) 67 how to pay 282 Jerusalem 148-9 Salah ed-Din Street (Jerusalem) 147 Storks' Tower (Jerusalem) 143 jewellery 149, 284, 285 Storrs, Ronald 83 Samaritans 18 Samson 21 opening hours 148, 282 Street food 268 Sarah 20, 203 religious articles 149, 284, 285 Strudel Internet Café (Jerusalem) Saul, King 41 souvenirs 285 307 Schick, Conrad 124, 125, 145 textiles and rugs 284, 285 Student information 301 Schindler, Oskar 138 VAT exemptions 282 Studium Museum (Jerusalem) 64 Schindler's Tomb (Jerusalem) What to Buy in Jerusalem and Sukkoth 38 the Holy Land 286-7 Suleyman the Magnificent, Sultan Schmidt's Girls College (Jerusalem) Shrine of the Book (Jerusalem) 146 136, 137 Citadel (Jerusalem) 102 Science Shulamit falls (Ein Gedi) 196 Dome of the Rock (Jerusalem) 72 National Museum of Science and Sidna Omar Mosque (Jerusalem) 80 Jaffa Gate (Jerusalem) 100 Technology (Haifa) 177 Street-by-Street map 78 Mount Zion 116 Scuba diving 243 Silsal Ceramics (Amman) 285 Muristan (Jerusalem) 99 Red Sea 244-5 Simon of Cyrene 31 sabil of Suleyman 105 Scythopolis 42 Simon the Tanner St Stephen's Gate (Jerusalem) 67 see also Beth Shean House of Simon the Tanner Zion Gate (Jerusalem) 106 Sea of Galilee 10, 29, 163, 182-3 (Jaffa) 175 Summer in Jerusalem 37 hotels 260 Sinai see Red Sea and Sinai Sunset Camp (Wadi Rum) 295 map 182-3 Sinai, Mount see Mount Sinai Sunshine 37 restaurants 276 Sinai Divers 295 Supreme Court (Jerusalem) 131 Sea Mosque (Jaffa) Siq (Petra) 221, 222-3 Suzanne Dellal Centre (Tel Aviv) Street-by-Street map 174 Sites of the New Testament 28-9 173, 291 "Second Temple" period 42 Six-Day War (1967) 54 Swimming 290, 291

Smith, David 136

Swissair 309

Security 302-3

Temperatures 38

Synagogues (general) 23 Temple (Jerusalem) 42, 43, 47 Citadel dress code 300-301 Ariel Centre for Jerusalem in the Tower of David Museum Synagogues (individual) First Temple Period (Jerusalem) (Jerusalem) 104-5 Ari Svnagogue 82 Tower Records (Tel Aviv) 285 Beth Alpha 185 Destruction of the Second Traine 312 13 Hadassah Hospital Synagogue Temple 44_5 Trajan, Emperor 210 Temple Mount (Jerusalem) 85 Trans-Jordan 52 Travel 308-15 Hurva Svnagogue (Jerusalem) 80 Jerusalem Archaeological Park 87 air 308-9 Italian Synagogue (Jerusalem) see also Haram esh-Sharif Temple of the Winged Lions (Petra) buses 310-11 Or ha-Khayim Synagogue 83 cars 314-15 Ten Commandments 237, 249 Ramban Synagogue (Jerusalem) Christian and Armenian Quarters 79 81 Terrorism 302 (Jerusalem) 80 Textiles, buying 284, 285, 287 Sephardic Synagogues Coast and Galilee 166 (Jerusalem) 59, 78, 82 Thamud people 232 Dead Sea and the Negev Desert Syndrome (Jerusalem) 151 Theatre 290, 291 Syrian Orthodox Church 101 Jerusalem 151 ferries 313 Theft 302-3 Jewish Quarter (Jerusalem) 77 Theme parks Jordan 208, 313 Taba 242 Jerusalem Time Elevator 122-3 Modern Jerusalem 119 hotels 265 Theodor Herzl (immigrant ship) 52 Mount of Olives and Mount Zion restaurants 281 Theodosia, St 246 (Jerusalem) 100 Taba Heights 242 Theodosius, Emperor 46 Muslim Ouarter (Jerusalem) 61 Taba Heights Golf Resort 295 Third Ear (Jerusalem) 151 public transport in the Holy Land Tabkha 29. 184 Thrifty 315 312-13 Talmud 46, 84 Thutmose III. Pharaoh 41, 180 Red Sea and Sinai 238, 313 Tamerlane 50 Tiberias 182 184 taxis 310 Tankiz Emir 66 Tiberias. Lake see Sea of Galilee trains 312-13 Tarabin fortress (Nuweiba) 242 Tiberias Marathon 39 walking in Jerusalem 310 Targ Centre (Ein Kerem) 291 Tiberius, Emperor 184 Traveller's cheques 304 Tashtamur, Emir Ticho, Dr Abraham 123 in shops 282 tomb of 66 Ticho, Anna 123 Treasury (Petra) 221, 223, 224 Triclinium (Petra) 231 Ticho House (Jerusalem) 123, 145, Tavec in hotels 252 Tsipori 181 in shops 282 Tickets Tumarkin, Yigal 170 Tavie for entertainments 288, 291 Tunshuq, Lady 65 Turkan Khatun to Ben Gurion Airport 308, 309 No. 99 Bus 311 Tiferet Yisrael Street (Jerusalem) 81 tomb of 66 in Jerusalem 310 Street-by-Street map 79 Turrell, James 136 in Jordan 313 in Palestinian territories 312 Time zones 301 Twain, Mark 33 shared taxis 310 Timna National Park 204 Tzadok (Jerusalem) 149 in Sinai 313 Tipping Tzubike 315 Tea 270 in restaurants 266 u Teddy Stadium (Malkha) 291 Titus, Emperor Tel Aviv 10. 168-75 Destruction of the Second UK Consulates 299 Bauhaus architecture 10, 171 Temple 44, 45 UK Embassy 299 driving in 315 Toilets, public 301 Ultra-Orthodox Jews 125 hotels 260-61 Tomb with Armour (Petra) 231 Umm Qais 210 Jaffa Nights (festival) 37 Tomb of Maimonides restaurants 280 map 13, 168-9 (Tiberias) 184 Underground Prisoners' Museum Old Jaffa: Street-by-Street map Tomb of the Patriarchs (Hebron) 1918-48 (Jerusalem) 124 174-5 20, 203 Underwater Archaeological Park restaurants 276-8 Tomb of the Roman Soldier (Petra) (Caesarea) 176 Tel Aviv Bus Station 313 UNESCO World Heritage Sites 231 Tel Aviv Central Train Station 313 Tomb of Sextius Florentinus (Petra) Megiddo 180 231 Tel Aviv Cinematheque 291 Tel Aviv's Bauhaus architecture Tel Aviv Museum of Art (Tel Aviv) Tomb of the Virgin (Jerusalem) 110, 171 **170**, 291 114 United Nations 53 Tel Beersheva 203 Tombs of the Prophets (Jerusalem) Urban II, Pope 48 Tel Jericho 190 111, 113 US Consulates 299 Telephones 306, 307 Torah 22, 125 US Embassy 299 Television 307 Tour d'Auvergne, Princesse de la 112 Ustinov, Baron 127 Temenos Gate (Petra) 228 Tourist information 300, 301

Tower of David (Jerusalem) see

Uthmaniyya Madrasa

(Jerusalem) 71

Water sports 202_3 Vaccinations 303 Valley of Jehoshaphat (Jerusalem) 115 Van Gogh, Vincent 170 VAT (value added tax) in hotele 252 in shops 282 Vaux. Roland de 137 Vegetarian food 267 Verame, Jean 249 Vered ha-Galil (Korazim) 295 Veronica, St 30, 31 Verrochio 205 David 104 Vespasian, Emperor 44, 45 Via Dolorosa (Jerusalem) 10, 30-31.64-5 Street-by-Street map 62 Via Dolorosa Rest House (Jerusalem) 149 Virgin Mary see Mary, Virgin Visas 298-9 Vogt. Emile 122 Wadi Araya 298 Wadi al Dair 2/19 Wadi Khudra 242 Wadi Mujib Nature Reserve 197 Wadi Oelt 190 Wadi Rum 11, 17, 207, 208, 232-4 Desert Patrol 302 Lawrence of Arabia 233 map 232-3 Wadi Rum Adventures (Wadi Rum) 205 Wadi Rum Mountain Guides 295 Wailing Wall (Jerusalem) see 243 Western Wall Walk Ways 315 Walking in Jerusalem 141-7, 310 A 60-minute walk around the old city walls 142-3 Jaffa Gate (Jerusalem) 100

A 90-minute walk around East

A 90-minute walk around West

A Walk on the Roofs 101

Warren, Lieutenant Charles 32-3.

Warren's Shaft (Jerusalem) 115

Water, drinking 270, 303

Jerusalem 146-7

Jerusalem 144-5

see also Hiking

87, 115

Waterfalls Fin Ovdat 202 Shulamit falls (Fin Gedi) 196 WCs 301 Weather 35-7 West Bank Amb Iemeli nare 5/ intifada 55 Western Jordan see Jordan Western Wall (Jerusalem) 10, 22-3. 44, 59, 77, 85, 86 Western Wall Tunnel (Jerusalem) 85 Wild Jordan Centre (Amman) 214. Wildlife Abu Galum Nature Reserve 242 Aquarium (Aqaba) 235 Biblical Zoo (Jerusalem) 138 birdwatching 35, 294, 295 Coral Reefs of the Red Sea 240-41 Coral World Underwater Observatory (Eilat) 205 Dolphin Reef (Eilat) 205 Filat 205 Ein Gedi National Park 196 International Birding & Research Centre (Filat) 205 International Birdwatching Centre (Filat) 205 Khai Bar Biblical Wildlife Reserve Landscape and Wildlife of the Holy Land 34-5 Naama Bay 243 Nabq National Park 243 Ramat Gan Safari Zoo (Tel Aviv) Ras Muhammad National Park Wadi Mujib Nature Reserve 197 Wilhelm II. Kaiser Church of the Dormition (Jerusalem) 116

Lutheran Church of the

Winter in Jerusalem 38-9

Street-by-Street map 175

Wohl Archaeological Museum

Wishing Bridge (Jaffa)

(Jerusalem) 81

Windsurfing 292

Wine 271

Redeemer (Jerusalem) 98

Street-by-Street map 79 Woman Combing Her Hair (Archinenko) 132 Women travellers, safety 302 World War I 52 World War II 53 World Zionist Organization 51 Writers 33 V Yad Eliahu Arena (Tel Aviv) 291 Vad Sarah Organization 301 Yad Vashem 10. 138 Yardenet Baptism Site 182 Yarkin River 168 Yarmuk River, Battle of (AD 638) 46 47 Vehiam hotels 261 Yehudiya Reserve 181 Yellow Submarine (Jerusalem) 151 Yemenite Ouarter (Tel Aviv) 172 Yemin Moshe (Jerusalem) 58 Street-by-Street map 120-21 YMCA (Jerusalem) 122, 151. 291 Street-by-Street map 120 Yom Kippur 38 Yom Kippur War (1973) 54-5 Youth hostels 254, 255 Zacchaeus 190 Zalatimo's (Jerusalem) Street-by-Street map 91 Zealots 200 Zechariah tomb of 113 Zedekiah's cave (Jerusalem) see Solomon's Quarries Zion, Mount (Jerusalem) 109, 116 see also Mount of Olives and Mount Zion Zion Gate (Jerusalem) 106, 143 7ionism 33 Herzl Museum 138 Iewish National Fund 51 Kibbutz Kinneret 182 King David Hotel (Jerusalem) 122 Tel Aviv's Bauhaus architecture 171 Zoos Biblical Zoo (Jerusalem) 138

Ramat Gan Safari Zoo (Tel Aviv)

291

Acknowledgments

Dorling Kindersley would like to thank the following people whose invaluable contributions and assistance have made the preparation of this book possible.

Senior Managing Editor

Louise Bostock Lang.

Managing Art Editor

Jane Ewart.

Editorial Director

Vivian Crump.

Publishing Manager

Scarlett O'Hara.

Revisions Coordinator/Editor

Rose Hudson.

Art Director

Gillian Allan.

Publisher

Douglas Amrine.

Main Consultants

Felicity Cobbing, Andrew Humphreys, Jonathan Tubb.

Translator

Richard Pierce.

Maps

Rob Clynes, James Macdonald (Colourmap Scanning Ltd).

Production

Imogen Boase, Marie Ingledew.

Additional Contributors and Consultants

Jonathan Elphick, Professor Jonathan Magonet, Peter Parr, Amir Reuveni, Wolfgang Tins.

Visualizer

Joy FitzSimmons.

Additional Illustrations

Richard Bonson.

Additional Photography

Steve Gorton, Noam Knoller, Ian O'Leary.

Design and Editorial Assistance

Gillian Andrews, Sam Borland, Esther Labi, Pollyanna Poulter, Lee Redmond, Marisa Renzullo.

Editor

Jude Ledger.

Factchecker

Noam Knoller.

Proof Reader

Stewart J Wild.

Indexer

Hilary Bird.

Special Assistance

Sheila Brull, Egyptian Tourist Authority, Giovanni Francesio and Mattia Goffetti at Fabio Ratti Editoria, Efrat Goller at Keter Publishing, Tony Howard and Di Taylor at N.O.M.A.D.S. (New Opportunities for Mountaineering and Desert Sports), Israel Ministry of Tourism, Jordan Tourism Board, Amalyah Keshet and Tal Sher at the Israel Museum, Deborah Lipson at the Tower of David Museum of the History of Jerusalem, Hila Reuveni, Shelly Shemer at the Israel Wine and Gourmet Magazine. Special thanks to Massimo Acanfora Torrefranca.

Additional Picture Research

Julia Harris-Voss.

Photographic and Artwork Reference

Dale Harris, Ben Johnson, Albatros, Jerusalem.

Photography Permissions

The publisher would like to thank all the churches, museums, hotels, restaurants, shops, galleries and sights too numerous to thank individually, for their co-operation and contribution to this publication.

Picture Credits

t = top; tl = top left; tlc = top left centre; tc = top centre; tr = top right;

cla = centre left above; ca = centre above; cra = centre right above;

cl = centre left; c = centre; cr = centre right;

clb = centre left below; cb = centre below; crb = centre right below;

bl = bottom left; b = bottom;

bc = bottom centre; bcl = bottom centre left; br = bottom right; (d) = detail.

Works of art have been reproduced with the permission of the following copyright holders: *Reclining Figure* (1969–70) Henry Moore, Gift of Maurice and Bella Wingrave, London. Through the British Friends of the Art Museums in Israel 170bc

The publisher would like to thank the following individuals, companies and picture libraries for permission to reproduce their photographs:

ALAMY IMAGES: Tibor Bognar 214cla: Charles Bowman 204tr: Paul Dovle 214br: Eddie Gerald 192; Nick Hanna 243tl; 295br; ImageState/David South 11tr: Israel images/Hanan Isachar 138tr: Shein Audio Visual 288cl; Jochen Tack 212bl; Danny Yanai 269c American Colony Hotel 266cl Ancient Art & Architecture Collection: 28cb. 29ca. 30cr. 41c. 41br. 42t. 44cl. 47ca: R Sheridan 24t, 41bl, 44tl, 46b, 50cb, 107cla, 107cl; G Tortoli 27cra; Andes Press: Carlos Reves-Manzo 23cr: AKG, London: 42crb. 46t, 50t, 54bl, 233br; Erich Lessing 20cl, 21ca, 22br, 29b, 30b, 45cb, 45b, 46cb, 92ca, 189c. 216t. 216ca. 216br: Jean Louis Mou 59t; FABRIZIO ARDITO 20b, 26t, 35cra, 78tl, 103b, 110tl, 179t, 217b, 222t, 224t, 232t, 233t, 233cb, 235t, 235c, 298t, 299t, 300tl, 300tcr, 300tr, 300c, 304c, 304b, 306c, 306c, 306br, 307c, 310tbr, 310c, 314cl, 314cb; ASAP, Jerusalem: 120ca; Eval Bartov 34tl, 34cl. 35t. 35ca. 33bl: Lev Borodulin 255tr: Bridgeman Art Library 24cl, 27cr, 51bl, 71c; C.Z.A. 52ca; Shai Ginott 34clb, 58bl; Avi Hirschfield 79c, 79cb; Hanan Isachar 132tr, 137cra, 312b; Itsik Marom 34bl, 35cl, 35clb, 35cb; Garo Nalbandian 3 (inset), 24bl, 24br, 107cr, 110ca, 110cb, 246b, 247b; Richard Nowitz 110tr; Nitsan Shorer 308bc; Vivian Silver 53t; Israel Talby 34cr.

Bridgeman Art Library: Christ Carrying the Cross Eustache Le Sueur (1651) 31b, 32b, Jerusalem from the Mount of the Olives Edward Lear (1859) 33t, The Finding of the Saviour in the Temple William Holman Hunt (1854–60) 33b, 40, 248b; Archeological Museum, Amman, Jordan 212c; Bibliothèque Municipale de Lyon 48clb; British Library 20cr, 21t; Galleria Borghese St Jerome Writing Caravaggio (1604) 195b; Giraudon 26cl; Musée Condé, Chantilly 28b; British Library: 22t.

Camera Press: Fred Adler 309t; Corbis: Aaron Horowitz 268cl; Hanan Isachar 296br; Reuters/Ali Jarekji 213tc; Peter Turnley 55br.

JO DORAN: 90c.

EGGED: 312cr; El Al Israel Airlines: 308tc; E.T.archive: 49t, 49br; Mary Evans Picture Library: 9 (inset), 32t, 32c, 33c, 48bl, 48br, 57 (inset), 87tc, 251c. ffotograff: Patricia Aithie 17t, 50b, 60, 67t, 98b, 99t, 104ca, 115b, 122t, 122c, 125br, 129t, 138c, 138b, 143c, 197c, 253c, 284t, 287cra, 288b, 306bl, 310tl, 314t; Charles Aithie 22–23c, 31clb, 59tr, 114b, 121ca; GINO FRONGIA 16, 24–25c, 34cla, 68c, 70tr, 102tr, 104tr, 105ca, 174tl, 187b, 190b, 254c, 300b, 302tl.

Cristina Gambaro: 5ca, 62ca, 62cb, 65t, 67c, 93b, 99b, 109t, 179c, 182b, 197t, 202t, 302tr, 304l; EDDIE GERALD: 11br, 30cl, 62b, 68tl, 78cla, 78c, 79ca, 83t, 106b, 107t, 107bl, 111cb, 120cb, 124t, 125bl, 164, 174tr, 174ca, 174bl, 182tl, 183t, 183c, 195cra, 207, 228b, 238b, 242c, 246cb, 247ca, 285c, 289t, 289c, 289b, 290b, 303t, 303c, 303b, 306t, 310tr, 312c, all 314cra, all 314crb, 314crb, 314b. Getty Images: AFP/Andre Brutmann 55crb.

Sonia Halliday:Laura Lushington 137bl; Robert Harding Picture Library: 25cr; ASAP/Nalbandian 58t, 100br; Gascoigne 28c; Hemispheres Images: Franck Guiziou 269tl; Holmes Photography: 249, Jean Holmes 49crb, Reed Holmes 232b, Tony Howard; 232ca.

Images Colour Library: 244-245; INTERCONTINENTAL HOTEL, AQUABA: 267cl; HANAN ISACHAR: 1c, 4b, 5t, 5clb, 11clb, 19b, 25t, 25cra, 25crb, 31t, 35crb, 36t, 36c, 36b, 37ca, 37br, 38cra, 38b, 39c, 39b, 61t, 88, 91t, 92cb, 93t, 93cra, 94ca, 94cb, 100bc, 110b, 162ca, 166c, 167b, 175ca, 175cb, 175b, 176t, 176b, 178t, 182cb, 189t, 194ca, 194cb, 197clb, 200t, 205bl, 207, 216cl, 218-219, 221b, 226c, 249t, 282b, 284b, 311tl, 315b; www.israelimages.com: Raffi Rondel 290tl; Israel Talby 267br, 267tr, 308cl; Israel Museum: 44cbl, Destruction and Sack of the Temple of Ierusalem Nicolas Poussin (1625–6) 45t, 45cr, 49cra, 53b, Apple Core Claes Oldenburg (1929), 132tl, 132cla, 132cra, Red-Blue Chair GT Rietveld (1918) © DACS, London 2006, 133t, The Rabbi Marc Chagall (1912-13) ©ADAGP, Paris and DACS, London 2006, 133ca, 134tl, Jeanne Hebuterne seated Modigliani (1918) 134tr, 134b, 135t, 135c, 135b, 136c, 137t, 137cl, 137c, 137cr, 201c; Woman Combing Her Hair Alexander Archipenko (1914) © ARS, NY and DACS, London 2006, 132bl, 136b; David Harris 133cb, 133bl, 134c, 137br; Ann Levin 136t.

Paul Jackson: 174b, 175t, 225bl, 227br; Jordan Tourist Board: 197crb, 234bl. 234cla, 234tr, 294bl, 294cla, 296tl.

Magnum Photos:54t.

NHPA: Henry Ausloos 35br; Richard Nowitz: 2–3, 18t, 74–75, 92b, 93c, 95c, 162b, 163t, 163cb, 165b, 178c, 178b, 186, 188ca, 189b, 193tl, 196b, 197b, 200br, 201bl, 203br, 206, 217t, 223b, 225br, 230b, 236, 239t, 242t, 247t, 247bl, 249b, 250–251, 252t, 285t, 287ca, 299b, 307b; Air Photos, Israel 186.

Cristine Osborne Pictures: 163b, 229c, 248t, 248c.

PA PHOTOS: Ariel Schalit 290c; PLANET EARTH PICTURES: Kurt Amsler 239b; POPPERFOTO: 51br, 52c, 52bl, 52br, 53c, 54br.

Zev Radovan: 4–5t, 20tr, 21cb, 22cl, 22bl, 23t, 23tr, 28t, 29cb, 42bl, 42br, 43cb, 43b, 51t, 67b, 71b, 76, 77t, 130c; Fabio Ratti: 72c, 103ca, 117b, 212t, 212b, 213t, 213b, 301b; Retrograph Archive: 54c; Reuters: Ronen Zvulun 55tl; Rex Features: 19c.

Peter Sanders Photography: 26bl, 26br, 27t, 70tl, 70c; Science Photo Library: CNES, 1990 Distribution
Spot Image 12ca; THE Original
Shakespeare Company 37bl; Eitan Simanor: 39cra, 44b, 56–57, 182tr, 254b, 290t; Jon
Spauli: 163ca, 208t, 208b, 209t, 209b, 296–297, 313c.

Visions of the Land: American Colony Hotel 51cb; Tony Malmqvist 237b, 240t, 240c, 240cb, 240bl, 240bc, 240br, 241tl, 241tr, 241cra, 241cb, 241bl, 241br, 243c, 243b, 292t; Beni Mor 29t, 63t, 64b, 90tl, 90tr, 91b, 101c, 114c, 115t, 116t, 116b, 177b, 180t, 180b, 181t, 181b, 184t, 184b, 190t, 191t, 191b, 192t, 203b, 222cl, 233ca; Garo Nalbandian 26–27c, 35cla, 59crb, 63cb, 68b, 69cr, 69b, 72b, 73cr, 100t, 100clb, 106t, 106c, 107cb, 107br, 112tl, 112tr, 113t, 113b, 124b, 125t, 185t, 193t, 198–199, 211b, 223tl, 223tr, 223c, 224c, 224b, 226t, 226b, 227tr, 227tl, 227cla,

228t, 229cb, 229b, 230t, 230c, 231t, 231cl, 231cr, 231b, 235b, 205t, 246t, 246cla, 246b, 255t, 266t, 266c; Basilio Rodella 43ca, 62t, 63ca, 64t, 64c, 66t, 66c, 66b, 69t, 72tr, 73tr, 73b, 78b, 79b, 82t, 82c, 82b, 84t, 84c, 84b, 85t, 85c, 85b, 90ca, 92t. 104tl. 114t. 117t. 121cb. 122b. 123b. 126t, 126bl, 126br, 127c, 127b, 130t, 130b, 131c, 131b, 138t, 177c, 184cr, 185b, 190c, 192b, 196t, 200c, 200bl, 201t, 201ca, 202b, 203t, 210t, 210b, 253t, 288t, 293t: SPNI Collection/Yossi Eshbol 203c. 243t: Studium Biblicum Franciscanum Archive 216–217c, 217cr: Ilan Sztulman 5crb. 252c. 268tr. 268tl. 268tc. 268cla. 268ca, 268cra, 268cl, 268cr, 268clb, 268bl, 268bc, 268br, 269t, 269tl, 269tr, 269cla, 269cra, 269c, 269cb, 269bl, 269bra, 269br, 270tl, 270cl, 270cr, 270cr, 270b, 271bl, 271clb, 271bc, 271cbc, 271brc, 271br, 283t, all 286cla, 286crc, 286clb, 286cb, 286bcl, 286bc, 287tl, 287tc, 287tr, 287trr, 287cla, 287c, all 287crb, 298b, 312t.

Werner Forman Archive: British Museum 21b; PETER WILSON: 17b, 34tr, 34br, 160–161, 167t, 183b, 188b, 211t, 222–223, 227b, 228cb, 229t, 232cb, 233bl, 238t, 302b, 315t.

Front Endpaper: All commissioned photography except ffotograff: Patricia Aithie tr; Eddie Gerald tcl; Hanan Isachar c; Richard Nowitz tl, bcl, bl; ZEV Radovan brc.

COVER:

FRONT COVER: CORBIS: JAI/Jon Arnold; main image; DK IMAGES: Eddie Gerald clb.

Back Cover: Kurt Amsler: cla; DK IMAGES: Alistair Cuncan clb, tl; Richard T Nowitz: bl.

SPINE: CORBIS: JAI/Jon Arnold t; DK IMAGES: Magnus Rew b.

SPECIAL EDITIONS OF DK TRAVEL GUIDES

DK Travel Guides can be purchased in bulk quantities at discounted prices for use in promotions or as premiums. We are also able to offer special editions and personalized jackets, corporate imprints, and excerpts from all of our books, tailored specifically to meet your own needs.

To find out more, please contact:
(in the United States) SpecialSales@dk.com
(in the UK) Sarah.Burgess@dk.com
(in Canada) DK Special Sales at
general@tourmaline.ca
(in Australia)
business.development@pearson.com.au

Hebrew Phrase Rook

Hebrew has an alphabet of 22 letters. As in Arabic, the vowels do not appear in the written language and there are several systems of transliteration. In this phrasebook we have given a simple phonetic transcription only. Bold type indicates the syllable on which the stress falls. An apostrophe between two letters means that there is a break in the pronunciation. The letters "kh" represent the sound "ch" as in Scottish "loch", and "g" is hard as in "gate". Where necessary, the masculine form is given first. followed by the feminine.

In Emergency

Hat**zi**lu! Help! Stop! Call a doctor! Atzor Azminu rofel Call an ambulance! Azminu ambulans! Call the police! Tzaltzelu lamishtara! Call the fire brigade! Tzaltzelu lemekha**bei** esh! Efo hatelefon hatziburi Where is the nearest telephone? hakhi karovi Where is the nearest Efo bet hakholim hakhi hospital? karov?

Communication Essentials

Yes No Please Revalacha Thank you Toda Many thanks Toda raha Evcuse me Slikha Hello Shalom Good day Boker tov Good evening Frey tox Good night Laila tov Greetings (on the Sabbath) Shabat Shalom Have a good week (after the Sabbath) Sha**vu**'a tov hoker morning akhar hatzohoryim

afternoon evening night Ivla today havom makhar tomorrow here no there cham maž which? eizeh? matai when? who? mi

Useful Phrases

How are you? Very well, thank you Pleased to meet you Goodbye (I'm) fine! Where is/Where are?

What is the way to Do vou speak English?

I don't understand Could you speak more slowly, please?

Useful Words

gadol large small kotan hot kham cold kar had lo tov enough masnik well he**se**der pa**tu**akh open closed sagur smol right vamin straight yashar karov near rakhok far up lemala

Ma shlomkha/shlomekh? Beseder, toda Na'immeod Lehitra**ot** Beseder gamur Efo...?

How many kilometres is it to...? Kama kilometrim mipo le...? Ekh megi'im le...? Ata/at medaber/medaberet

anglit? Ani lo mevin/mevina Tukhal/tukhli ledaber yoter le'at. bevakasha?

dome late entrance avit toilet free, unoccupied

lomato multdam menkhar knisa vetzia charutim namui

Making a Telephone Call

long-distance call I'd like to make a reversed-charge call I'll call back later Can I leave a message? Hold on

Could you speak up a little, please? international call

Shopping

cheques

How much does it cost? I would like... Do you have...? I'm just looking. Do you take credit cards?

Do you take traveller's

What time do you open? What time do you close? this one that one evnencive inexpensive/cheap size shoe size white black red vellow green

Types of Shop

blue

antiques shop bakery bank barber's bookshop/newsagent butcher's cake shop chemist's clothes shop greengrocer's grocer's hairdresser's ieweller's , market post office shoe shop supermarket travel agency

Siahtseeina

bus station bus stop church closed library mosque park synagogue taxi tourist information office town hall train station

Staving in a Hotel

I have a reservation Do you have a free room?

room with two beds room with a bath or a shower single room

Ha**i**ti rot**ze**/rotza lehitka**sher** lekhutz lair Haiti rotze/rotza lehitka**sher** go**vai**na Etkasher meukhar yoter Efebar lebachir boda'a Hamtin/hamtini (Tamtin/tamtini) Tu**khal**/tukh**li** leda**her** be**kol** ram vo**ter**? sikha ironit

Kama zeh oleh? Haiti rotzeh/rotza... Yesh lakhem...? Ani rak mistakel/mistakelet. Atem mekahlim kartisei

sikha henleumit

achrai2 Atem mekablim traveller's cheques? Ma**ta**i pot**khim**? Matai sourimi zeh hahu Vakar lo vakar/zol mida mida (midat na'alyim) lavan shakhor adom

tzahov

yarok

kakhol

khanut atikot ma'afia bank maspera kha**nut** sfa**rim**/ve'ito**nim** ma'adani**a** bet mer**ka**khat kha**nut** b'ga**dim** yarkan ma**ko**let maspera kha**nut** takhshi**tim** chul snif ha**do**ar khanut na'alvim supermarket sokhnut nesivot

takha**nat o**tobus knesia sagur sifria misgad bet hak**nes**set monit merkaz hameida letayar het ha'iria takha**nat** ra**ke**vet

takhana merkazit

Yesh li azma**na** Yesh la**khem** kheder panui? kheder zugi kheder im shtei mitot kheder im sherutim ve ambatia o miklakhat kheder yakhid

key lift

Can someone help me with my luggage?

Eating Out Have you got a table free?

I would like to book a table

The bill please I am vegetarian

menu fixed-price menu wine list glass bottle knife spoon fork breakfast lunch dinner starter main courses

Food and Drink

portion

well done

almonds

rara

annles apricot aubergine/eggplant beans beef beer bread broad beans broccoli butter cabbage cake carro cauliflower cheese cherries chicken chickpeas chips/fries chocolate coffee cold cuts coriander

courgettes/zucchini crabs cucumbers dessert draught beer dry eggs figs fish French beans fried fruit garlic grapes grey mullet grilled grouper hard-boiled eggs herbal tea hot (spicy) ice icecream

kehah

lemon

liver

meat

mill

nuts

lamb, mutton

mineral water

olive oil omelette onion orange juice (freshly squeezed) mafteakh ma'alit Mishehu yakhol la'azor li im

hamisva**dot**?

Yesh lakhem shulkhan panui? Haiti rotze/rotza lehazmin shulkhan Kheshbon, bevakasha Ani tzimkhoni/ tzimkhonit

tzmiknont tafrit tafrit iskit tafrit iskit tafrit haveinot kos bakbuk saikin kaf masleg arukhat boker arukhat tzohoryim arukhat terev mana rishona mana ikarit mana mevushal me'at

shkedim tapuakhei etz mish mish khatzilim shu'it bakar bira lekhem

hrokoli

merushal hetov

khem'a benz 110**ha** gezer kmyit gyina dudvanim off khumus chips shokolat kafe pa**stra**ma kuzhera kishu**im** sartanim melafefonim kinuakh bira mihakhavit vavesh betza te'enim dag shu'it yerokha

metugan peirot shum anavim buri al haesh lokus betza kasha tei tzmakhim kharif kerakh glida shipud

keves

limon

kaved basar khalav myim mineralim egozim shemen zyit khavita

batzal mitz tapuzim (tiv'i sakhut) oranges peaches

pepper (condiment) peppers (capsicums) pickles plums

potatoes prawns/shrimps red snapper red wine rice roast salad salmon salt

sandwich/filled roll sauce seafood smoked soup spinach

spinach beet

(Swiss chard) squid steak strawberries stuffed vegetables

stuffed veget sugar tea tomatoes trout turkey vegetables vinegar water white wine

Numbers

Time
one minute
one hour
half an hour
Sunday
Monday
Tuesday
Wednesday
Thursday
Friday
Saturday
week
month

year

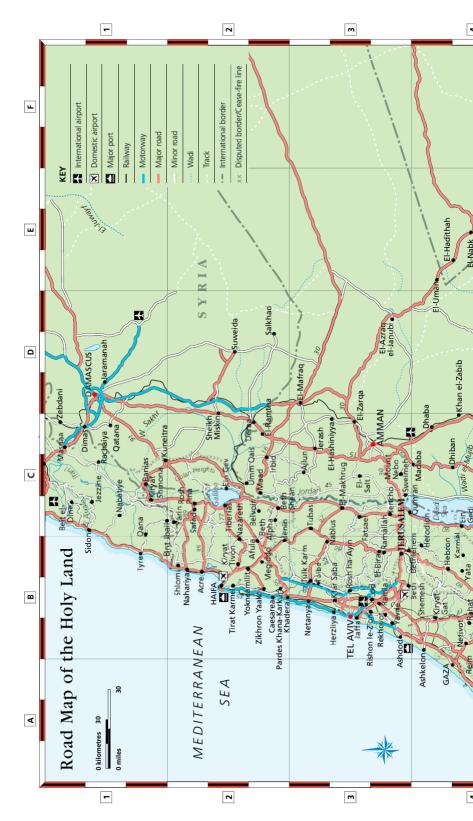
tanuzim afarse**kim** pilnel pilpelim pilpelim khamut**zim** shezifim tapu**khei** ada**ma** shrimps denis yain adom Orez botomin salat yerakot salmon melakh lakhmani**a** rotes pei**rot** vam me'ushan marak **te**red alei selek

kalamari steik tut sade (tutim) memulaim sukar tei agvaniot forel hodu yerakot khometz yain myim yain lavan

efes

akhad chtaim shalosh arba khamesh shesh sheva shmone teisha eser ahadesreh shtemesreh chlochocrob arhaesro kha**me**shes**reh** chechecroh shvaesreh chmona'ecrah tshaesreh esrim veakhad shloshim arba'im khamishim chichim chiv'im shmonim tich'im mea ma**ty**im shlosh meot elef alpyim shlo**sha e**lef ar**ba e**lef asa**ra e**lef

daka sha'a khetzi sha'a yom rishon yom sheni yom shlishi yom khamishi yom shishi shabat shavu'a khodesh shana







EYEWITNESS TRAVEL

"Eyewitness Travel Guides are marvels of writing, color photography, and illustration" New York Times Syndicate

PACKED WITH PHOTOGRAPHS, ILLUSTRATIONS, AND MAPS

THE FLAVORS OF JERUSALEM AND THE HOLY LAND

CUTAWAYS AND FLOOR PLANS OF ALL THE MAJOR SIGHTS

HUGE SELECTION OF HOTELS AND RESTAURANTS

MUSEUMS, SIGHTS, MARKETS, AND BEACHES LISTED AREA BY AREA

THREE JERUSALEM WALKS WITH ROUTE MAPS

INCLUDES WESTERN JORDAN AND THE RED SEA AND SINAI AREAS



"Lavishly illustrated... gorgeous, entertaining, and enlightening" Chicago Tribune

"Like a Michelangelo fresco: deliriously rich in detail" People Magazine

"The best"
The Philadelphia Inquirer





THE GUIDES THAT SHOW YOU WHAT OTHERS ONLY TELL YOU

PRINTED IN CHINA